To: The Town Board of the Town of Lima

We, the undersigned, pursuant to the latest completed assessment roll of the Town of Lima, are owners of taxable real property located in the proposed Lima Water District No. 5 owning in the aggregate at least onehalf (1/2) of the assessed valuation of all of the taxable real property of the proposed Town of Lima and also constituting the signatures of resident owners who own taxable real property aggregating at least one-half (1/2) of the assessed valuation of all of the taxable real property of the proposed Lima Water District No. 5 owned by residents.

The boundary of the proposed Lima Water District No. 5 is set forth in the Map, Plan and Report annexed hereto and made a part hereof as Exhibit A, which we, the undersigned, have read, understand and agree to the maximum amount to be expended for the Lima Water District No. 5 is \$31,140,000 with an estimated average cost for each taxable property of \$978 per year, as set forth in Exhibit A.

### STATEMENT OF WITNESS

I, <u>14.5</u> false statement shall subject me to the same penalties as if I had been duly sworn.

\*Apportioned assessed values were used for parcels with only a portion locted within Lima Water District No. 5

Tax ID	Owner Name	Street or PO Box	Municipality	Zip Code	Assessed Value	Signature	Date
471-19.111	Bailey, James D	7427 Chase Rd	Lima, NY	14485	\$201,100		
471-19.21	Bailey, John H	7447 Chase Rd	Lima, NY	14485	\$90,700		
273-42.31	Bailey, Kelly	1227 Dalton Rd	Honeoye Falls, NY	14472	\$98,350		
471-38.3	Baker, Lindsay	2494 Plank Rd	Lima, NY	14485	\$176,900		
381-1.2	Banker, Jericho B	1741 Bragg St	Lima, NY	14485	\$131,250		
381-1.2	Banker, Joseph	1741 Bragg St	Lima, NY	14485	\$131,250		
371-24.2	Barber, Paula	2090 Doran Rd	Lima, NY	14485	\$93,900		
481-24.2	Barber, Paula	2090 Doran Rd	Lima, NY	14485	\$5,000		
371-24.2	Barber, William R	2090 Doran Rd	Lima, NY	14485	\$93,900		
481-24.2	Barber, William R	2090 Doran Rd	Lima, NY	14485	\$5,000		
561-24	Barker, Gary	6540 Woodruff Rd	Lima, NY	14485	\$159,300		
561-40	Barnard, Michael	6321 South Lima Rd	South Lima, NY	14558	\$6,000	MRe d	
5.20-1-15.11	Barnard, Michael W Jr	6321 South Lima Rd	South Lima, NY	14558	\$146,900	The I	

: The Town Board of the Town of Lima

We. the undersigned, pursuant to the latest completed assessment roll of the Town of Lima, are owners of taxable real property located in the proposed Lima Water District No. 5 owning in the aggregate at least one-If (1/2) of the assessed valuation of all of the taxable real property of the proposed Town of Lima and also constituting the signatures of resident owners, who own taxable real property aggregating at least one-half (1/2) of the assessed valuation of all of the taxable real property of the proposed Lima Water District No. 5 owned by residents.

The boundary of the proposed Lima Water District No. 5 is set forth in the Map, Plan and Report annexed hereto and made a part hereof as Exhibit A, which we, the undersigned, have read, understand and agree to the maximum amount to be expended for the Lima Water District No. 5 is \$31,140,000 with an estimated average cost for each taxable property of \$978 per year, as set forth in Exhibit A.

### STATEMENT OF WITNESS

I, <u>AND</u> LAT, state as follows: I am over the age of 18 years and I now reside at <u>C5</u> <u>ACCO</u> in the Town of Lima, County of Livingston and State of New York within the boundaries of the proposed Lima Water District No. 5 as set forth in the annexed Exhibit A. Each of the owners of taxable real property located within the boundaries of the proposed Lima Water District No. 5 as set forth in the annexed Exhibit A. Each of the owners of taxable real property located within the boundaries of the proposed Lima Water District No. 5, whose names are subscribed to this Petition sheet, containing <u>3</u> signatures, subscribed his/her name in my presence. I understand that this statement will be accepted for all purposes as the equivalent of an affidavit and if it contains a materially false statement shall subject me to the same penalties as if I had been duly sworn. Signature: <u>10/14/23</u> \*Apportioned assessed values were used for parcels with only a portion locted within Lima Water District No. 5

Tax ID	Owner Name	Street or PO Box	Municipality	Zip Code	Assessed Value	Signature	Date
.20-1-15.21	Barnard, Michael W Jr	6321 South Lima Rd	South Lima, NY	14558	\$169,000 -	Manad	
272-14.1	Bartold, Carol	1388 York St	Lima, NY	14485	\$128,250		
272-30.2	Bartold, Carol	1388 York St	Lima, NY	14485	\$1,500		
272-14.1	Bartold, Donald R	1388 York St	Lima, NY	14485	\$128,250		
272-30.2	Bartold, Donald R	1388 York St	Lima, NY	14485	\$1,500		
262-17	Bayer, Christopher A	6923 Egan Rd	Honeoye Falls, NY	14472	\$280,800		
181-2.11	Bean, Bernetta	2266 Doran Rd	Lima, NY	14485	\$174,000	Previously Signed	
81-11.41	Bean, Brian A	2780 Doran Rd	Lima, NY	14485	\$106,450		
81-2.11	Bean, John	2266 Doran Rd	Lima, NY	14485	\$174,000	Previously Signed	
81-11.41	Bean, Stephanie	2780 Doran Rd	Lima, NY	14485	\$106,450		
73-33.1	Beaumont, LaVerne L	7175 Gale Rd	Lima, NY	14485	\$143,000		
61-63.2	Beck, Barbara	2623 Garden St	Avon, NY	14414	\$10,000	Bankra Bek	15-001
561-68	Beck, Barbara	2623 Garden St	Avon, NY	14414	\$82,650	Berbara Beck	15-Det

: The Town Board of the Town of Lima

We, the undersigned, pursuant to the latest completed assessment roll of the Town of Lima, are owners of taxable real property located in the proposed Lima Water District No. 5 owning in the aggregate at least one-If (1/2) of the assessed valuation of all of the taxable real property of the proposed Town of Lima and also constituting the signatures of resident owners who own taxable real property aggregating at least one-half (1/2) of the assessed valuation of all of the taxable real property of the proposed Lima Water District No. 5 owned by residents.

The boundary of the proposed Lima Water District No. 5 is set forth in the Map, Plan and Report annexed hereto and made a part hereof as Exhibit A, which we, the undersigned, have read. understand and agree to the maximum amount to be expended for the Lima Water District No. 5 is \$31,140,000 with an estimated average cost for each taxable property of \$978 per year, as set forth in Exhibit A.

### STATEMENT OF WITNESS

I, <u>Hardy</u> Life, state as follows: I am over the age of 18 years and I now reside at <u>1467</u> <u>Internet</u> in the Town of Lima, County of Livingston and State of New York within the boundaries of the oposed Lima Water District No. 5 as set forth in the annexed Exhibit A. Each of the owners of taxable real property located within the boundaries of the proposed Lima Water District No. 5 as set forth in the annexed Exhibit A. Each of the owners of taxable real property located within the boundaries of the proposed Lima Water District No. 5, whose names are subscribed to this Petition sheet, containing <u>2</u> signatures, subscribed his/her name in my presence. I understand that this statement will be accepted for all purposes as the equivalent of an affidavit and if it contains a materially

false statement shall subject ne to the same penalties as if I had been duly swom. Signature: \_\_\_\_\_\_\_Date: \_\_\_\_\_Date: \_\_\_\_\_\_DICI 2.3 \*Apportioned assessed values were used for parcels with only a portion locted within Lima Water District No. 5

Tax ID	Owner Name	Street or PO Box	Municipality	Zip Code	Assessed Value	Signature	Date
561-63.2	Beck, Harold Jr	2623 Garden St	Avon, NY	14414	\$10,000	Marsh Buch a-	1soct
561-68	Beck, Harold Jr	2623 Garden St	Avon, NY	14414	\$82,650	Horald Buch Q-	15 Oct
571-30	Begin Again Horse Rescue, Inc	5698 East Lake Rd	Honeoye, NY	14471	\$113,000		
61-14.3	Beikirch, Ryan	6653 Woodruff Rd	Lima, NY	14485	\$367,200		
571-16.1	Beiter, John R	1877 Heath Markham Rd	Lima, NY	14485	\$104,400		
571-16.1	Beiter, Karen	1877 Heath Markham Rd	Lima, NY	14485	\$104,400		
862-56.3	Beiter, Karen J	1877 Heath Markham Rd	Lima, NY	14485	\$271,600		
81-28.11	Belokur, Joshua S	2513 Clay St	Lima, NY	14485	\$103,150		
31-28.11	Belokur, Rachelle	2513 Clay St	Lima, NY	14485	\$103,150		
362-68	Benjamin, Tricia M	6679 West Main Rd	Lima, NY	14485	\$313,200		
71-36.12	Bennett, Jonaton	6851 Woodruff Rd	Lima, NY	14485	\$134,600		
561-25	Benson, Blake E	6577 Woodruff Rd	Lima, NY	14485	\$701,600		
362-46	Benson, Jean	6608 East Avon-Lima Rd	Avon, NY	14414	\$383,250		

: The Town Board of the Town of Lima

We, the undersigned, pursuant to the latest completed assessment roll of the Town of Lima, are owners of taxable real property located in the proposed Lima Water District No. 5 owning in the aggregate at least oneif (1/2) of the assessed valuation of all of the taxable real property of the proposed Town of Lima and also constituting the signatures of resident owners who own taxable real property aggregating at least one-half (1/2) of the assessed valuation of all of the taxable real property of the proposed Lima Water District No. 5 owned by residents.

The boundary of the proposed Lima Water District No. 5 is set forth in the Map, Plan and Report annexed hereto and made a part hereof as Exhibit A, which we, the undersigned, have read, understand and agree to the maximum amount to be expended for the Lima Water District No. 5 is \$31,140,000 with an estimated average cost for each taxable property of \$978 per year, as set forth in Exhibit A.

### STATEMENT OF WITNESS

I, <u>Marky</u> is the state as follows: I am over the age of 18 years and I now reside at <u>KCS</u> <u>Marky</u> in the Town of Lima, County of Livingston and State of New York within the boundaries of the roposed Lima Water District No. 5 as set forth in the annexed Exhibit A. Each of the owners of taxable real property located within the boundaries of the proposed Lima Water District No. 5, whose names are subscribed to this Petition sheet, containing <u>S</u> signatures, subscribed his/her name in my presence. I understand that this statement will be accepted for all purposes as the equivalent of an affidavit and if it contains a materially false statement shall-subject to the same penalties as if I had been duly sworn.

Tax ID	Owner Name	Street or PO Box	Municipality	Zip Code	Assessed Value	Signature	Date
362-46	Benson, Kenneth W	6608 East Avon-Lima Rd	Avon, NY	14414	\$383,250		
581-1.2	Berchen, Tobi	2711 Clay St	Lima, NY	144850	\$388,900		
461-37	Berthin, David	6478 Cleary Rd	Avon, NY	14414	\$138,650		
461-37	Berthin, Tracy	6478 Cleary Rd	Avon, NY	14414	\$138,650		
281-11	Best, Douglas B	1411 Bragg St	Lima, NY	14485	\$323,100		
281-11	Best, Irene	1411 Bragg St	Lima, NY	14485	\$323,100		
52-21.123	Bingeman, Alan L	9 Somerset Ln Apt 502	Edgewater, NJ	7020	\$1,000		
52-21.123	Bingeman, Maria	9 Somerset Ln Apt 502	Edgewater, NJ	7020	\$1,000		
51-14.112	Blazey, Edward B	2315 Michigan Rd	Lima, NY	14485	\$134,450		
51-14.112	Blazey, Mary	2315 Michigan Rd	Lima, NY	14485	\$134,450		
71-9.21	Blighton, David	7783 East Main Rd Apt A	Lima, NY	14485	\$96,550		
262-9	Bliss, Joanne	1340 Dalton Rd	Lima, NY	14485	\$116,800	Jonnes Blins	7/9/20
262-9	Bliss, Larry R	1340 Dalton Rd	Lima, NY	14485	\$116,800	Janne Bliss Darry Bliss	7/9/2

The Town Board of the Town of Lima

We, the undersigned, pursuant to the latest completed assessment roll of the Town of Lima, are owners of taxable real property located in the proposed Lima Water District No. 5 owning in the aggregate at least onef (1/2) of the assessed valuation of all of the taxable real property of the proposed Town of Lima and also constituting the signatures of resident owners who own taxable real property aggregating at least one-half (1/2) of the assessed valuation of all of the taxable real property of the proposed Lima Water District No. 5 owned by residents.

The boundary of the proposed Lima Water District No. 5 is set forth in the Map, Plan and Report annexed hereto and made a part hereof as Exhibit A, which we, the undersigned, have read, understand and agree to the maximum amount to be expended for the Lima Water District No. 5 is \$31,140,000 with an estimated average cost for each taxable property of \$978 per year, as set forth in Exhibit A.

### STATEMENT OF WITNESS

I, <u>IAAA</u>, state as follows: I am over the age of 18 years and I now reside at <u>IACS Deltas RC</u> in the Town of Lima, County of Livingston and State of New York within the boundaries of the proposed Lima Water District No. 5 as set forth in the annexed Exhibit A. Each of the owners of taxable real property located within the boundaries of the proposed Lima Water District No. 5 as set forth in the annexed Exhibit A. Each of the owners of taxable real property located within the boundaries of the proposed Lima Water District No. 5 as set forth in the annexed Exhibit A. Each of the owners of taxable real property located within the boundaries of the proposed Lima Water District No. 5, whose names are subscribed of this Petition sheet, containing I signatures, subscribed his/her name in my presence. I understand that this statement will be accepted for all purposes as the equivalent of an affidavit and if it contains a materially false statement shall subject me to the same penalties as if I had been duly sworn. Signature: <u>IAA</u> <u>Date</u> <u>Date</u>: <u>IAA</u> <u>A</u> \*Apportioned assessed values were used for parcels with only a portion locted within Lima Water District No. 5

Tax ID	Owner Name	Street or PO Box	Municipality	Zip Code	Assessed Value	Signature	Date
72-10.12	Blodgett, Ronald D	1556 Bragg St	Lima, NY	14485	\$151,200		
31-14.114	Blodgett, Ronald D	1556 Bragg St	Lima, NY	14485	\$5,000		
;71-19.1	Boerner, Linda J	2985 Plank Rd	- Lima, NY	14485	\$166,100		
;61-26.1	Bondi, Allison	2798 Poplar Hill Rd	Lima, NY	14485	\$274,850		
;61-26.1	Bondi, Andrew	2798 Poplar Hill Rd	Lima, NY	14485	\$274,850		
561-67	Bongiorno, Catherine	6433 South Lima Rd	Livonia, NY	14487	\$79,950		
561-67	Bongiorno, Joseph F	6433 South Lima Rd	Livonia, NY	14487	\$79,950		
55.20-1-9	Bracchi, Bethany A	6293 South Lima Rd	Livonia, NY	14487	\$75,450	in A. M.h.	5/20/23
461-49	Brandow, Jeffrey G	2397 Livonia Center Rd	Lima, NY	14485	\$143,100		
561-15	Braun, Penny	2950 Livonia Center Rd	Lima, NY	14485	\$190,500		
71-29.2	Brenner, Barbara J	1999 Clay St	Lima, NY	14485	\$103,850		
271-67	Brewer, Kerry L	1181 York St	Honeoye Falls, NY	14472	\$195,000		
571-5	Briggs Cemetery Or	2719 Plank Rd	Lima, NY	14485	\$23,400		

The Town Board of the Town of Lima

We, the undersigned, pursuant to the latest completed assessment roll of the Town of Lima, are owners of taxable real property located in the proposed Lima Water District No. 5 owning in the aggregate at least onef (1/2) of the assessed valuation of all of the taxable real property of the proposed Town of Lima and also constituting the signatures of resident owners who own taxable real property aggregating at least one-half (1/2) of the assessed valuation of all of the taxable real property of the proposed Lima Water District No. 5 owned by residents.

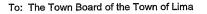
The boundary of the proposed Lima Water District No. 5 is set forth in the Map, Plan and Report annexed hereto and made a part hereof as Exhibit A, which we, the undersigned, have read, understand and agree to the maximum amount to be expended for the Lima Water District No. 5 is \$31,140,000 with an estimated average cost for each taxable property of \$978 per year, as set forth in Exhibit A.

### STATEMENT OF WITNESS

I, <u>Half</u> in the Town of Lima, County of Livingston and State of New York within the boundaries of the proposed Lima Water District No. 5 as set forth in the annexed Exhibit A. Each of the owners of taxable real property located within the boundaries of the proposed Lima Water District No. 5, whose names are subscribed o this Petition sheet, containing & signatures, subscribed his/her name in my presence. I understand that this statement will be accepted for all purposes as the equivalent of an affidavit and if it contains a materially

false statement shall sobject the to the same penalties as if I had been duly sworn. Signature: \_\_\_\_\_\_\_Date: \_\_\_\_\_\_Date: \_\_\_\_\_\_DIG/2.3\_\_\_\_\_\_\_ \*Apportioned assessed values were used for parcels with only a portion locted within Lima Water District No. 5

Tax ID	Owner Name	Street or PO Box	Municipality	Zip Code	Assessed Value	Signature	Date
71-34.12	Collins, Gregory	4820 Darby Rd	Avon, NY	14414	\$33,000	· · · · · · · · · · · · · · · · · · ·	
71-34.11	Collins, Joanna	4820 Darby Rd	Avon, NY	14414	\$8,000		
71-34.12	Collins, Joanna	4820 Darby Rd	Avon, NY	14414	\$33,000		
471-5.2	Combo, Michael P	2325 Plank Rd	Lima, NY	14485	\$181,250	Hircard-	1017/2
371-43	Conine, Lisa A	7515 East Main Rd	Lima, NY	14485	\$165,200		
471-21	Conyard, Jay W	7401 Chase Rd	Lima, NY	14485	\$209,600		
471-22	Conyard, Jay W	7441 Chase Rd	Lima, NY	14485	\$11,000		
52-21.21	Coon, Jacob	6884 Egan Rd	Honeoye Falls, NY	14472	\$179,450		
2-57.111	Cooper, Jeffrey	1860 Heath Markham Rd	Lima, NY	14485	\$32,000		
52-57.13	Cooper, Jeffrey L	1860 Heath Markham Rd	Lima, NY	14485	\$424,200		
61-44.2	Cooper, Kristen	6243 South Lima Rd	South Lima, NY	14558	\$84,100		
61-44.2	Cooper, William R	6243 South Lima Rd	South Lima, NY	14558	\$84,100	Previously Signed	
2-33.313	Copa, Sergio L	6731 West Main Rd	Lima, NY	14485	\$165,000		



We, the undersigned, pursuant to the latest completed assessment roll of the Town of Lima, are owners of taxable real property located in the proposed Lima Water District No. 5 owning in the aggregate at least onehalf (1/2) of the assessed valuation of all of the taxable real property of the proposed Town of Lima and also constituting the signatures of resident owners who own taxable real property aggregating at least one-half (1/2) of the assessed valuation of all of the taxable real property of the proposed Lima Water District No. 5 owned by residents.

The boundary of the proposed Lima Water District No. 5 is set forth in the Map, Plan and Report annexed hereto and made a part hereof as Exhibit A, which we, the undersigned, have read, understand and agree to the maximum amount to be expended for the Lima Water District No. 5 is \$31,140,000 with an estimated average cost for each taxable property of \$978 per year, as set forth in Exhibit A.

### STATEMENT OF WITNESS

, state as follows: I am over the age of 18 years and I now reside at 1465Valton in the Town of Lima, County of Livingston and State of New York within the boundaries of the proposed Lima Water District No. 5 as set forth in the annexed Exhibit A. Each of the owners of taxable real property located within the boundaries of the proposed Lima Water District No. 5, whose names are subscribed to this Petition sheet, containing 1 signatures, subscribed his/her name in my presence. I understand that this statement will be accepted for all purposes as the equivalent of an affidavit and if it contains a materially false statement shall subject me to the same penalties as if I had been duly sworn.

Signature: <u>Mil Aug</u>Date: <u>IO // 4/ 2 7</u> \*Apportioned assessed values were used for parcels with only a portion locked within Lima Water District No. 5

Tax ID	Owner Name	Street or PO Box	Municipality	Zip Code	Assessed Value	Signature	Date
262-5.2	Farron, Marsha	1150 Dalton Rd	Honeoye Falls, NY	14472	\$77,150		
581-7.1	Fedor, Anthony	1987 Doran Rd	Lima, NY	14485	\$5,000		
381-9	Feeney, Joseph R	2108 Pond Rd	Lima, NY	14485	\$98,450		
281-9	Fellows, Kent K	1301 Bragg St	Lima, NY	14485	\$195,850		
281-9	Fellows, Linda	1301 Bragg St	Lima, NY	14485	\$195,850		
262-26	Felstead, Cindy	6884 Heath Markham Rd	Honeoye Falls, NY	14472	\$95,300		
262-26	Feistead, Roger A	6884 Heath Markham Rd	Honeoye Falls, NY	14472	\$95,300		
371-4	Fenti, Maureen	7191 West Main St	Lima, NY	14485	\$21,600		
55.20-1-2	Finocchario, Brandy Lynn	PO Box 503	Livonia, NY	14487	\$67,750	& Brandy Inoccharo	5/13/2-
561-43.11	Finocchario, Catherine	6307 South Lima Rd	Livonia, NY	14487	\$186,800	0	,,,,,,,,,,,,,,,,,,,,,,,,,,,,,,,,,,,,,,,
55.20-1-2	Finocchario, Joseph	PO Box 503	Livonia, NY	14487	\$67,750		
561-43.12	Finocchario, Nicholas	6311 South Lima Rd	Livonia, NY	14558	\$103,100	· · ·	
461-20.11	Finucane, Barbara	6790 Jenks Rd	Lima, NY	14485	\$156,000		

We, the undersigned, pursuant to the latest completed assessment roll of the Town of Lima, are owners of taxable real property located in the proposed Lima Water District No. 5 owning in the aggregate at least onehalf (1/2) of the assessed valuation of all of the taxable real property of the proposed Town of Lima and also constituting the signatures of resident owners who own taxable real property aggregating at least one-half (1/2) of the assessed valuation of all of the taxable real property of the proposed Lima Water District No. 5 owned by residents.

The boundary of the proposed Lima Water District No. 5 is set forth in the Map, Plan and Report annexed hereto and made a part hereof as Exhibit A, which we, the undersigned, have read, understand and agree to the maximum amount to be expended for the Lima Water District No. 5 is \$31,140,000 with an estimated average cost for each taxable property of \$978 per vear, as set forth in Exhibit A.

### STATEMENT OF WITNESS

I, <u>Hardy</u> <u>LArd</u>, state as follows: I am over the age of 18 years and I now reside at <u>Hardy</u> in the Town of Lima, County of Livingston and State of New York within the boundaries of the proposed Lima Water District No. 5 as set forth in the annexed Exhibit A. Each of the owners of taxable real property located within the boundaries of the proposed Lima Water District No. 5, whose names are subscribed to this Petition sheet, containing <u>I</u> signatures, subscribed his/her name in my presence. I understand that this statement will be accepted for all purposes as the equivalent of an affidavit and if it contains a materially false statement shall subject me to the same penalties as if I had been duly sworn. Signature: <u>Signatures</u> <u>Signatu</u>

Tax ID	Owner Name	Street or PO Box	Municipality	Zip Code	Assessed Value	Signature	Date
471-46.1	Gruschow Holdings, LLC	7170 Jenks Rd	Lima, NY	14485	\$6,000		
471-55	Gruschow, Carolyn	2386 Clay St	Lima, NY	14485	\$233,800		
481-29.11	Gruschow, Carolyn	2386 Clay St	Lima, NY	14485	\$126,000		
481-30	Gruschow, Carolyn	2386 Clay St	Lima, NY	14485	\$7,200		
362-7	Gruschow, Charles F	1800 Dalton Rd	Lima, NY	14485	\$110,950		
371-61	Gruschow, Charles F	7600 East Main Rd	Lima, NY	14485	\$79,850	Chorts & Drunchu	10-923
371-61	Gruschow, Kathryn	7600 East Main Rd	Lima, NY	14485	\$79,850		
471-42.2	Gruschow, Linda	7115 Jenks Rd	Lima, NY	14485	\$17,250		
471-43.2	Gruschow, Linda	7115 Jenks Rd	Lima, NY	14485	\$137,450		
471-42.1	Gruschow, Roger	7170 Jenks Rd	Lima, NY	14485	\$324,000		
471-42.2	Gruschow, Roger	7115 Jenks Rd	Lima, NY	14485	\$17,250		
471-43.1	Gruschow, Roger	7170 Jenks Rd	Lima, NY	14485	\$6,000	· · · · ·	
471-46.1	Gruschow, Roger	7170 Jenks Rd	Lima, NY	14485	\$6,000		

We. the undersigned, pursuant to the latest completed assessment roll of the Town of Lima, are owners of taxable real property located in the proposed Lima Water District No. 5 owning in the aggregate at least onehalf (1/2) of the assessed valuation of all of the taxable real property of the proposed Town of Lima and also constituting the signatures of resident owners who own taxable real property aggregating at least one-half (1/2) of the assessed valuation of all of the taxable real property of the proposed Lima Water District No. 5 owned by residents.

The boundary of the proposed Lima Water District No. 5 is set forth in the Map, Plan and Report annexed hereto and made a part hereof as Exhibit A, which we, the undersigned, have read, understand and agree to the maximum amount to be expended for the Lima Water District No. 5 is \$31,140,000 with an estimated average cost for each taxable property of \$978 per year, as set forth in Exhibit A.

### STATEMENT OF WITNESS

I, <u>A-A-</u>, state as follows: I am over the age of 18 years and I now reside at <u>I 463 <u>Mel</u> <u>I and</u> in the Town of Lima, County of Livingston and State of New York within the boundaries of the proposed Lima Water District No. 5 as set forth in the annexed Exhibit A. Each of the owners of taxable real property located within the boundaries of the proposed Lima Water District No. 5, whose names are subscribed</u> in the Town of Lima, County of Livingston and State of New York within the boundaries of the to this Petition sheet, containing 1 signatures, subscribed his/her name in my presence. I understand that this statement will be accepted for all purposes as the equivalent of an affidavit and if it contains a materially false statement shall subject me to the same penalties as if I had been duly sworn.

Signature: \_\_\_\_\_\_\_\_ Date: \_\_///////2/\_\_\_\_\_\_ \*Apportioned assessed values were vised for parcels with only a portion locked within Lima Water District No. 5

Tax ID	Owner Name	Street or PO Box	Municipality	Zip Code	Assessed Value	Signature	Date
461-5.119	Helm, Karen	2088 Livonia Center Rd	Lima, NY	14485	\$118,300		
561-28	Hemmerick, Kimberly	6465 South Lima Rd	South Lima, NY	14487	\$74,800		
281-15	Hendler, Janeen	1497 Bragg St	Lima, NY	14485	\$198,300	- 1 1	
281-15	Hendler, Peter E	1497 Bragg St	Lima, NY	14485	\$198,300	the then be	2/6/23
471-5.1	Hess, Jason J	2317 Plank Rd	Lima, NY	14485	\$417,200		
273-38	Hill, David M	1349 Dalton Rd	Lima, NY	14485	\$87,800	· · · · · · · · · · · · · · · · · · ·	
362-1.113	Hill, Debra	1540 Heath Markham Rd	Honeoye Falls, NY	14472	\$104,200	······································	
362-1.115	Hill, Debra I	1555 Heath Markham Rd	Honeoye Falls, NY	14472	\$30,000	·	
571-38	Hill, George A	4558 Cole Rd	Hemlock, NY	144660	\$12,950		
273-38	Hill, Patricia	1349 Dalton Rd	Lima, NY	14485	\$87,800		
571-38	Hill, Patricia	4558 Cole Rd	Hemlock, NY	144660	\$12,950		
481-22.121	Hill, Raymond	2610 Doran Rd	Lima, NY	14485	\$139,200	n da ser en anticipa de la composición de la composición de la composición de la composición de la composición La composición de la c	
362-1.113	Hill, Robert R	1540 Heath Markham Rd	Honeoye Falls, NY	14472	\$104,200		

We, the undersigned, pursuant to the latest completed assessment roll of the Town of Lima, are owners of taxable real property located in the proposed Lima Water District No. 5 owning in the aggregate at least onehalf (1/2) of the assessed valuation of all of the taxable real property of the proposed Town of Lima and also constituting the signatures of resident owners who own taxable real property aggregating at least one-half (1/2) of the assessed valuation of all of the taxable real property of the proposed Lima Water District No. 5 owned by residents.

The boundary of the proposed Lima Water District No. 5 is set forth in the Map, Plan and Report annexed hereto and made a part hereof as Exhibit A, which we, the undersigned, have read, understand and agree to the maximum amount to be expended for the Lima Water District No. 5 is \$31,140,000 with an estimated average cost for each taxable property of \$978 per year, as set forth in Exhibit A.

### STATEMENT OF WITNESS

I, <u>Hody</u>, <u>He</u>, state as follows: I am over the age of 18 years and I now reside at <u>1465</u> <u>in the Town of Lima</u>, County of Livingston and State of New York within the boundaries of the proposed Lima Water District No. 5 as set forth in the annexed Exhibit A. Each of the owners of taxable real property located within the boundaries of the proposed Lima Water District No. 5, whose names are subscribed to this Petition sheet, containing <u>1</u> signatures, subscribed his/her name in my presence. I understand that this statement will be accepted for all purposes as the equivalent of an affidavit and if it contains a materially

Tax ID	Owner Name	Street or PO Box	Municipality	Zip Code	Assessed Value	Signature	Date
55.20-1-14.1	Hill, Tammy	6317 South Lima Rd	South Lima, NY	14558	\$154,000	(Jammy Ha)	4/14/23
481-22.121	Hill, Teresa	2610 Doran Rd	Lima, NY	14485	\$139,200	a ja	į t
471-41.1	Hoff, Sarah	7114 Jenks Rd	Lima, NY	14485	\$149,050		
471-41.21	Hoff, Sarah	7114 Jenks Rd	Lima, NY	14485	\$1,000		
471-41.1	Hoff, Steve R	7114 Jenks Rd	Lima, NY	14485	\$149,050		
471-41.21	Hoff, Steve R	7114 Jenks Rd	Lima, NY	14485	\$1,000		
371-13	Hoffman, Beth Ann	1714 Bragg St	Lima, NY	14485	\$113,000		
371-13	Hoffman, Douglas E	1714 Bragg St	Lima, NY	14485	\$113,000		·
471-6.11	Hoffman, James E	2206 Clay St	Lima, NY	14485	\$156,100		
471-6.11	Hoffman, Marilee	2206 Clay St	Lima, NY	14485	\$156,100		
273-46.111	Hofmann, James R Jr.	7165 Heath Markham Rd	Lima, NY	14485	\$161,950	Previously Signed	
273-46.111	Hofmann, Laurene	7165 Heath Markham Rd	Lima, NY	14485	\$161,950	· · · · · · · · · · · · · · · · · · ·	
362-25.12	Holevinski, Holly A	2240 Michigan Rd	Lima, NY	14485	\$192,200		

We, the undersigned, pursuant to the latest completed assessment roll of the Town of Lima, are owners of taxable real property located in the proposed Lima Water District No. 5 owning in the aggregate at least onehalf (1/2) of the assessed valuation of all of the taxable real property of the proposed Town of Lima and also constituting the signatures of resident owners who own taxable real property aggregating at least one-half (1/2) of the assessed valuation of all of the taxable real property of the taxable real property of the proposed Lima Water District No. 5 owned by residents.

The boundary of the proposed Lima Water District No. 5 is set forth in the Map, Plan and Report annexed hereto and made a part hereof as Exhibit A, which we, the undersigned, have read, understand and agree to the maximum amount to be expended for the Lima Water District No. 5 is \$31,140,000 with an estimated average cost for each taxable property of \$978 per year, as set forth in Exhibit A.

### STATEMENT OF WITNESS

1, 463 2, 47, 45, 1, 47, 1, 4

Tax ID	Owner Name	Street or PO Box	Municipality	Zip Code	Assessed Value	Signature	Date
581-1.12	Mc Glynn, Timothy	7172 Meadowview Ave	Lima, NY	14485	\$20,000		
272-18	Mc Kay, Donna	7710 Corby Rd	Lima, NY	14485	\$177,950		
272-18	Mc Kay, Robert F	. 7710 Corby Rd	Lima, NY	14485	\$177,950	Previously Signed	
561-18.112	Mc Laughlin, James	6620 Woodruff Rd	Lima, NY	14485	\$128,350		
561-18.112	Mc Laughlin, Kelley	6620 Woodruff Rd	Lima, NY	14485	\$128,350		
461-25	McCarthy, Sarah	2535 Poplar Hill Rd	Lima, NY	14485	\$180,500		
481-3.1	McCormick, Darrin	7980 Gleason Rd	Lima, NY	14485	\$228,950		
481-3.1	McCormick, Jana R	7980 Gleason Rd	Lima, NY	14485	\$228,950	$\bigcap  \bigcirc$	
262-5.1	McDaniel, Angela Rose	1148 Dalton Rd	Honeoye Falls, NY	14472	\$139,300	Danala Melle	5/13/
481-23.22	McGowen, Katherine	7878 Chase Rd	Lima, NY	14485	\$110,700		11-1
471-31.33	McGunnigle, Stephen A	50 East St	Honeoye Falls, NY	14472	\$12,500		
362-53	McInroy, Jessica M	1883 Heath Markham Rd	Lima, NY	14485	\$182,400		
273-54.1	McIntee, Jr, William A	7111 Gale Rd	Lima, NY	14485	\$233,450		



To: The Town Board of the Town of Lima

We, the undersigned, pursuant to the latest completed assessment roll of the Town of Lima, are owners of taxable real property located in the proposed Lima Water District No. 5 owning in the aggregate at least onehalf (1/2) of the assessed valuation of all of the taxable real property of the proposed Town of Lima and also constituting the signatures of resident owners who own taxable real property aggregating at least one-half (1/2) of the assessed valuation of all of the taxable real property of the taxable real property of the proposed Lima Water District No. 5 owned by residents.

The boundary of the proposed Lima Water District No. 5 is set forth in the Map, Plan and Report annexed hereto and made a part hereof as **Exhibit A**, which we, the undersigned, have read, understand and agree to the maximum amount to be expended for the Lima Water District No. 5 is \$31,140,000 with an estimated average cost for each taxable property of \$978 per year, as set forth in **Exhibit A**.

### STATEMENT OF WITNESS

1, <u><u>Marchy</u>, <u>state</u> as follows: I am over the age of 18 years and I now reside at <u><u>J</u><u>M</u>(<u>J</u><u>J</u><u>C</u>(<u>H</u><u>S</u><u>J</u>) in the Town of Lima, County of Livingston and State of New York within the boundaries of the proposed Lima Water District No. 5 as set forth in the annexed Exhibit A. Each of the owners of taxable real property located within the boundaries of the proposed Lima Water District No. 5, whose names are subscribed to this Petition sheet, containing <u>J</u> signatures, subscribed his/her name in my presence. I understand that this statement will be accepted for all purposes as the equivalent of an affidavit and if it contains a materially</u></u>

false statement shall subject me to the same penalties as if I had been duly sworn. Date: 10/12/22 Signature:

Tax ID	Owner Name	Street or PO Box	Municipality	Zip Code	Assessed Value	Signature	Date
561-39.21	Mills, James Michael	135 Longview Blvd	Livonia, NY	14487	\$18,900		
571-26.12	Milton, Doris	2900 Plank Rd	Lima, NY	14485	\$97,650		
571-26.12	Milton, Edward A	2900 Plank Rd	Lima, NY	14485	\$97,650		
362-66	Miner, Samuel B	1660 Heath Markham Rd	Honeoye Falls, NY	14472	\$220,100	· · · · · · · · · · · · · · · · · · ·	
561-22.113	Mitchell, Kimberly	6465 South Lima Road	South Lima, NY	14458	\$4,000		
561-22.117	Mitchell, Kimberly	6465 South Lima Road	Livonia, NY	14487	\$6,000		
561-22.113	Mitchell, Scott	6465 South Lima Road	South Lima, NY	14458	\$4,000	Previously Signed	-
561-22.117	Mitchell, Scott	6465 South Lima Road	Livonia, NY	14487	\$6,000	Previously Signed	
561-28	Mitchell, Scott W	6465 South Lima Rd	South Lima, NY	14487	\$74,800	Previously Signed	
362-72.2	Moore, Barbara	12 Locust St	Honeoye Falls, NY	14472	\$151,200		
55.20-1-12.1	Moore, Robert J	6295 South Lima Rd	South Lima, NY	14558	\$68,050	17 mon	SIIJ
362-72.2	Moore, Stephen	12 Locust St	Honeoye Falls, NY	14472	\$151,200		/ 4
461-33	Morey, Sarah	2378 Poplar Hill Rd	Lima, NY	14485	\$83,500		

### To: The Town Board of the Town of Lima

We, the undersigned, pursuant to the latest completed assessment roll of the Town of Lima, are owners of taxable real property located in the proposed Lima Water District No. 5 owning in the aggregate at least onehalf (1/2) of the assessed valuation of all of the taxable real property of the proposed Town of Lima and also constituting the signatures of resident owners who own taxable real property aggregating at least one-half (1/2) of the assessed valuation of all of the taxable real property of the proposed Lima Water District No. 5 owned by residents.

The boundary of the proposed Lima Water District No. 5 is set forth in the Map, Plan and Report annexed hereto and made a part hereof as Exhibit A, which we, the undersigned, have read, understand and agree to the maximum amount to be expended for the Lima Water District No. 5 is \$31,140,000 with an estimated average cost for each taxable property of \$978 per year, as set forth in Exhibit A.

### STATEMENT OF WITNESS

I, MAY LUKE, state as follows: I am over the age of 18 years and I now reside at <u>145 1/21/20</u> in the Town of Lima, County of Livingston and State of New York within the boundaries of the proposed Lima Water District No. 5 as set forth in the annexed Exhibit A. Each of the owners of taxable real property located within the boundaries of the proposed Lima Water District No. 5, whose names are subscribed 465 to this Petition sheet, containing 🖉 signatures, subscribed his/her name in my presence. I understand that this statement will be accepted for all purposes as the equivalent of an affidavit and if it contains a materially

false statement shall subject the to the same penalties as if I had been duly sworn. Signature: \_\_\_\_\_\_\_\_\_Date: \_\_\_\_\_\_Date: \_\_\_\_\_\_\_Date: \_\_\_\_\_\_\_\_\_ \*Apportioned assessed values were used for parcels with only a portion locted within Lima Water District No. 5

Tax ID	Owner Name	Street or PO Box	Municipality	Zip Code	Assessed Value	Signature	Date
471-31.31	Relyea, William Jr.	2337 Plank Rd	Lima, NY	14485	\$152,300		
271-68	Reulbach, Kathleen	1073 York St	Honeoye Falls, NY	14472	\$119,800		
561-22.118	Reynolds, Daniel	2972 Poplar Hill Rd	Lima, NY	14485	\$10,300		
561-22.2	Reynolds, Daniel	2972 Poplar Hill Rd	Lima, NY	14485	\$79,250	· · · · · · · · · · · · · · · · · · ·	
561-22.118	Reynolds, Gloria	2972 Poplar Hill Rd	Lima, NY	14485	\$10,300	*	
561-22.2	Reynolds, Gloria	2972 Poplar Hill Rd	Lima, NY	14485	\$79,250		
571-6.11	Richardson, Kasey	2755 Plank Rd	Lima, NY	14485	\$135,000	t i num transformer	
571-6.11	Richardson, Maxwell F	2755 Plank Rd	Lima, NY	14485	\$135,000		
262-30	Ricklefs, Elmer D	1468 Dalton Rd	Lima, NY	14485	\$227,100	TRA, Joh ADM	6/29
561-42	Riley, John	6281 South Lima Rd	South Lima, NY	14558	\$97,500		·
561-42	Riley, Laurie	6281 South Lima Rd	South Lima, NY	14558	\$97,500		
571-36.11	Ripple, Nicholas	6805 Woodruff Rd	Lima, NY	14485	\$164,650	Previously Signed	
571-36.11	Ripple, Robin	6805 Woodruff Rd	Lima, NY	14485	\$164,650		

We, the undersigned, pursuant to the latest completed assessment roll of the Town of Lima, are owners of taxable real property located in the proposed Lima Water District No. 5 owning in the aggregate at least onehalf (1/2) of the assessed valuation of all of the taxable real property of the proposed Town of Lima and also constituting the signatures of resident owners who own taxable real property aggregating at least one-half (1/2) of the assessed valuation of all of the taxable real property of the proposed Lima Water District No. 5 owned by residents.

The boundary of the proposed Lima Water District No. 5 is set forth in the Map, Plan and Report annexed hereto and made a part hereof as Exhibit A, which we, the undersigned, have read, understand and agree to the maximum amount to be expended for the Lima Water District No. 5 is \$31,140,000 with an estimated average cost for each taxable property of \$978 per year, as set forth in Exhibit A.

### STATEMENT OF WITNESS

state as follows: I am over the age of 18 years and I now reside at \_\_\_\_\_K 1/c ( For in the Town of Lima, County of Livingston and State of New York within the boundaries of the proposed Limá Water District No. 5 as set forth in the annexed Exhibit A. Each of the owners of taxable real property located within the boundaries of the proposed Lima Water District No. 5, whose names are subscribed to this Petition sheet, containing 💪 signatures, subscribed his/her name in my presence. I understand that this statement will be accepted for all purposes as the equivalent of an affidavit and if it contains a materially false statement shall subject ine to the same penalties as if I had been duly sworn.

14Ã \*Apportioned assessed values were used for parcels with only a portion locted within Lima Water District No. 5

Tax ID	Owner Name	Street or PO Box	Municipality	Zip Code	Assessed Value	Signature	Date
371-8.2	Tenny, Marietta	7713 East Main Rd	Lima, NY	14485	\$113,800		
371-8.2	Tenny, Robert E	7713 East Main Rd	Lima, NY	14485	\$113,800		
561-18.2	Tewksbury, Dwight	6629 Woodruff Rd	Lima, NY	14485	\$139,700		
561-18.2	Tewksbury, Elsie	6629 Woodruff Rd	Lima, NY	14485	\$139,700		
362-28.22	The Village of Lima	7329 East Main Sts	Lima, NY	14485	\$307,200		
471-48.113	Thompson, Duane A	2630 Clay St	Lima, NY	14485	\$124,300		
471-48.113	Thompson, Marie	2630 Clay St	Lima, NY	14485	\$124,300	-	
362-26	Titus, Eric	2276 Michigan Rd	Lima, NY	14485	\$178,600		
362-26	Titus, Eric	2276 Michigan Rd	Lima, NY	14485	\$178,600		
273-42.5	Toland, James D	7130 Heath Markham Rd	Lima, NY	14485	\$97,750		
273-42.5	Toland, Robyn	7130 Heath Markham Rd	Lima, NY	14485	\$97,750		
362-11.33	Tondryk, Anthony	7783 Martin Rd	Lima, NY	14485	\$82,200	Amover	10.19.33
273-51.7	Tooley, Curtis A	7176 Gale Rd	Lima, NY	14485	\$122,100		





We, the undersigned, pursuant to the latest completed assessment roll of the Town of Lima, are owners of taxable real property located in the proposed Lima Water District No. 5 owning in the aggregate at least onehalf (1/2) of the assessed valuation of all of the taxable real property of the proposed Town of Lima and also constituting the signatures of resident owners who own taxable real property aggregating at least one-half (1/2) of the assessed valuation of all of the taxable real property of the taxable real property of the proposed Lima Water District No. 5 owned by residents.

The boundary of the proposed Lima Water District No. 5 is set forth in the Map, Plan and Report annexed hereto and made a part hereof as Exhibit A, which we, the undersigned, have read, understand and agree to the maximum amount to be expended for the Lima Water District No. 5 is \$31,140,000 with an estimated average cost for each taxable property of \$978 per year, as set forth in Exhibit A.

### STATEMENT OF WITNESS

I, <u>HAJ</u> I. <u>H</u>, state as follows: I am over the age of 18 years and I now reside at <u>HAJ</u> in the Town of Lima, County of Livingston and State of New York within the boundaries of the proposed Lima Water District No. 5 as set forth in the annexed Exhibit A. Each of the owners of taxable real property located within the boundaries of the proposed Lima Water District No. 5 as set forth in the annexed Exhibit A. Each of the owners of taxable real property located within the boundaries of the proposed Lima Water District No. 5, whose names are subscribed to this Petition sheet, containing 2 signatures, subscribed his/her name in my presence. I understand that this statement will be accepted for all purposes as the equivalent of an affidavit and if it contains a materially false statement shall subject me to the same penalties as if I had been duly sworn.

Date: 23 Signature:

Tax ID	Owner Name	Street or PO Box	Municipality	Zip Code	Assessed Value	Signature	Date
561-9.14	Yarka, Charmaine R	6664 Woodruff Rd	Lima, NY	14485	\$187,900		
362-11.1	Yatteau, Janice M	1840 Dalton Rd	Lima, NY	14485	\$184,700		
262-28.2	Yorks, Barbara C	6940 Heath Markham Rd	Honeoye Falls, NY	14472	\$136,500		
273-51.3	Yorks, Dawn	1469 Dalton Rd	Lima, NY	14485	\$129,600	Dawn Hy Jorke	16.58-2
262-28.2	Yorks, Karen	6940 Heath Markham Rd	Honeoye Falls, NY	14472	\$136,500	- nj	
281-16	Yorks, Marylin	1519 Bragg St	Lima, NY	14485	\$80,100		
273-51.3	Yorks, Michael	1469 Dalton Rd	Lima, NY	14485	\$129,600		
281-16	Yorks, Ralph J	1519 Bragg St	Lima, NY	14485	\$80,100		
262-29.22	Yorks, Robert A	6857 Heath Markham Rd	Honeoye Falls, NY	14472	\$280,800	In Ala, P	
273-39	Young, Michael C	1343 Dalton Rd	Lima, NY	14485	\$207,400	H What Lover	5/13/2
55.20-1-19	Youngman, Catherine	6369 South Lima Rd	Livonia, NY	14487	\$93,950		7
55.20-1-19	Youngman, Darrell R	6369 South Lima Rd	Livonia, NY	14487	\$93,950		
481-23.1	Zagmaster, Marygrace	7880 Chase Rd	Lima, NY	14485	\$127,750	9448 Arc. 24	

### PETHION TO REQUEST LINIA WALL DISTRICT NO. 3

We, the undersigned, pursuant to the latest completed assessment roll of the Town of Lima, are owners of taxable real property located in the proposed Lima Water District No. 5 owning in the aggregate at least onehalf (1/2) of the assessed valuation of all of the taxable real property of the proposed Town of Lima and also constituting the signatures of resident owners who own taxable real property aggregating at least one-half (1/2) of the assessed valuation of all of the taxable real property of the proposed Lima Water District No. 5 owned by residents.

The boundary of the proposed Lima Water District No. 5 is set forth in the Map, Plan and Report annexed hereto and made a part hereof as Exhibit A, which we, the undersigned, have read, understand and agree to the maximum amount to be expended for the Lima Water District No. 5 is \$31,140,000 with an estimated average cost for each taxable property of \$978 per year, as set forth in Exhibit A.

### STATEMENT OF WITNESS

I, <u>Teter Henefle</u> state as follows: I am over the age of 18 years and I now reside at <u>1497</u> <u>Bragg</u> <u>Sr</u> in the Town of Lima, County of Livingston and State of New York within the boundaries of the proposed Lima Water District No. 5 as set forth in the annexed Exhibit A. Each of the owners of taxable real property located within the boundaries of the proposed Lima Water District No. 5, whose names are subscribed to this Petition sheet, containing <u>2</u> signatures, subscribed his/her name in my presence. I understand that this statement will be accepted for all purposes as the equivalent of an affidavit and if it contains a materially 

Tax ID	Owner Name	Street or PO Box	Municipality	Zip Code	Assessed Value	Signature	Date
362-46	Benson, Kenneth W	6608 East Avon-Lima Rd	Avon, NY	14414	\$383,250		
581-1.2	Berchen, Tobi	2711 Clay St	Lima, NY	144850	\$388,900		
461-37	Berthin, David	6478 Cleary Rd	Avon, NY	14414	\$138,650		
461-37	Berthin, Tracy	6478 Cleary Rd	Avon, NY	14414	\$138,650	~	
281-11 <sub>V</sub>	Best, Douglas B	1411 Bragg St	Lima, NY	14485	\$323,100	Douglas BBost	3/12/23
281-11 y	Best, Irene	1411 Bragg St	Lima, NY	14485	\$323,100	Grene M. Best	2/12/23
262-21.123	Bingeman, Alan L	9 Somerset Ln Apt 502	Edgewater, NJ	7020	\$1,000		
262-21.123	Bingeman, Maria	9 Somerset Ln Apt 502	Edgewater, NJ	7020	\$1,000		
461-14.112	Blazey, Edward B	2315 Michigan Rd	Lima, NY	14485	\$134,450		· .
461-14.112	Blazey, Mary	2315 Michigan Rd	Lima, NY	14485	\$134,450		
371-9.21	Blighton, David	7783 East Main Rd Apt A	Lima, NY	14485	\$96,550		
262-9	Bliss, Joanne	1340 Daiton Rd	Lima, NY	14485	\$116,800		
262-9	Bliss, Larry R	1340 Dalton Rd	Lima, NY	14485	\$116,800		





We, the undersigned, pursuant to the latest completed assessment roll of the Town of Lima, are owners of taxable real property located in the proposed Lima Water District No. 5 owning in the aggregate at least onehalf (1/2) of the assessed valuation of all of the taxable real property of the proposed Town of Lima and also constituting the signatures of resident owners who own taxable real property aggregating at least one-half (1/2) of the assessed valuation of all of the taxable real property of the proposed Lima Water District No. 5 owned by residents.

The boundary of the proposed Lima Water District No. 5 is set forth in the Map, Plan and Report annexed hereto and made a part hereof as Exhibit A, which we, the undersigned, have read, understand and agree to the maximum amount to be expended for the Lima Water District No. 5 is \$31,140,000 with an estimated average cost for each taxable property of \$978 per year, as set forth in Exhibit A.

### STATEMENT OF WITNESS

I. <u>Teter</u> Hend here, state as follows: I am over the age of 18 years and I now reside at <u>1497 BrAgg ST</u> in the Town of Lima, County of Livingston and State of New York within the boundaries of the proposed Lima Water District No. 5, as set forth in the annexed Exhibit A. Each of the owners of taxable real property located within the boundaries of the proposed Lima Water District No. 5, whose names are subscribed to this Petition sheet, containing 2 signatures, subscribed his/her name in my presence. I understand that this statement will be accepted for all purposes as the equivalent of an affidavit and if it contains a materially

Tax ID	Owner Name	Street or PO Box	Municipality	Zip Code	Assessed Value	Signature	Date
571-36.16	Brisbane, Linda L	30 Locust St	Lima, NY	14485	\$1,000		
362-2	Brisbane, Roger H	1600 Dalton Rd	Lima, NY	14485	\$152,000		
362-3.1	Brisbane, Roger H	1600 Dalton Rd	Lima, NY	14485	\$74,000		
561-46	Brisbane, Terri	4395 Main St	Hemlock, NY	14466	\$25,000		
272-16	Britt, Mark T	1279 York St	Lima, NY	14485	\$109,850		
273-27.3	Brockett, Colleen	7180 Gale Rd	Lima, NY	14485	\$85,050		
273-27.3	Brockett, Mark S	7180 Gale Rd	Lima, NY	14485	\$85,050		
362-11.2	Brokaw, Arland D	1848 Dalton Rd	Lima, NY	14485	\$222,300		
262-13.11	Brongo, Donna	135 Willard Rd	Pittsford, NY	14534	\$4,000		
273-9.111	Brongo, Donna	135 Willard Rd	Pittsford, NY	14534	\$5,000		
461-11	Brookins, Lois	2359 Livonia Center Rd	Lima, NY	14485	\$129,700		
371-31.21	Brooks, Andreas P	2190 Clay St	Lima, NY	14485	\$168,150	Ampec ogal	3(.31
371-31.21	Brooks, Lauren	2190 Clay St	Lima, NY	14485	\$168,150	2ht	3/18/2



We, the undersigned, pursuant to the latest completed assessment roll of the Town of Lima, are owners of taxable real property located in the proposed Lima Water District No. 5 owning in the aggregate at least onehalf (1/2) of the assessed valuation of all of the taxable real property of the proposed Town of Lima and also constituting the signatures of resident owners who own taxable real property aggregating at least one-half (1/2) of the assessed valuation of all of the taxable real property of the proposed Lima Water District No. 5 owned by residents.

The boundary of the proposed Lima Water District No. 5 is set forth in the Map, Plan and Report annexed hereto and made a part hereof as Exhibit A, which we, the undersigned, have read, understand and agree to the maximum amount to be expended for the Lima Water District No. 5 is \$31,140.000 with an estimated average cost for each taxable property of \$978 per year, as set forth in Exhibit A.

### STATEMENT OF WITNESS

I, <u>JELP\_//F</u>state as follows: I am over the age of 18 years and I now reside at <u>/457 Borney St</u> in the Town of Lima, County of Livingston and State of New York within the boundaries of the proposed Lima Water District No. 5 as set forth in the annexed Exhibit A. Each of the owners of taxable real property located within the boundaries of the proposed Lima Water District No. 5, whose names are subscribed to this Petition sheet, containing 1 signatures, subscribed his/her name in my presence. I understand that this statement will be accepted for all purposes as the equivalent of an affidavit and if it contains a materially

# 

Tax ID	Owner Name	Street or PO Box	Municipality	Zip Code	Assessed Value	Signature	Date
362-14	Chapman, Timothy J	1876 Dalton Rd	Lima, NY	14485	\$102,000		
262-21.124	Charleston, Abby	6852 Egan Rd	Honeoye Falls, NY	14472	\$108,550		
471-16	Checho, John S Jr	7428 Chase Rd	Lima, NY	14485	\$124,150		
571-43	Checho, Kimberly	5001 County Route 36	Honeoye, NY	14471	\$41,000		
571-43	Checho, Larry W	5001 County Route 36	Honeoye, NY	14471	\$41,000		
471-16	Checho, Margaret	7428 Chase Rd	Lima, NY	14485	\$124,150		
481-2.2	Chiapperino, Lynette	2130 Doran Rd	Lima, NY	14485	\$185,750		
481-2.2	Chiapperino, Robert	2130 Doran Rd	Lima, NY	14485	\$185,750		
362-9	Chiarilli, Theresa	1868 Dalton Rd	Lima, NY	14485	\$25,000		
362-13	Chiarilli, Theresa M	1868 Dalton Rd	Lima, NY	14485	\$157,700		
¥ 371-2.112	Childs, Jacky	7625 East Main Rd	Lima, NY	14485	\$150,000	Jocky Childs	3.24
¥371-2.112	Childs, Wayne A	7625 East Main Rd	Lima, NY	14485	\$150,000	V V Previously Signed	
461-23.1	Churchill, Debra	PO Box 542	Lima, NY	14485	\$80,650	Previously Signed	

We, the undersigned, pursuant to the latest completed assessment roll of the Town of Lima, are owners of taxable real property located in the proposed Lima Water District No. 5 owning in the aggregate at least onehalf (1/2) of the assessed valuation of all of the taxable real property of the proposed Town of Lima and also constituting the signatures of resident owners who own taxable real property aggregating at least one-half (1/2) of the assessed valuation of all of the taxable real property of the proposed Lima Water District No. 5 owned by residents.

The boundary of the proposed Lima Water District No. 5 is set forth in the Map, Plan and Report annexed hereto and made a part hereof as Exhibit A, which we, the undersigned, have read, understand and agree to the maximum amount to be expended for the Lima Water District No. 5 is \$31,140,000 with an estimated average cost for each taxable property of \$978 per year, as set forth in Exhibit A.

### STATEMENT OF WITNESS

te state as follows: I am over the age of 18 years and I now reside at 1497 Br Agg Y in the Town of Lima, County of Livingston and State of New York within the boundaries of the proposed Lima Water District No. 5 as set forth in the annexed Exhibit A. Each of the owners of taxable real property located within the boundaries of the proposed Lima Water District No. 5, whose names are subscribed to this Petition sheet, containing <u>f</u> signatures, subscribed his/her name in my presence phonderstand that this statement will be accepted for all purposes as the equivalent of an affidavit and if it contains a materially false statement shall subject me to the same penalties as if I had been duly sworn.

Signature: Date:

Tax ID	Owner Name	Street or PO Box	Municipality	Zip Code	Assessed Value	Signature	Date
362-49	Clarke, James T	6668 West Main Rd	Lima, NY	14485	\$62,750		
362-49	Clarke, Joanne	6668 West Main Rd	Lima, NY	14485	\$62,750		
x 272-17	Clarke, Mona H	1275 York St	Lima, NY	14485	\$216,400		
¥ 272-26.3	Clarke, Todd C	7526 Corby Rd	Honeoye Falls, NY	14472	\$388,300		
561-22.111	Clements, Caroline N	6481 South Lima Rd	Lima, NY	14485	\$100,500		
¥ <sup>272-3</sup>	Cole, Linda E	1196 York St	Honeoye Falls, NY	14472	\$96,150	Luda Ola	3/23/2
272-3	Cole, Matthew	1196 York St	Honeoye Falls, NY	14472	\$96,150		
273-48	Colegrove, Jill	7237 Heath Markham Rd	Lima, NY	14485	\$125,650	·	
273-48	Colegrove, Richard	7237 Heath Markham Rd	Lima, NY	14485	\$125,650		
581-2.1	Coleman, Cory L	2760 Doran Rd	Lima, NY	14485	\$254,000		
381-9	Coleman, Kayla	2108 Pond Rd	Lima, NY	14485	\$98,450		
371-23	Coleman, Shea M	2020 Doran Rd	Lima, NY	14485	\$266,600		
571-34.11	Collins, Gregory	4820 Darby Rd	Avon, NY	14414	\$8,000		

## To: The Town Board of the Town of Lima

We, the undersigned, pursuant to the latest completed assessment roll of the Town of Lima, are owners of taxable real property located in the proposed Lima Water District No. 5 owning in the aggregate at least onehalf (1/2) of the assessed valuation of all of the taxable real property of the proposed Town of Lima and also constituting the signatures of resident owners who own taxable real property appreciating at least one-half (1/2) of the assessed valuation of all of the taxable real property of the proposed Lima Water District No. 5 owned by residents.

PETITION TO REQUEST LIMA WATER DISTRICT NO. 5

The boundary of the proposed Lima Water District No. 5 is set forth in the Map, Plan and Report annexed hereto and made a part hereof as Exhibit A, which we, the undersigned, have read, understand and agree to the maximum amount to be expended for the Lima Water District No. 5 is \$31,140,000 with an estimated average cost for each taxable property of \$978 per year, as set forth in Exhibit A.

### STATEMENT OF WITNESS

I. <u>It Per Hencher</u> state as follows: I am over the age of 18 years and I now reside at <u>I447 but 455</u> in the Town of Lima, County of Livingston and State of New York within the boundaries of the proposed Lima Water District No. 5 as set forth in the annexed Exhibit A. Each of the owners of taxable real property located within the boundaries of the proposed Lima Water District No. 5, whose names are subscribed to this Petition sheet, containing <u>I</u> signatures, subscribed his/her name in my presence. I understand that this statement will be accepted for all purposes as the equivalent of an affidavit and if it contains a materially false statement shall subject me to the same penalties as if I had been duly sworn. Signature: \_\_\_\_\_\_\_Date: \_\_\_\_\_\_Date: \_\_\_\_\_\_Date: \_\_\_\_\_\_\_Date: \_\_\_\_\_\_\_Date: Date: \_\_\_\_\_\_\_\_Date: \_\_\_\_\_\_\_\_Date: Date: \_\_\_\_\_\_\_\_Date: Date: \_\_\_\_\_\_\_\_Date: Date: \_\_\_\_\_\_\_\_Date: Date: \_\_\_\_\_\_\_\_Date: Date: \_\_\_\_\_\_\_\_Date: Date: Da

Tax ID	Owner Name	Street or PO Box	Municipality	Zip Code	Assessed Value	Signature	Date
561-9.11	De Winde, Laura	6668 Woodruff Rd	Lima, NY	14485	\$99,750		
561-9.11	De Winde, Stephan	6668 Woodruff Rd	Lima, NY	14485	\$99,750		
571-12	DeCarlo, Yvonne	2961 Plank Rd	Lima, NY	14485	\$145,200		
481-7.119	Decker, Brian Joseph	2423 Doran Rd	Lima, NY	14485	\$211,100	Previously Signed	
481-7.118	Decker, Joseph G	29 South Ave	Bloomfield, NY	14469	\$96,400	Previously Signed	
262-8	DeGraff, Barbara	1330 Dalton Rd	Lima, NY	14485	\$126,750		
262-8	DeGraff, Charles A	1330 Dalton Rd	Lima, NY	14485	\$126,750		
272-15	Dehm, Adrienne	1285 York St	Lima, NY	14485	\$140,300		
481-23.22	Delarm, Aaron	7878 Chase Rd	Lima, NY	14485	\$110,700		
272-26.113	DeMartinis, Kimball	7637 Corby Rd	Honeoye Falls, NY	14472	\$222,500	Kindeep De Mottines	8/12/20
272-26.2	DeMartinis, Kimball	7637 Corby Rd	Honeoye Falls, NY	14472	\$6,000	N. DIA	12/00
272-56.112	DeMartinis, Kimball	7637 Corby Rd	Honeoye Falls, NY	14472	\$500	finded Demosteries	8/2/90
272-26.2	DeMartinis, Shirley	7637 Corby Rd	Honeoye Falls, NY	14472	\$6,000	Shealey De Mostures	3/12/21



We. the undersigned. pursuant to the latest completed assessment roll of the Town of Lima, are owners of taxable real property located in the proposed Lima Water District No. 5 owning in the aggregate at least onehalf (1/2) of the assessed valuation of all of the taxable real property of the proposed Town of Lima and also constituting the signatures of resident owners who own taxable real property aggregating at least one-half (1/2) of the assessed valuation of all of the taxable real property of the proposed Lima Water District No. 5 owned by residents.

The boundary of the proposed Lima Water District No. 5 is set forth in the Map, Plan and Report annexed hereto and made a part hereof as Exhibit A, which we, the undersigned, have read, understand and agree to the maximum amount to be expended for the Lima Water District No. 5 is \$31,140,000 with an estimated average cost for each taxable property of \$978 per year, as set forth in Exhibit A.

I. Jetu Ferry Westate as follows: I am over the age of 18 years and I now reside at 1497 Was 9 St in the Town of Lima, County of Livingston and State of New York within the boundaries of the proposed Lima Water District No. 5 as set forth in the annexed Exhibit A. Each of the owners of taxable real property located within the boundaries of the proposed Lima Water District No. 5, whose names are subscribed to this Petition sheet, containing Signatures, subscribed his/her name in my presence munderstand that this statement will be accepted for all purposes as the equivalent of an affidavit and if it contains a materially false statement shall subject me to the same penalties as if I had been duly sworn.

Signature: Date: <u>10/9/23</u> \*Apportioned assessed values were used for parcels with only a portion locted within Lima Water District No. 5

Tax ID	Owner Name	Street or PO Box	Municipality	Zip Code	Assessed Value	Signature	Date	
272-56.112	DeMartinis, Shirley	7637 Corby Rd	Honeoye Falis, NY	14472	\$500	Sheiley Dellasting	3/12/0	23
272-26.113	DeMartinis, Shirley A	7637 Corby Rd	Honeoye Falls, NY	14472	\$222,500	Shirley DM attains	3/12/2	023
461-57.2	DeMunn, Joseph W	2280 Michigan Rd	Lima, NY	14485	\$81,700	0,,,,,,,,,,,,,,,,,,,,,,,,,,,,,,,,,,,,,,	77	
461-57.2	DeMunn, Patrice	2280 Michigan Rd	Lima, NY	14485	\$81,700			
561-49	Denny, Stephen G	6193 South Lima Rd	Livonia, NY	14487	\$135,500			
481-3.261	Deville, Jennifer S	8042 Gleason Rd	Lima, NY	14485	\$345,150			
471-15.2	Dillman, Cherilyn	7440 Chase Rd	Lima, NY	14485	\$134,350			
471-15.2	Dillman, Robert F	7440 Chase Rd	Lima, NY	14485	\$134,350	······································		
362-30.13	Dinehart, Marcia	6957 West Main Rd	Lima, NY	14485	\$108,500	·		
61-27.212	Douglas, Martin W	6680 Jenks Rd	Lima, NY	14485	\$155,500			
61-27.212	Douglas, Robin	6680 Jenks Rd	Lima, NY	14485	\$155,500			
71-60.112	Dovichi, Michael D	1577 York St	Lima, NY	14488-5	\$270,000		3-18-2	2
71-60.112	Dovichi, Sara	1577 York St	Lima, NY	14485	\$270,000	1		



We, the undersigned, pursuant to the latest completed assessment roll of the Town of Lima, are owners of taxable real property located in the proposed Lima Water District No. 5 owning in the aggregate at least onenalf (1/2) of the assessed valuation of all of the taxable real property of the proposed Town of Lima and also constituting the signatures of resident owners who own taxable real property aggregating at least one-half (1/2) of the assessed valuation of all of the taxable real property of the proposed Town of Lima and also constituting the signatures of resident owners who own taxable real property aggregating at least one-half (1/2) of the assessed valuation of all of the taxable real property of the proposed Lima Water District No. 5 owned by residents.

The boundary of the proposed Lima Water District No. 5 is set forth in the Map, Plan and Report annexed hereto and made a part hereof as Exhibit A, which we, the undersigned, have read, understand and agree to the maximum amount to be expended for the Lima Water District No. 5 is \$31,140,000 with an estimated average cost for each taxable property of \$978 per year, as set forth in Exhibit A.

### STATEMENT OF WITNESS

*Lefter Level* state as follows: I am over the age of 18 years and I now reside at <u>*Lift bragg ST*</u> in the Town of Lima, County of Livingston and State of New York within the boundaries of the proposed Lima Water District No. 5 as set forth in the annexed Exhibit A. Each of the owners of taxable real property located within the boundaries of the proposed Lima Water District No. 5 as set forth in the annexed Exhibit A. Each of the owners of taxable real property located within the boundaries of the proposed Lima Water District No. 5 as set forth in the annexed Exhibit A. Each of the owners of taxable real property located within the boundaries of the proposed Lima Water District No. 5, whose names are subscribed to this Petition sheet, containing \_\_\_\_\_\_\_\_ signatures, subscribed his/her name in my presence. Lunderstand that this statement will be accepted for all purposes as the equivalent of an affidavit and if it contains a materially false statement shall subject me to the same penalties as if I had been guly sworn.

Signature: > Date: /// 91

Tax ID	Owner Name	Street or PO Box	Municipality	Zip Code	Assessed Value	Signature	Date
461-53.2	Dussault, Melissa	2615 Livonia Center Rd	Lima, NY	14485	\$121,350		
272-26.12	Eastham, Asher	7618 Corby Rd	Honeoye Falls, NY	14472	\$145,600		
362-57.141	Easton's Food & Drink, LLC	PO Box 60	Honeoye Falls, NY	14472	\$189,000		
561-36	Edgewood Real Estate, LLC	5064 Wilson Rd	Groveland, NY	14462	\$500		
561-37	Edgewood Real Estate, LLC	5064 Wilson Rd	Groveland, NY	14462	\$2,000		
461-27.11	Edison Revocable Living Trust	2550 Poplar Hill Rd	Lima, NY	14485	\$352,100		· · ·
272-2	Edmondson, Beth	1190 York St	Lima, NY	14485	\$123,950		· ·
272-2	Edmondson, James E	1190 York St	Lima, NY	14485	\$123,950		
461-52.12	Elardo, Christopher	6841 Cavanaugh Rd	Lima, NY	14485	\$194,400		
262-21.11	Elardo, Michael	6848 Egan Rd	Honeoye Falls, NY	14472	\$205,200		
161-27.12	Estes, Kaitlyn	2570 Poplar Hill Rd	Lima, NY	14485	\$122,900		
161-27.12	Estes, Robert G	2570 Poplar Hill Rd	Lima, NY	14485	\$122,900		
272-20.1	Evans, Diane	1245 York St	Lima, NY	14485	\$174,400	Dianemerans	3/12/2

We, the undersigned, pursuant to the latest completed assessment roll of the Town of Lima, are owners of taxable real property located in the proposed Lima Water District No. 5 owning in the aggregate at least onehalf (1/2) of the assessed valuation of all of the taxable real property of the proposed Town of Lima and also constituting the signatures of resident owners who own taxable real property aggregating at least one-half (1/2) of the assessed valuation of all of the taxable real property of the proposed Lima Water District No. 5 owned by residents.

The boundary of the proposed Lima Water District No. 5 is set forth in the Map, Plan and Report annexed hereto and made a part hereof as Exhibit A, which we, the undersigned, have read, understand and agree to the maximum amount to be expended for the Lima Water District No. 5 is \$31,140,000 with an estimated average cost for each taxable property of \$978 per year, as set forth in Exhibit A.

### STATEMENT OF WITNESS

to this Petition sheet, containing  $\int$  signatures, subscribed his/her name in my presence. Lunderstand that this statement will be accepted for all purposes as the equivalent of an affidavit and if it contains a materially false statement shall subject me to the same penalties as if I had been duly sworn.

Signature: \_\_\_\_\_\_\_Date: \_\_\_\_\_\_Date: \_\_\_\_\_\_Date: \_\_\_\_\_\_\_\_ \*Apportioned assessed variues were used for parcels with only a portion locted within Lima Water District No. 5

Tax ID	Owner Name	Street or PO Box	Municipality	Zip Code	Assessed Value	Signature	Date
581-1.12	Mc Glynn, Timothy	7172 Meadowview Ave	Lima, NY	14485	\$20,000		
272-18	Mc Kay, Donna	7710 Corby Rd	Lima, NY	14485	\$177,950	Ranna L. McKay	3/12
272-18	Mc Kay, Robert F	7710 Corby Rd	Lima, NY	14485	\$177,950	Previously Signed	
561-18.112	Mc Laughlin, James	6620 Woodruff Rd	Lima, NY	14485	\$128,350		
<b>61-18.11</b> 2	Mc Laughlin, Kelley	6620 Woodruff Rd	Lima, NY	14485	\$128,350		
461-25	McCarthy, Sarah	2535 Poplar Hill Rd	Lima, NY	14485	\$180,500		
481-3.1	McCormick, Darrin	7980 Gleason Rd	Lima, NY	14485	\$228,950		
481-3.1	McCormick, Jana R	7980 Gleason Rd	Lima, NY	14485	\$228,950		
262-5.1	McDaniel, Angela Rose	1148 Dalton Rd	Honeoye Falls, NY	14472	\$139,300		
181-23.22	McGowen, Katherine	7878 Chase Rd	Lima, NY	14485	\$110,700		
71-31.33	McGunnigle, Stephen A	50 East St	Honeoye Falls, NY	14472	\$12,500		
362-53	McInroy, Jessica M	1883 Heath Markham Rd	Lima, NY	14485	\$182,400		
273-54.1	McIntee, Jr, William A	7111 Gale Rd	Lima, NY	14485	\$233,450		

# To: The Town Board of the Town of Lima

PETITION TO REQUEST LIMA WATER DISTRICT NO. 5

We, the undersigned, pursuant to the latest completed assessment roll of the Town of Lima, are owners of taxable real property located in the proposed Lima Water District No. 5 owning in the aggregate at least onehalf (1/2) of the assessed valuation of all of the taxable real property of the proposed Town of Lima and also constituting the signatures of resident owners who own taxable real property aggregating at least one-half (1/2) of the assessed valuation of all of the taxable real property of the proposed Lima Water District No. 5 owned by residents,

The boundary of the proposed Lima Water District No. 5 is set forth in the Map, Plan and Report annexed hereto and made a part hereof as Exhibit A, which we, the undersigned, have read, understand and agree to the maximum amount to be expended for the Lima Water District No. 5 is \$31,140,000 with an estimated average cost for each taxable property of \$978 per year, as set forth in Exhibit A.

### STATEMENT OF WITNESS

, state as follows: I am over the age of 18 years and I now reside at 1497 Brage Sr in the Town of Lima, County of Livingston and State of New York within the boundaries of the proposed Lima Water District No. 5 as set forth in the annexed Exhibit A. Each of the owners of taxable real property located within the boundaries of the proposed Lima Water District No. 5, whose names are subscribed to this Petition sheet, containing a signatures, subscribed his/her name in my presence to more stand that this statement will be accepted for all purposes as the equivalent of an affidavit and if it contains a materially false statement shall subject me to the same penalties as if I had been duly sworn.

Signature: \_\_\_\_\_\_Date: \_\_\_\_\_Date: \_\_\_\_\_Date: \_\_\_\_\_\_\_Date: \_\_\_\_\_\_\_\_\_ \*Apportioned assessed values were used for parcels with only a portion locted within Lima Water District No. 5

Tax ID	Owner Name	Street or PO Box	Municipality	Zip Code	Assessed Value	Signature	Date
471-33.11	Noto, Judd J	2296 Plank Rd	Lima, NY	14485	\$200,000		
371-24.123	Noto, Susan	2096 Doran Rd	Lima, NY	14485	\$186,500		
371-24.124	Noto, Susan	2096 Doran Rd	Lima, NY	14485	\$32,550		
r <sup>371-28.1</sup>	Nuccitelli, Donna L	7728 East Main St	Lima, NY	14485	\$287,000		
362-29	Oak Ridge Cemetery	2380 Clay St	· Lima, NY	14485	\$77,900		
362-37.2	Oak Ridge Cemetery Association	2380 Clay St	Lima, NY	14485	\$40,000		· · · ·
571-41.21	Oberg, Andrew	176 Honeoye Falls #6 Rd	Rush, NY	14543	\$10,000		
571-41.21	Oberg, Ashley	176 Honeoye Falls #6 Rd	Rush, NY	14543	\$10,000		
371-24.122	Oberg, Kenneth	2126 Doran Rd	Lima, NY	14485	\$133,950		
371-24.122	Oberg, Nancy A	2126 Doran Rd	Lima, NY	14485	\$133,950		
281-12.1	O'Connell, Allysyn	1397 Bragg St	Lima, NY	14485	\$183,650	Nº. M	2/12/23
281-12.1	O'Connell, Michael A	1397 Bragg St	Lima, NY	14485	\$183,650	111 6 1	2/2/23
561-63.1	O'Connor, Christine M	2655 Garden St	Avon, NY	14414	\$150,000		19



We, the undersigned, pursuant to the latest completed assessment roll of the Town of Lima, are owners of taxable real property located in the proposed Lima Water District No. 5 owning in the aggregate at least onehalf (1/2) of the assessed valuation of all of the taxable real property of the proposed Town of Lima and also constituting the signatures of resident owners who own taxable real property aggregating at least onethe assessed valuation of all of the taxable real property of the taxable real property of the proposed Lima Water District No. 5 owning in the aggregate at least onethe assessed valuation of all of the taxable real property of the taxable real property of the proposed Lima Water District No. 5 owning in the aggregating at least onehalf (1/2) of

the assessed valuation of all of the taxable real property of the proposed Lima Water District No. 5 owned by residents. The boundary of the proposed Lima Water District No. 5 is set forth in the Map, Plan and Report annexed hereto and made a part hereof as Exhibit A, which we, the undersigned, have read, understand and agree to the maximum amount to be expended for the Lima Water District No. 5 is \$31,140,000 with an estimated average cost for each taxable property of \$978 per year, as set forth in Exhibit A.

### STATEMENT OF WITNESS

Signature: Date:

Tax ID	Owner Name	Street or PO Box	Municipality	Zip Code	Assessed Value	Signature	Date
581-14.11	Poprowski, Pam	2778 Clay St	Lima, NY	14485	\$3,500		
461-29.21	Potter, Andrew W	2670 Poplar Hill Rd	Lima, NY	14485	\$290,500	Previously Signed	
273-49	Powell, Anthony	1147 Dalton Rd	Honeoye Falls, NY	14472	\$220,200		
273-49	Powell, Nancy	1147 Dalton Rd	Honeoye Falls, NY	14472	\$220,200		· · · · · · · · · · · · · · · · · · ·
471-31.21	Powell, Robet W	7399 Doran Ln	Lima, NY	14485	\$108,750	· · · · · · · · · · · · · · · · · · ·	
, 272-29	Pownall, Lori	1290 York St	Lima, NY	14485	\$169,250	Xa: Paula 10	3/18/33
272-29	Pownall, Thomas G	1290 York St	Lima, NY	14485	\$169,250	god gran	1.0/4
461-1.21	Proctor, Christine	6341 Cleary Rd	Avon, NY	14414	\$127,550	10 19 Carry	3/13/2
461-1.21	Proctor, John P	6341 Cleary Rd	Avon, NY	14414	\$127,550		
273-12.2	Purvis, Brent A	7256 Heath Markham Rd	Lima, NY	14485	\$104,700		
273-12.2	Purvis, Deborah	7256 Heath Markham Rd	Lima, NY	14485	\$104,700		
481-7.22	Queeno, Karen	2369 Doran Rd	Lima, NY	14485	\$144,200		
481-7.22	Queeno, Timothy J	2369 Doran Rd	Lima, NY	14485	\$144,200		

We, the undersigned, pursuant to the latest completed assessment roll of the Town of Lima, are owners of taxable real property located in the proposed Lima Water District No. 5 owning in the aggregate at least onehalf (1/2) of the assessed valuation of all of the taxable real property of the proposed Town of Lima and also constituting the signatures of resident owners who own taxable real property aggregating at least one-half (1/2) of the assessed valuation of all of the taxable real property of the proposed Lima Water District No. 5 owned by residents.

The boundary of the proposed Lima Water District No. 5 is set forth in the Map, Plan and Report annexed hereto and made a part hereof as Exhibit A, which we, the undersigned, have read, understand and agree to the maximum amount to be expended for the Lima Water District No. 5 is \$31,140,000 with an estimated average cost for each taxable property of \$978 per year, as set forth in Exhibit A.

### STATEMENT OF WITNESS

I am over the age of 18 years and I now reside at <u>497 Brage</u> in the Town of Lima, County of Livingston and State of New York within the boundaries of the proposed Lima Water District No. 5 as set forth in the annexed Exhibit A. Each of the owners of taxable real property located within the boundaries of the proposed Lima Water District No. 5 as set forth in the annexed Exhibit A. Each of the owners of taxable real property located within the boundaries of the proposed Lima Water District No. 5, whose names are subscribed to this Petition sheet, containing  $\int$  signatures, subscribed his/her name in my presence. Junderstand that this statement will be accepted for all purposes as the equivalent of an affidavit and if it contains a materially false statement shall subi ject me to be same benalties as if I had been duly worn.

Signature: \_\_\_\_\_\_\_ Date: \_\_\_\_\_ Date: \_\_\_\_\_\_ Date: \_\_\_\_\_ Date: \_\_\_\_\_\_ Date: \_\_\_\_\_ Date: \_\_\_\_\_\_ Da

Tax ID	Owner Name	Street or PO Box	Municipality	Zip Code	Assessed Value	Signature	Date
272-21.1	Quinlivan, Heidi	1240 York St	Lima, NY	14485	\$156,350	Aleile q. Lel	3/23
272-21.1	Quinlivan, John R	1240 York St	Lima, NY	14485	\$156,350	Previously Signed	
362-8	Rackowski, Jason Michael	1772 Dalton Rd	Lima, NY	14485	\$215,400		
272-7.1	Raforth, Joy	510 Marsh Rd	Pittsford, NY	14534	\$121,350	Previously Signed	
272-7.1	Raforth, Richard L Jr.	510 Marsh Rd	Pittsford, NY	14534	\$121,350		
461-9.2	Ralp R Golemb Living Trust	2340 Livonia Center Rd	Lima, NY	14485	\$104,500		·
\$71-6.1	Randell, Serita	1601 York St	Lima, NY	14485	\$92,550		
461-13	Reagan, Timothy	2269 Michigan Rd	Lima, NY	14485	\$83,100		
481-9	Reakes, Mary	2282 Doran Rd	Lima, NY	14485	\$102,200		
481-9	Reakes, Roger A	2282 Doran Rd	Lima, NY	14485	\$102,200		
571-2.1	Recktenwald Family Trust	1411 Roanne Dr	La Habra, CA	90631	\$92,000		
62-61.112	Recktenwald, Jeffrey E	6615 East Avon Lima Rd	Avon, NY	14414	\$142,500		
362-31	Recktenwald, John	1750 Heath Markham Rd	Lima, NY	14485	\$28,500		

.



We, the undersigned, pursuant to the latest completed assessment roll of the Town of Lima, are owners of taxable real property located in the proposed Lima Water District No. 5 owning in the aggregate at least onehalf (1/2) of the assessed valuation of all of the taxable real property of the proposed Town of Lima and also constituting the signatures of resident owners who own taxable real property aggregating at least one-half (1/2) of the assessed valuation of all of the taxable real property of the taxable real property of the proposed Lima Water District No. 5 owned by residents.

The boundary of the proposed Lima Water District No. 5 is set forth in the Map, Plan and Report annexed hereto and made a part hereof as Exhibit A, which we, the undersigned, have read, understand and agree to the maximum amount to be expended for the Lima Water District No. 5 is \$31,140,000 with an estimated average cost for each taxable property of \$978 per year, as set forth in Exhibit A.

### STATEMENT OF WITNESS

I, <u>Here Here</u> in the Town of Lima, County of Livingston and State of New York within the boundaries of the proposed Lima Water District No. 5 as set forth in the annexed Exhibit A. Each of the owners of taxable real property located within the boundaries of the proposed Lima Water District No. 5, whose names are subscribed to this Petition sheet, containing 2 signatures, subscribed his/her name in my presence. I understand that this statement will be accepted for all purposes as the equivalent of an affidavit and if it contains a materially false statement shall subject me to the same penalties as if I had been duly sworn.

Signature: Date:

Tax ID	Owner Name	Street or PO Box	Municipality	Zip Code	Assessed Value	Signature	Date
≯ 371-8.2	Tenny, Marietta	7713 East Main Rd	Lima, NY	14485	\$113,800	Marietta Tenny	3-24
<b>371-8.2</b>	Tenny, Robert E	7713 East Main Rd	Lima, NY	14485	\$113,800	Robert 2 Terms	3-242
561-18.2	Tewksbury, Dwight	6629 Woodruff Rd	Lima, NY	14485	\$139,700	0	T V
561-18.2	Tewksbury, Elsie	6629 Woodruff Rd	Lima, NY	14485	\$139,700		
362-28.22	The Village of Lima	7329 East Main Sts	Lima, NY	14485	\$307,200		
471-48.113	Thompson, Duane A	2630 Clay St	Lima, NY	14485	\$124,300		
471-48.113	Thompson, Marie	2630 Clay St	Lima, NY	14485	\$124,300		
362-26	Titus, Eric	2276 Michigan Rd	Lima, NY	14485	\$178,600	- -	
362-26	Titus, Eric	2276 Michigan Rd	Lima, NY	14485	\$178,600		
273-42.5	Toland, James D	7130 Heath Markham Rd	Lima, NY	14485	\$97,750		
273-42.5	Toland, Robyn	7130 Heath Markham Rd	Lima, NY	14485	\$97,750		
362-11.33	Tondryk, Anthony	7783 Martin Rd	Lima, NY	14485	\$82,200		
273-51.7	Tooley, Curtis A	7176 Gale Rd	Lima, NY	14485	\$122,100		



We, the undersigned, pursuant to the latest completed assessment roll of the Town of Lima, are owners of taxable real property located in the proposed Lima Water District No. 5 owning in the aggregate at least onehalf (1/2) of the assessed valuation of all of the taxable real property of the proposed Town of Lima and also constituting the signatures of resident owners who own taxable real property aggregating at least one-half (1/2) of the assessed valuation of all of the taxable real property of the taxable real property of the proposed Lima Water District No. 5 owned by residents.

The boundary of the proposed Lima Water District No. 5 is set forth in the Map, Plan and Report annexed hereto and made a part hereof as Exhibit A, which we, the undersigned, have read, understand and agree to the maximum amount to be expended for the Lima Water District No. 5 is \$31,140,000 with an estimated average cost for each taxable property of \$978 per year, as set forth in Exhibit A.

### STATEMENT OF WITNESS

State as follows: I am over the age of 18 years and I now reside at 197 Br Agg St in the Town of Lima, County of Livingston and State of New York within the boundaries of the proposed Lima Water District No. 5 as set forth in the annexed Exhibit A. Each of the owners of taxable real property located within the boundaries of the proposed Lima Water District No. 5, whose names are subscribed to this Petition sheet, containing / signatures, subscribed his/her name in my presence. Junderstand that this statement will be accepted for all purposes as the equivalent of an affidavit and if it contains a materially false statement shall biect me to the same penalties as if I had been duly sworn.

Signature: Date:

Tax ID	Owner Name	Street or PO Box	Municipality	Zip Code	Assessed Value	Signature	Date
55.20-1-4	Warren, Barbara	6263 South Lima Rd	Livonia, NY	14487	\$70,900		
55.20-1-4	Warren, Gilbert D	6263 South Lima Rd	Livonia, NY	14487	\$70,900		
272-1.221	Washburn, Cheryl	7519 Corby Rd	Honeoye Falls, NY	14472	\$194,500		
272-1.221	Washburn, Jeffrey	7519 Corby Rd	Honeoye Falls, NY	14472	\$194,500		1
461-27.4	Waterstraat, Eric	6652 Jenks Rd	Lima, NY	14485	\$112,600		
461-27.4	Waterstraat, Kathleen	6652 Jenks Rd	Lima, NY	14485	\$112,600		
271-66	Weagley, Michael	711 West Ave	Rochester, NY	14611	\$189,000		
362-19	Weaver, Thomas F II	7074 West Main Rd	Lima, NY	14485	\$161,000		
461-4.2	Webb, James D	2245 Poplar Hill Rd	Avon, NY	14414	\$209,600		
461-35	Webb, James H	6402 East Avon-Lima Rd	Avon, NY	14414	\$8,000		
461-36	Webb, James H	6402 East Avon-Lima Rd	Avon, NY	14414	\$2,500		
461-4.1	Webb, James H	6402 East Avon-Lima Rd	Avon, NY	14414	\$20,000		
272-26.13	Weber, Ronald H	7566 Corby Rd	Honeoye Falls, NY	14472	\$260,300	Smald il habe	3/1-13



We, the undersigned, pursuant to the latest completed assessment roll of the Town of Lima, are owners of taxable real property located in the proposed Lima Water District No. 5 owning in the aggregate at least onehalf (1/2) of the assessed valuation of all of the taxable real property of the proposed Town of Lima and also constituting the signatures of resident owners who own taxable real property aggregating at least one-half (1/2) of the assessed valuation of all of the taxable real property of the taxable real property of the proposed Lima Water District No. 5 owned by residents.

The boundary of the proposed Lima Water District No. 5 is set forth in the Map, Plan and Report annexed hereto and made a part hereof as Exhibit A, which we, the undersigned, have read, understand and agree to the maximum amount to be expended for the Lima Water District No. 5 is \$31,140,000 with an estimated average cost for each taxable property of \$978 per year, as set forth in Exhibit A.

### STATEMENT OF WITNESS

state as follows: I am over the age of 18 years and I now reside at 1497 blags Sin the Town of Lima, County of Livingston and State of New York within the boundaries of the proposed Lima Water District No. 5 as set forth in the annexed Exhibit A. Each of the owners of taxable real property located within the boundaries of the proposed Lima Water District No. 5, whose names are subscribed false statement shall subject me to the same benalties as if I had been duly swom.

Signature: Pro Date: 10

Tax ID	Owner Name	Street or PO Box	Municipality	Zip Code	Assessed Value	Signature	Date
481-19.3	Wemes, Catherine L	2601 Doran Rd	Lima, NY	14485	\$212,500		
362-1.12	Werner, Ruth	1555 Heath Markham Rd	Honeoye Falls, NY	14472	\$186,000		
481-10.2	West, Jenifer	2270 Doran Rd	Lima, NY	14485	\$161,200		
481-10.2	West, Rayford J	2270 Doran Rd	Lima, NY	14485	\$161,200		
481-12	Westcott, Patricia	2400 Doran Rd	Lima, NY	14485	\$157,800		
561-56	White, Corey	530 Mendon-Iona Rd	Honeoye Falls, NY	14472	\$27,000		······
272-28.1	White, Cynthia	1278 York St	Lima, NY	14485	\$91,550		
561-56	White, Peter E	530 Mendon-Iona Rd	Honeoye Falls, NY	14472	\$27,000		
272-28.1	White, Richard E Life Use	1278 York St	Lima, NY	14485	\$91,550		
272-23	Whitman, Kimberly M	7620 Corby Rd	Honeoye Falls, NY	14472	\$190,500	2 The total	3-12-
571-10.2	Wiggins, Robert B	7278 West Main St	Lima, NY	14485	\$25,000		
571-6.12	Wiggins, Robert B	7278 West Main St	Lima, NY	14485	\$33,000		····
461-4.1	Wilber, David	6402 East Avon-Lima Rd	Avon, NY	14414	\$20,000	•	

To: The Town Board of the Town of Lima

We, the undersigned, pursuant to the latest completed assessment roll of the Town of Lima, are owners of taxable real property located in the proposed Lima Water District No. 5 owning in the aggregate at least onehalf (1/2) of the assessed valuation of all of the taxable real property of the proposed Town of Lima and also constituting the signatures of resident owners who own taxable real property aggregating at least one-half (1/2) of the assessed valuation of all of the taxable real property of the proposed Lima Water District No. 5 owned by residents.

The boundary of the proposed Lima Water District No. 5 is set forth in the Map. Plan and Report annexed hereto and made a part hereof as Exhibit A, which we, the undersigned, have read, understand and agree to the maximum amount to be expended for the Lima Water District No. 5 is \$31,140,000 with an estimated average cost for each taxable property of \$978 per year, as set forth in Exhibit A.

I, Key Hill, state as follows: I am over the age of 18 years and I now reside at 200 Dova Chin the Town of Lima, County of Livingston and State of New York within the boundaries of the proposed Lima Water District No. 5 as set forth in the annexed Exhibit A. Each of the owners of taxable real property located within the boundaries of the proposed Lima Water District No. 5, whose names are subscribed 

Tax ID	Owner Name	Street or PO Box	Municipality	Zip Code	Assessed Value	Signature	Date
55.20-1-15.21	Barnard, Michael W Jr	6321 South Lima Rd	South Lima, NY	14558	\$169,000		
272-14.1	Bartold, Carol	1388 York St	Lima, NY	14485	\$128,250		
272-30.2	Bartold, Carol	1388 York St	Lima, NY	14485	\$1,500		
272-14.1	Bartold, Donald R	1388 York St	Lima, NY	14485	\$128,250		
272-30.2	Bartold, Donald R	1388 York St	Lima, NY	14485	\$1,500		
262-17	Bayer, Christopher A	6923 Egan Rd	Honeoye Falls, NY	14472	\$280,800		
481-2.11	Bean, Bernetta	2266 Doran Rd	Lima, NY	14485	\$174,000	Previously Signed	
581-11.41	Bean, Brian A	2780 Doran Rd	Lima, NY	14485	\$106,450	Brian Bean	2/15h
481-2.11	Bean, John	2266 Doran Rd	Lima, NY	14485	\$174,000	Previously Signed	
581-11.41	Bean, Stephanie	2780 Doran Rd	Lima, NY	14485	\$106,450	Stephand Been à	115/23
273-33.1	Beaumont, LaVerne L	7175 Gale Rd	Lima, NY	14485	\$143,000		1000
561-63.2	Beck, Barbara	2623 Garden St	Avon, NY	14414	\$10,000	· · · · · · · · · · · · · · · · · · ·	
561-68	Beck, Barbara	2623 Garden St	Avon, NY	14414	\$82,650		



PETITION TO REQUEST LIM

TER DISTRICT NO. 5



To: The Town Board of the Town of Lima

We, the undersigned, pursuant to the latest completed assessment roll of the Town of Lima, are owners of taxable real property located in the proposed Lima Water District No. 5 owning in the aggregate at least onehalf (1/2) of the assessed valuation of all of the taxable real property of the proposed Town of Lima and also constituting the signatures of resident owners who own taxable real property aggregating at least one-half (1/2) of the assessed valuation of all of the taxable real property of the proposed Lima Water District No. 5 owned by residents.

The boundary of the proposed Lima Water District No. 5 is set forth in the Map, Plan and Report annexed hereto and made a part hereof as Exhibit A, which we, the undersigned, have read, understand and agree to the maximum amount to be expended for the Lima Water District No. 5 is \$31,140,000 with an estimated average cost for each taxable property of \$978 per year, as set forth in Exhibit A.

### STATEMENT OF WITNESS

I, Ley Hill, state as follows: I am over the age of 18 years and I now reside at 2610 Dorse Rulin the Town of Lima, County of Livingston and State of New York within the boundaries of the proposed/Lima Water District No. 5 as set forth in the annexed Exhibit A. Each of the owners of taxable real property located within the boundaries of the proposed Lima Water District No. 5, whose names are subscribed to this Petition sheet, containing 3 signatures, subscribed his/her name in my presence 1 understand that this statement will be accepted for all purposes as the equivalent of an affidavit and if it contains a materially 

Tax ID	Owner Name	Street or PO Box	Municipality	Zip Code	Assessed Value	Signature	Date
371-54.2	Button, Jacob	2163 Plank Rd	Lima, NY	14485	\$122,950	Previously Signed	
461-6	Button, Jane	2296 Livonia Center Rd	Lima, NY	14485	\$71,250		
371-54.2	Button, Leta J	2163 Plank Rd	Lima, NY	14485	\$122,950	Previously Signed	
461-22.12	Buzard, Brooke	2532 Livonia Center Rd	Lima, NY	14485	\$174,000		<u> </u>
371-48.1	C.E.N. Properties, LLC	7520 East Main St	Lima, NY	14485	\$1,331,000		
362-43	Caccamise, Norman	2109 Poplar Hill Rd	Lima, NY	14485	\$114,800		
581-7.1	Caccamise, Scott	1987 Doran Rd	Lima, NY	14485	\$5,000	I with account	4-16-23
381-15.1	Caccamise, Scott N	1987 Doran Rd	Lima, NY	14485	\$87,100	Icotto Jaccomi	4-16-23
581-9.2	Caccamise, Scott N	1987 Doran Rd	Lima, NY	14485	\$4,500	Just Jacimi	4-16-20
362-43	Caccamise, Shirley	2109 Poplar Hill Rd	Lima, NY	14485	\$114,800		
381-15.1	Caccamise, Trisha	1987 Doran Rd	Lima, NY	14485	\$87,100		
581-9.2	Caccamise, Trisha	1987 Doran Rd	Lima, NY	14485	\$4,500		
461-17.3	Cameron, Jr, Stephen D	6807 Jenks Rd	Lima, NY	14485	\$33,000		



To: The Town Board of the Town of Lima

We, the undersigned, pursuant to the latest completed assessment roll of the Town of Lima, are owners of taxable real property located in the proposed Lima Water District No. 5 owning in the aggregate at least onehalf (1/2) of the assessed valuation of all of the taxable real property of the proposed Town of Lima and also constituting the signatures of resident owners who own taxable real property aggregating at least one-half (1/2) of the assessed valuation of all of the taxable real property of the proposed Lima Water District No. 5 owned by residents.

The boundary of the proposed Lima Water District No. 5 is set forth in the Map, Plan and Report annexed hereto and made a part hereof as Exhibit A, which we, the undersigned, have read, understand and agree to the maximum amount to be expended for the Lima Water District No. 5 is \$31,140,000 with an estimated average cost for each taxable property of \$978 per year, as set forth in Exhibit A.

I, Kay 14.11, state as follows: I am over the age of 18 years and I now reside at 26/0 Porce RM in the Town of Lima, County of Livingston and State of New York within the boundaries of the proposed/Lima Water District No. 5 as set forth in the annexed Exhibit A. Each of the owners of taxable real property located within the boundaries of the proposed Lima Water District No. 5, whose names are subscribed to this Petition sheet, containing 2\_signatures, subscribed his/her name in my presence. I understand that this statement will be accepted for all purposes as the equivalent of an affidavit and if it contains a materially

false statement shart subject me to the same penalties as if I had been duly sworn. Signature: <u><u>Jo</u><u>19</u><u>23</u> \*Apportioned assessed values were used for parcels with only a portion locted within Lima Water District No. 5</u>

Tax ID	Owner Name	Street or PO Box	Municipality	Zip Code	Assessed Value	Signature	Date
461-18	Cameron, Jr, Stephen D	6807 Jenks Rd	Lima, NY	14485	\$301,300		
561-70.1	Carey, Diana L	6584 Woodruff Rd	Lima, NY	14485	\$290,600		
561-71.1	Carey, Diana L	6584 Woodruff Rd	Lima, NY	14485	\$11,000		
461-5.123	Carey, Jeffery	2319 Livonia Center Rd	Lima, NY	14485	\$167,200		
461-5.123	Carey, Kim	2319 Livonia Center Rd	Lima, NY	14485	\$167,200		
481-19.12	Carey, Stephen J	2595 Doran Rd	Lima, NY	14485	\$168,500		
561-71.1	Carey, William M	6584 Woodruff Rd	Lima, NY	14485	\$11,000		
371-19.171	Carson, William J	1842 Doran Rd	Lima, NY	14485	\$398,500	W/ha	5-6-23
262-13.21	Cary, Donna I	6933 Egan Rd	Honeoye Falls, NY	14472	\$135,900	Previously Signed	
55.20-1-20	Cascio, Stephanie R	6373 South Lima Rd	Livonia, NY	14487	\$159,600		
561-73	Case, Herbert R	6624 Woodruff Rd	Lima, NY	14485	\$96,400		
561-73	Case, Karen	6624 Woodruff Rd	Lima, NY	14485	\$96,400	1 / /	
481-3.261	Catalano, Anthony	8042 Gleason Rd	Lima, NY	14485	\$345,150	thath the	5/24





ale a substant and

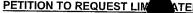
To: The Town Board of the Town of Lima

We, the undersigned, pursuant to the latest completed assessment roll of the Town of Lima, are owners of taxable real property located in the proposed Lima Water District No. 5 owning in the aggregate at least onehalf (1/2) of the assessed valuation of all of the taxable real property of the proposed Town of Lima and also constituting the signatures of resident owners who own taxable real property aggregating at least one-half (1/2) of the assessed valuation of all of the taxable real property of the proposed Lima Water District No. 5 owned by residents.

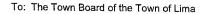
The boundary of the proposed Lima Water District No. 5 is set forth in the Map, Plan and Report annexed hereto and made a part hereof as Exhibit A, which we, the undersigned, have read, understand and agree to the maximum amount to be expended for the Lima Water District No. 5 is \$31,140,000 with an estimated average cost for each taxable property of \$978 per year, as set forth in Exhibit A.

I, <u>May</u> <u>H</u>, <u>I</u>, state as follows: I am over the age of 18 years and I now reside at <u>26/4</u> <u>Daras</u> <u>R</u> in the Town of Lima, County of Livingston and State of New York within the boundaries of the proposed Lima Water District No. 5 as set forth in the annexed Exhibit A. Each of the owners of taxable real property located within the boundaries of the proposed Lima Water District No. 5, whose names are subscribed to this Petition sheet, containing <u>4</u> signatures, subscribed his/her name in my presence. I understand that this statement will be accepted for all purposes as the equivalent of an affidavit and if it contains a materially false statement shall subject me to the same penalties as if I had been duly sworn. Signature: <u>Date</u>: <u>16 - 19 - 23</u> \*Apportioned assessed values were used for parcels with only a portion locted within Lima Water District No. 5

Tax ID	Owner Name	Street or PO Box	Municipality	Zip Code	Assessed Value	Signature	Date
362-14	Chapman, Timothy J	1876 Dalton Rd	Lima, NY	14485	\$102,000		
262-21.124	Charleston, Abby	6852 Egan Rd	Honeoye Falis, NY	14472	\$108,550		
471-16	Checho, John S Jr	7428 Chase Rd	Lima, NY	14485	\$124,150		
571-43	Checho, Kimberly	5001 County Route 36	Honeoye, NY	14471	\$41,000	Kimberly Chacha	10/13/23
571-43	Checho, Larry W	5001 County Route 36	Honeoye, NY	14471	\$41,000	Fand Meet.	16/31=
471-16	Checho, Margaret	7428 Chase Rd	Lima, NY	14485	\$124,150		/ 0 /
481-2.2	Schiapperino, Lynette	2130 Doran Rd	Lima, NY	14485	\$185,750		9/3/2
481-2.2	Solution Robert	2130 Doran Rd	Lima, NY	14485	\$185,750	12	9/2/
362-9	Chiarilli, Theresa	1868 Dalton Rd	Lima, NY	14485	\$25,000		1101
362-13	Chiarilli, Theresa M	1868 Dalton Rd	Lima, NY	14485	\$157,700		
371-2.112	Childs, Jacky	7625 East Main Rd	Lima, NY	14485	\$150,000		
371-2.112	Childs, Wayne A	7625 East Main Rd	Lima, NY	14485	\$150,000	Previously Signed	
461-23.1	Churchill, Debra	PO Box 542	Lima, NY	14485	\$80,650	Previously Signed	



ATER DISTRICT NO. 5



We, the undersigned, pursuant to the latest completed assessment roll of the Town of Lima, are owners of taxable real property located in the proposed Lima Water District No. 5 owning in the aggregate at least onehalf (1/2) of the assessed valuation of all of the taxable real property of the proposed Town of Lima and also constituting the signatures of resident owners who own taxable real property aggregating at least one-half (1/2) of the assessed valuation of all of the taxable real property of the proposed Lima Water District No. 5 owned by residents.

The boundary of the proposed Lima Water District No. 5 is set forth in the Map, Plan and Report annexed hereto and made a part hereof as Exhibit A, which we, the undersigned, have read, understand and agree to the maximum amount to be expended for the Lima Water District No. 5 is \$31,140,000 with an estimated average cost for each taxable property of \$978 per year, as set forth in Exhibit A.

I, <u>hey</u> <u>Hail</u>, state as follows: I am over the age of 18 years and I now reside at 2/16 Dorgan Pc. in the Town of Lima, County of Livingston and State of New York within the boundaries of the proposed/Lima Water District No. 5 as set forth in the annexed Exhibit A. Each of the owners of taxable real property located within the boundaries of the proposed Lima Water District No. 5, whose names are subscribed to this Petition sheet, containing <u>4</u> signatures, subscribed his/her name in my presence. <u>1</u> understand that this statement will be accepted for all purposes as the equivalent of an affidavit and if it contains a materially

Tax ID	Owner Name	Street or PO Box	Municipality	Zip Code	Assessed Value	Signature	Date
461-23.1	Churchill, Douglas S	PO Box 542	Lima, NY	14485	\$80,650		
262-13.22	Churnetski, Jilie	6931 Egan Rd	Honeoye Falls, NY	14472	\$141,250		
262-13.22	Churnetski, Paul M	6931 Egan Rd	Honeoye Falls, NY	14472	\$141,250		
271-2.115	Cintineo, John A	1037 York St	Honeoye Falls, NY	14472	\$199,800	Previously Signed	
271-2.115	Cintineo, Madonna	1037 York St	Honeoye Falls, NY	14472	\$199,800	Previously Signed	
561-39.11	Ciufo, Christopher	6351 South Lima Rd	Livonia, NY	14487	\$304,600	Previously Signed	
481-3.211	Clapp, Debra	2275 Doran Rd	Lima, NY	14485	\$14,000	Dalyy & Mapo	5.14
481-3.22	Clapp, Debra	2275 Doran Rd	Lima, NY	14485	\$156,800	Alue A Miles	0,14.
481-3.211	Clapp, Ralph A	2275 Doran Rd	Lima, NY	14485	\$14,000	Repart Clans	2-14
481-3.22	Clapp, Ralph A	2275 Doran Rd	Lima, NY	14485	\$156,800	Ralph Clarp	2-j4.
262-4	Clark, Larry R Jr.	1110 Dalton Rd	Honeoye Falls, NY	14472	\$142,200		
262-4	Clark, Tracy	1110 Dalton Rd	Honeoye Falis, NY	14472	\$142,200		
272-26.3	Clarke, Heidi	7526 Corby Rd	Honeoye Falls, NY	14472	\$388,300		





We, the undersigned, pursuant to the latest completed assessment roll of the Town of Lima, are owners of taxable real property located in the proposed Lima Water District No. 5 owning in the aggregate at least onehalf (1/2) of the assessed valuation of all of the taxable real property of the proposed Town of Lima and also constituting the signatures of resident owners who own taxable real property aggregating at least one-half (1/2) of the assessed valuation of all of the taxable real property of the proposed Lima Water District No. 5 owned by residents.

The boundary of the proposed Lima Water District No. 5 is set forth in the Map, Plan and Report annexed hereto and made a part hereof as Exhibit A, which we, the undersigned, have read, understand and agree to the maximum amount to be expended for the Lima Water District No. 5 is \$31,140,000 with an estimated average cost for each taxable property of \$978 per year, as set forth in Exhibit A.

I, Hay Hall , state as follows: I am over the age of 18 years and I now reside at 26/6 Derce Rd. in the Town of Lima, County of Livingston and State of New York within the boundaries of the proposed Lima Water District No. 5 as set forth in the annexed Exhibit A. Each of the owners of taxable real property located within the boundaries of the proposed Lima Water District No. 5, whose names are subscribed to this Petition sheet, containing 1 signatures, subscribed his/her name in my presence. I understand that this statement will be accepted for all purposes as the equivalent of an affidavit and if it contains a materially

false statement shall subject me to the same penalties as if I had been duly sworn. Signature: \*Apportioned assessed values were used for parcels with only a portion locted within Lima Water District No. 5

Tax ID	Owner Name	Street or PO Box	Municipality	Zip Code	Assessed Value	Signature	Date
471-54.1	Crisan, Miroslav	2564 Clay St	Lima, NY	14485	\$176,900	NECE	5/4.
461-27.221	Crossway, Lisa	6670 Jenks Rd	Lima, NY	14485	\$155,000		
461-27.221	Crossway, Stephen	6670 Jenks Rd	Lima, NY	14485	\$155,000		
362-17	Crosten, Wendie	7090 W Main Rd	Lima, NY	14485	\$150,450	· · · · · · · · · · · · · · · · · · ·	
362-17	Croston, Robert S III	7090 W Main Rd	Lima, NY	14485	\$150,450		
461-3.3	Crown Atlantic Co LLC	4017 Washington Rd	McMurray, PA	15317	\$163,400		
273-44	CRP Properties LLC	3366 Clover St	Pittsford, NY	14534	\$115,100		
471-19.112	Csapo, Robert J	44 Short Hills Dr	Hilton, NY	14468	\$19,100	Previously Signed	
571-33.1	Culbertson, Betty	7289 Kober Dr	Lima, NY	14485	\$158,800		
571-33.1	Culbertson, Daniel	7289 Kober Dr	Lima, NY	14485	\$158,800	Previously Signed	
581-4.11	Cynthia A Chambery	2700 Pond Rd	Lima, NY	14485	\$25,000		
272-1.11	Dain, Mary P	PO Box 22	Honeoye Falls, NY	14472	\$140,400		
561-11	Dalberth, Dixie	2901 Livonia Center Rd	Lima, NY	14485	\$114,250	a - da	





We, the undersigned, pursuant to the latest completed assessment roll of the Town of Lima, are owners of taxable real property located in the proposed Lima Water District No. 5 owning in the aggregate at least onehalf (1/2) of the assessed valuation of all of the taxable real property of the proposed Town of Lima and also constituting the signatures of resident owners who own taxable real property aggregating at least one-half (1/2) of the assessed valuation of all of the taxable real property of the proposed Lima Water District No. 5 owned by residents.

The boundary of the proposed Lima Water District No. 5 is set forth in the Map, Plan and Report annexed hereto and made a part hereof as Exhibit A, which we, the undersigned, have read, understand and agree to the maximum amount to be expended for the Lima Water District No. 5 is \$31,140,000 with an estimated average cost for each taxable property of \$978 per year, as set forth in Exhibit A.

### STATEMENT OF WITNESS

I, Kar Hill , state as follows: I am over the age of 18 years and I now reside at 2616 Decar Ru in the Town of Lima, County of Livingston and State of New York within the boundaries of the proposed fima Water District No. 5 as set forth in the annexed Exhibit A. Each of the owners of taxable real property located within the boundaries of the proposed Lima Water District No. 5, whose names are subscribed 

Tax ID	Owner Name	Street or PO Box	Municipality	Zip Code	Assessed Value	Signature	Date
561-11	Dalberth, Michael	2901 Livonia Center Rd	Lima, NY	14485	\$114,250		
262-20	Dalton Cemetery	Egan Rd	Honeoye Falis, NY	14472	\$4,500		
371-29.2	D'Amato, Lydia	1999 Clay St	Lima, NY	14485	\$103,850		
571-15	D'Angelo, Carmen	2835 Plank Rd	Lima, NY	14485	\$189,300		
55.20-1-12.1	Daniels, Stacy	6295 South Lima Rd	South Lima, NY	14558	\$68,050	16	
281-14	Daverick Realty Holdings LLC	1467 Bragg St	Lima, NY	14485	\$237,600	Rodat	sta1/23
561-72.2	David, Kevin S	6636 Woodruff Rd	Lima, NY	14485	\$182,500	- 0	
371-22	De Kramer, Don	2010 Doran Rd	Lima, NY	14485	\$110,700		
381-15.21	De Kramer, Don	2010 Doran Rd	Lima, NY	14485	\$41,000		
371-22	De Kramer, Gail	2010 Doran Rd	Lima, NY	14485	\$110,700		
381-15.21	De Kramer, Gail	2010 Doran Rd	Lima, NY	14485	\$41,000		
381-15.22	De Kramer, Lee A	2009 Doran Rd	Lima, NY	14485	\$104,250		
381-15.22	De Kramer, Rita Ann	2009 Doran Rd	Lima, NY	14485	\$104,250		



PETITION TO REQUEST LI ATER DISTRICT NO. 5



To: The Town Board of the Town of Lima

We, the undersigned, pursuant to the latest completed assessment roll of the Town of Lima, are owners of taxable real property located in the proposed Lima Water District No. 5 owning in the aggregate at least onehalf (1/2) of the assessed valuation of all of the taxable real property of the proposed Town of Lima and also constituting the signatures of resident owners who own taxable real property aggregating at least one-half (1/2) of the assessed valuation of all of the taxable real property of the proposed Lima Water District No. 5 owned by residents.

The boundary of the proposed Lima Water District No. 5 is set forth in the Map, Plan and Report annexed hereto and made a part hereof as Exhibit A, which we, the undersigned, have read, understand and agree to the maximum amount to be expended for the Lima Water District No. 5 is \$31,140,000 with an estimated average cost for each taxable property of \$978 per year, as set forth in Exhibit A.

#### STATEMENT OF WITNESS

I, Key 14/1 , state as follows: I am over the age of 18 years and I now reside at 26/10 perce PM in the Town of Lima, County of Livingston and State of New York within the boundaries of the proposed Lima Water District No. 5 as set forth in the annexed Exhibit A. Each of the owners of taxable real property located within the boundaries of the proposed Lima Water District No. 5, whose names are subscribed to this Petition sheet, containing 2 signatures, subscribed his/her name in my presence understand that this statement will be accepted for all purposes as the equivalent of an affidavit and if it contains a materially

Tax ID	Owner Name	Street or PO Box	Municipality	Zip Code	Assessed Value	Signature	Date
561-9.13	Dowe, Georgia	6672 Woodruff Rd	Lima, NY	14485	\$15,000		
561-8.1	Dowe, Georgia L	6672 Woodruff Rd	Lima, NY	14485	\$212,000		
371-14	D'Piazza, James David	PO Box 756	New Port Richey, FL	34656	\$237,700		
371-14	D'Piazza, Marilyn	PO Box 756	New Port Richey, FL	34656	\$237,700	_	
371-19.13	Drake, Brian A	1872 Doran Rd	Lima, NY	14485	\$191,850	Rickh	2/17/2
371-19.13	Drake, Clarissa	1872 Doran Rd	Lima, NY	14485	\$191,850	(Larino Dister	2/17/2
371-42	Duncan, Burt	6271 East Avon-Lima Rd	Avon, NY	14414	\$116,600		
471-14	Duncan, Cassandra A	2700 Clay St	Lima, NY	14485	\$202,100		
371-62.2	Duncan, Dean A	380 Boughton Hill Rd	Honeoye Falls, NY	14472	\$405,000		
381-5	Dusett, Lance	8082 Dusett Ln	Lima, NY	14485	\$61,200		
381-3	Dusett, Lance Kyle	8079 Dusett Ln	Lima, NY	14485	\$94,750		
381-3	Dusett, Ruth A	8079 Dusett Ln	Lima, NY	14485	\$94,750		
461-53.2	Dussault, Matthew	2615 Livonia Center Rd	Lima, NY	14485	\$121,350		



PETITION TO REQUEST 1 IN TER DISTRICT NO. 5



To: The Town Board of the Town of Lima

We, the undersigned, pursuant to the latest completed assessment roll of the Town of Lima, are owners of taxable real property located in the proposed Lima Water District No. 5 owning in the aggregate at least onehalf (1/2) of the assessed valuation of all of the taxable real property of the proposed Town of Lima and also constituting the signatures of resident owners who own taxable real property aggregating at least one-half (1/2) of the assessed valuation of all of the taxable real property of the proposed Lima Water District No. 5 owned by residents.

The boundary of the proposed Lima Water District No. 5 is set forth in the Map, Plan and Report annexed hereto and made a part hereof as Exhibit A, which we, the undersigned, have read, understand and agree to the maximum amount to be expended for the Lima Water District No. 5 is \$31,140,000 with an estimated average cost for each taxable property of \$978 per year, as set forth in Exhibit A.

#### STATEMENT OF WITNESS

I, <u>Hay</u> Hill, state as follows: I am over the age of 18 years and I now reside at <u>21/0</u> <u>Doran</u> <u>Rol</u> in the Town of Lima, County of Livingston and State of New York within the boundaries of the proposed Lima Water District No. 5 as set forth in the annexed Exhibit A. Each of the owners of taxable real property located within the boundaries of the proposed Lima Water District No. 5, whose names are subscribed to this Petition sheet, containing \_\_\_\_\_ signatures, subscribed his/her name in my presence-\_\_ I understand that this statement will be accepted for all purposes as the equivalent of an affidavit and if it contains a materially

false statement shall subject me to the same penalties as if I had been duly sworn. Signature: 4 Date: 4Date: 4Date:

Tax ID	Owner Name	Street or PO Box	Municipality	Zip Code	Assessed Value	Signature	Date
371-45	Goodemote, Kenneth T	7534 East Main Rd	Lima, NY	14485	\$205,000		
471-48.12	Gravensted, Anne	7640 Chase Rd	Lima, NY	14485	\$240,300		
471-48.12	Gravensted, Kenneth	7640 Chase Rd	Lima, NY	14485	\$240,300		
481-13	Gray, H. William	2410 Doran Rd	Lima, NY	14485	\$260,500		
481-24.4	Gray, H. William	2410 Doran Rd	Lima, NY	14485	\$12,500		
471-40.12	Gray, John J	179 Princess Dr	Rochester, NY	14623	\$20,000		
371-16	Greene, Mark R	7930 East Main Rd	Lima, NY	14485	\$187,900		
362-38.2	Greenman, Leah	6698 West Main Rd	Lima, NY	14485	\$149,250		
371-24.125	Grieco, Alicia	144 Cedar Creek Trl	Rochester, NY	14626	\$23,800	Oluan meto	10/12/23
371-24.125	Grieco, John M	144 Cedar Creek Tri	Rochester, NY	14626	\$23,800	Previously Signed	
262-11	Griffin, Phillip J	1370 Dalton Rd	Lima, NY	14485	\$253,800		
471-2	Grout, Rachel	2235 Plank Rd	Lima, NY	14485	\$69,550		
471-2	Grout, Richard	2235 Plank Rd	Lima, NY	14485	\$69,550		

PETITION TO REQUEST LIM ATER DISTRICT NO. 5



To: The Town Board of the Town of Lima

We, the undersigned, pursuant to the latest completed assessment roll of the Town of Lima, are owners of taxable real property located in the proposed Lima Water District No. 5 owning in the aggregate at least onehalf (1/2) of the assessed valuation of all of the taxable real property of the proposed Town of Lima and also constituting the signatures of resident owners who own taxable real property aggregating at least one-half (1/2) of the assessed valuation of all of the taxable real property of the proposed Lima Water District No. 5 owned by residents.

The boundary of the proposed Lima Water District No. 5 is set forth in the Map, Plan and Report annexed hereto and made a part hereof as Exhibit A, which we, the undersigned, have read, understand and agree to the maximum amount to be expended for the Lima Water District No. 5 is \$31,140,000 with an estimated average cost for each taxable property of \$978 per year, as set forth in Exhibit A.

#### STATEMENT OF WITNESS

I, <u>Key</u>, <u>H</u>, state as follows: I am over the age of 18 years and I now reside at <u>26/0 Dora ~</u> R in the Town of Lima, County of Livingston and State of New York within the boundaries of the proposed Lima Water District No. 5 as set forth in the annexed Exhibit A. Each of the owners of taxable real property located within the boundaries of the proposed Lima Water District No. 5, whose names are subscribed to this Petition sheet, containing  $\frac{4}{7}$  signatures, subscribed his/her name in my presence. I understand that this statement will be accepted for all purposes as the equivalent of an affidavit and if it contains a materially false statement shall subject me to the same penalties as if I had been duly sworn. Signature:  $\frac{1}{7}$  Date:  $\frac{10}{7}$  -  $\frac{19}{2}$  -  $\frac{2}{3}$ \*Apportioned assessed values were used for parcels with only a portion locted within Lima Water District No. 5

Tax ID	Owner Name	Street or PO Box	Municipality	Zip Code	Assessed Value	Signature	Date
262-14.2	Harrington, Christin	1479 Dalton Rd	Lima, NY	14485	\$111,850		
262-14.2	Harrington, James B	1479 Dalton Rd	Lima, NY	14485	\$111,850		
362-62	Harris, Harold	6616 Harold Ave	Avon, NY	14414	\$80,350		
571-36.12	Harris, Hillary C	6851 Woodruff Rd	Lima, NY	14485	\$134,600	· · · · · · · · · · · · · · · · · · ·	
381-4	Harris, Jr. (Trustee), Alan F	PO Box 651489	Vero Beach, FL	32965	\$23,800		
362-62	Harris, Robyn	6616 Harold Ave	Avon, NY	14414	\$80,350		
362-67.1	Hartman, Lynda	1882 Heath Markham Rd	Lima, NY	14485	\$59,450	4	
571-13.3	Harvey, Christopher J	2824 Doran Rd	Lima, NY	14485	\$1,000	cbo Stan	2-7-E
581-11.2	Harvey, Christopher J	2824 Doran Rd	Lima, NY	14485	\$109,600	dortan ?	2722
461-27.5	Harvey, George L	2563 Poplar Hill Rd	Lima, NY	14485	\$163,100		
461-27.5	Harvey, Sandra	2563 Poplar Hill Rd	Lima, NY	14485	\$163,100		
571-13.3	Harvey, Sara	2824 Doran Rd	Lima, NY	14485	\$1,000	Sara Harux	2-7-2
581-11.2	Harvey, Sara	2824 Doran Rd	Lima, NY	14485	\$109,600	Aara Harwey	2-7-2
			Page 37 of 101				



ATER DISTRICT NO. 5



2

To: The Town Board of the Town of Lima

We, the undersigned, pursuant to the latest completed assessment roll of the Town of Lima, are owners of taxable real property located in the proposed Lima Water District No. 5 owning in the aggregate at least onehalf (1/2) of the assessed valuation of all of the taxable real property of the proposed Town of Lima and also constituting the signatures of resident owners who own taxable real property aggregating at least one-half (1/2) of the assessed valuation of all of the taxable real property of the proposed Lima Water District No. 5 owned by residents.

The boundary of the proposed Lima Water District No. 5 is set forth in the Map, Plan and Report annexed hereto and made a part hereof as Exhibit A, which we, the undersigned, have read, understand and agree to the maximum amount to be expended for the Lima Water District No. 5 is \$31,140,000 with an estimated average cost for each taxable property of \$978 per year, as set forth in Exhibit A.

#### STATEMENT OF WITNESS

, state as follows: I am over the age of 18 years and I now reside at 26/0 Dore 12 in the Town of Lima, County of Livingston and State of New York within the boundaries of the Lima Water District No. 5 as set forth in the annexed Exhibit A. Each of the owners of taxable real property located within the boundaries of the proposed Lima Water District No. 5, whose names are subscribed to this Petition sheet, containing 1 signatures, subscribed his/her name in my presence 12 nderstand that this statement will be accepted for all purposes as the equivalent of an affidavit and if it contains a materially

false statement shall subject me the same penalties as if I had been duly sworn. Signature: <u>1997</u> \*Apportioned assessed values were used for parcels with only a portion locted within Lima Water District No. 5

· · · · · · · · · · · · · · · · · · ·		1	- <u>p</u> ,				
Tax ID	Owner Name	Street or PO Box	Municipality	Zip Code	Assessed Value	Signature	Date
461-5.119	Helm, Karen	2088 Livonia Center Rd	Lima, NY	14485	\$118,300		
561-28	Hemmerick, Kimberly	6465 South Lima Rd	South Lima, NY	14487	\$74,800	1	
281-15	Hendler, Janeen	1497 Bragg St	Lima, NY	14485	\$198,300		
281-15	Hendler, Peter E	1497 Bragg St	Lima, NY	14485	\$198,300		
471-5.1	Hess, Jason J	2317 Plank Rd	Lima, NY	14485	\$417,200	In the	9/5/23
273-38	Hill, David M	1349 Dalton Rd	Lima, NY	14485	\$87,800	7	
362-1.113	Hill, Debra	1540 Heath Markham Rd	Honeoye Falls, NY	14472	\$104,200		
362-1.115	Hill, Debra I	1555 Heath Markham Rd	Honeoye Falls, NY	14472	\$30,000	· · · · · · · · · · · · · · · · · · ·	
571-38	Hill, George A	4558 Cole Rd	Hemlock, NY	144660	\$12,950		
273-38	Hill, Patricia	1349 Dalton Rd	Lima, NY	14485	\$87,800		
571-38	Hill, Patricia	4558 Cole Rd	Hemlock, NY	144660	\$12,950		
481-22.121	Hill, Raymond	2610 Doran Rd	Lima, NY	14485	\$139,200		
362-1.113	Hill, Robert R	1540 Heath Markham Rd	Honeoye Falls, NY	14472	\$104,200		



ATER DISTRICT NO. 5



To: The Town Board of the Town of Lima

We, the undersigned, pursuant to the latest completed assessment roll of the Town of Lima, are owners of taxable real property located in the proposed Lima Water District No. 5 owning in the aggregate at least onehalf (1/2) of the assessed valuation of all of the taxable real property of the proposed Town of Lima and also constituting the signatures of resident owners who own taxable real property aggregating at least one-half (1/2) of the assessed valuation of all of the taxable real property of the proposed Lima Water District No. 5 owned by residents.

The boundary of the proposed Lima Water District No. 5 is set forth in the Map, Plan and Report annexed hereto and made a part hereof as Exhibit A, which we, the undersigned, have read, understand and agree to the maximum amount to be expended for the Lima Water District No. 5 is \$31,140,000 with an estimated average cost for each taxable property of \$978 per year, as set forth in Exhibit A.

#### STATEMENT OF WITNESS

to this Petition sheet, containing 1 signatures, subscribed his/her name in my presence 10 nderstand that this statement will be accepted for all purposes as the equivalent of an affidavit and if it contains a materially false statement shall subject me to the same penalties as if I had been duly sworn.

Signature:  $\frac{1}{2}$  Date:  $\frac{10}{2}$   $\frac{19}{2}$ \*Apportioned assessed values were used for parcels with only a portion locted within Lima Water District No. 5

Tax ID	Owner Name	Street or PO Box	Municipality	Zip Code	Assessed Value	Signature	Date
272-14.2	Hollenbeck, Richard C	1426 York St	Lima, NY	14485	\$28,000		
272-30.1	Hollenbeck, Richard C	1472 York St	Lima, NY	14485	\$785,900	· ·	
272-26.114	Hollenbeck, Robert	1426 York St	Lima, NY	14485	\$70,000		
272-55	Hollenbeck, Robert	1426 York St	Lima, NY	14485	\$210,800		
272-14.2	Hollenbeck, S. Jean	1426 York St	Lima, NY	14485	\$28,000	1	
581-9.1	Holloway, Gregory J	2803 Doran Rd	Lima, NY	14485	\$108,000	Shepping Holling	2/8/2
581-10.122	Holmes, Michael E	2934 Doran Rd	Lima, NY	14485	\$393,100		
362-72.12	Hotaling, G. Martin	6691 West Main Rd	Lima, NY	14485	\$381,000		
561-62.1	Hotchkiss, Melvin K	1730 West 10th Pl	Yuma, AZ	85364	\$27,000		
471-26	Houben, Keith	2427 Plank Rd	Lima, NY	14485	\$48,700		
471-27	Houben, Keith	2427 Plank Rd	Lima, NY	14485	\$10,800		
471-27	Houben, Kevin	2427 Plank Rd	Lima, NY	14485	\$10,800		
461-27.14	Houk, Heath R	2600 Poplar Hill Rd	Lima, NY	14485	\$290,000		



We, the undersigned, pursuant to the latest completed assessment roll of the Town of Lima, are owners of taxable real property located in the proposed Lima Water District No. 5 owning in the aggregate at least onehalf (1/2) of the assessed valuation of all of the taxable real property of the proposed Town of Lima and also constituting the signatures of resident owners who own taxable real property aggregating at least one-half (1/2) of the assessed valuation of all of the taxable real property of the proposed Lima Water District No. 5 owned by residents.

The boundary of the proposed Lima Water District No. 5 is set forth in the Map, Plan and Report annexed hereto and made a part hereof as Exhibit A, which we, the undersigned, have read, understand and agree to the maximum amount to be expended for the Lima Water District No. 5 is \$31,140,000 with an estimated average cost for each taxable property of \$978 per year, as set forth in Exhibit A.

#### STATEMENT OF WITNESS

I, Key Hill, state as follows: I am over the age of 18 years and I now reside at 200 percer fall in the Town of Lima, County of Livingston and State of New York within the boundaries of the proposed Lima Water District No. 5 as set forth in the annexed Exhibit A. Each of the owners of taxable real property located within the boundaries of the proposed Lima Water District No. 5, whose names are subscribed 

Tax ID	Owner Name	Street or PO Box	Municipality	Zip Code	Assessed Value	Signature	Date
272-1.212	Joseph, Kimberly	7515 Corby Rd	Honeoye Falls, NY	14472	\$186,750		
571-26.2	Jost, Russell W	2890 Plank Rd	Lima, NY	14485	\$267,500		
272-15	Juergens, Alex	1285 York St	Lima, NY	14485	\$140,300		
362-6.1	Junot, George Jr	1728 Dalton Rd	Lima, NY	. 14485	\$95,550		
362-6.1	Junot, Jean	1728 Dalton Rd	Lima, NY	14485	\$95,550		
272-26.12	Karsten, Alexander	7618 Corby Rd	Honeoye Falls, NY	14472	\$145,600		
561-18.12	Kayko, Eileen	6633 Woodruff Rd	Lima, NY	14485	\$15,300		
561-18.12	Kayko, James T	6633 Woodruff Rd	Lima, NY	14485	\$15,300		
561-18.3	Kayko, James T	6633 Woodruff Rd	Lima, NY	14485	\$215,100		
55.20-1-5	Keisling, Alexandra	6267 South Lima Rd	South Lima, NY	14487	\$178,400		
581-16	Keithler, Michelle	2689 Doran Rd	Lima, NY	14485	\$177,400	Mitula	idist
481-41	Kennedy, Linda Shanks	2310 Pond Rd	Lima, NY	14485	\$228,000	<u> </u>	
471-15.11	Kenns Inc	7470 Chase Rd	Lima, NY	14485	\$342,000 ح	Kombel Mar be	10/13/





The boundary of the proposed Lima Water District No. 5 is set forth in the Map, Plan and Report annexed hereto and made a part hereof as Exhibit A, which we, the undersigned, have read, understand and agree to the maximum amount to be expended for the Lima Water District No. 5 is \$31,140,000 with an estimated average cost for each taxable property of \$978 per year, as set forth in Exhibit A.

#### STATEMENT OF WITNESS

I, <u>har</u>, <u>hin</u>, state as follows: I am over the age of 18 years and I now reside at <u>2010</u> in the Town of Lima, County of Livingston and State of New York within the boundaries of the proposed Lima Water District No. 5 as set forth in the annexed Exhibit A. Each of the owners of taxable real property located within the boundaries of the proposed Lima Water District No. 5, whose names are subscribed to this Petition sheet, containing 2 signatures, subscribed his/her name in my presence. 1 understand that this statement will be accepted for all purposes as the equivalent of an affidavit and if it contains a materially

false statement shall subject me to the same penalties as if I had been duly sworn. Signature: <u>January</u> Date: <u>January</u> <u>January</u> \*Apportioned assessed values were used for parcels with only a portion locted within Lima Water District No. 5

Tax ID	Owner Name	Street or PO Box	Municipality	Zip Code	Assessed Value	Signature	Date
471-48.114	Kenns Inc	7470 Chase Rd	Lima, NY	14485	\$633,000	Kentrely Checho	10/13/2
362-61.12	Kenny, Jennifer	1840 Heath Markham Rd	Lima, NY	14485	\$164,000		
481-22.122	Aon : Kenny, Keelin	Sold D <sup>2608</sup> Doran Rd	Lima, NY	14485	\$191,800	pultace	2/8/23
362-61.12	Kenny, Ryan D	1840 Heath Markham Rd	Lima, NY	14485	\$164,000		
571-40.3	Keogan, James M	7089 Woodruff Rd	Lima, NY	14485	\$200,650		
571-40.3	Keogan, Marlo	7089 Woodruff Rd	Lima, NY	14485	\$200,650		
371-32.2	Kime, Jason W	2028 Clay St	Lima, NY	14485	\$103,050		
561-27	King, Harold W	2924 Poplar Hill Rd	Lima, NY	14485	\$178,500		
461-38.2	Kingston, Beth	6363 Cleary Rd	Lima, NY	14485	\$55,050	Previously Signed	ł
461-38.1	Kingston, John B	71 Dooer Ave	Avon, NY	14414	\$45,000	Previously Signed	
461-38.2	Kingston, John B	6363 Cleary Rd	Lima, NY	14485	\$55,050	Previously Signed	
461-2	Kingston, Maureen P	71 Dooer Ave	Avon, NY	14414	\$500	Previously Signed	
561-4.1	Kinsella Thomas E	2714 Poplar Hill Rd	Lima, NY	14485	\$490,000		





The boundary of the proposed Lima Water District No. 5 is set forth in the Map, Plan and Report annexed hereto and made a part hereof as Exhibit A, which we, the undersigned, have read, understand and agree to the maximum amount to be expended for the Lima Water District No. 5 is \$31,140,000 with an estimated average cost for each taxable property of \$978 per year, as set forth in Exhibit A.

#### STATEMENT OF WITNESS

I, <u>*Huy*</u>, <u>Hill</u>, state as follows: I am over the age of 18 years and I now reside at <u>2610</u> <u>Define</u> <u>Ri</u> in the Town of Lima, County of Livingston and State of New York within the boundaries of the proposed/Lima Water District No. 5 as set forth in the annexed Exhibit A. Each of the owners of taxable real property located within the boundaries of the proposed Lima Water District No. 5, whose names are subscribed to this Petition sheet, containing 2\_ signatures, subscribed his/her name in my presence. I understand that this statement will be accepted for all purposes as the equivalent of an affidavit and if it contains a materially

Tax ID	Owner Name	Street or PO Box	Municipality	Zip Code	Assessed Value	Signature	Date
262-6	Kloesz, Lori J	1168 Dalton Rd	Honeoye Falis, NY	14472	\$223,000		
362-28.1	Knop, Barbara G	6870 West Main Rd	Lima, NY	14485	\$415,900		
581-11.3	Knox, Deborah	2804 Doran Rd	Lima, NY	~14485	\$94,200	Deborah Kny	2)16/2
581-11.3	Knox, Dwight A	2804 Doran Rd	Lima, NY	14485	\$94,200	Swight Retries	2/2/2
362-5	Kober, Lindsay	1718 Dalton Rd	Lima, NY	14485	\$131,800	0	
273-1	Koch, Aimee LeFever	1105 Dalton Rd	Honeoye Falls, NY	14472	\$219,425		
461-50	Koch, Andrew J	6503 Cleary Rd	Avon, NY	14414	\$167,200		
273-1	Koch, Scott	1105 Dalton Rd	Honeoye Falls, NY	14472	\$219,425		
461-50	Koch, Stephanie	6503 Cleary Rd	Avon, NY	14414	\$167,200		
371-63	Koczera, Christine E	2175 Michigan Rd	Lima, NY	14485	\$261,600		
461-2	Kostraba, Maura T	71 Dooer Ave	Avon, NY	14414	\$500		
461-38.1	Kostraba, Maura T	71 Dooer Ave	Avon, NY	14414	\$45,000		
273-52	Kraft, Stewart C	1291 Dalton Rd	Lima, NY	14485	\$190,000		





We, the undersigned, pursuant to the latest completed assessment roll of the Town of Lima, are owners of taxable real property located in the proposed Lima Water District No. 5 owning in the aggregate at least onehalf (1/2) of the assessed valuation of all of the taxable real property of the proposed Town of Lima and also constituting the signatures of resident owners who own taxable real property aggregating at least one-half (1/2) of the assessed valuation of all of the taxable real property of the proposed Lima Water District No. 5 owned by residents.

The boundary of the proposed Lima Water District No. 5 is set forth in the Map, Plan and Report annexed hereto and made a part hereof as Exhibit A, which we, the undersigned, have read, understand and agree to the maximum amount to be expended for the Lima Water District No. 5 is \$31,140,000 with an estimated average cost for each taxable property of \$978 per year, as set forth in Exhibit A.

#### STATEMENT OF WITNESS

I, Jul II, state as follows: I am over the age of 18 years and I now reside at 200 Derev Rell in the Town of Lima, County of Livingston and State of New York within the boundaries of the proposed Lima Water District No. 5 as set forth in the annexed Exhibit A. Each of the owners of taxable real property located within the boundaries of the proposed Lima Water District No. 5, whose names are subscribed to this Petition sheet, containing 1 signatures, subscribed his/her name in my presence. I understand that this statement will be accepted for all purposes as the equivalent of an affidavit and if it contains a materially false statement shall subject me to the same penalties as if I had been duly sworn.

Signature: Date: 19 - 23 \*Apportioned assessed values were used for parcels with only a portion locted within Lima Water District No. 5

Tax ID	Owner Name	Street or PO Box	Municipality	Zip Code	Assessed Value	Signature	Date
571-41.22	Lakra, Pushpyar	2881 Plank Rd	Lima, NY	14485	\$72,100		
581-11.11	Lalomia, Kristin G	5740 Middle Rd	Hemlock, NY	14466	\$10,500		
571-17.2	Lamb, Clyde P Jr	2855 Plank Rd	Lima, NY	14485	\$98,400		
571-17.2	Lamb, Dawn	2855 Plank Rd	Lima, NY	14485	\$98,400		
362-42	Landgraff, James F	2095 Poplar Hill Rd	Avon, NY	14414	\$194,950		
362-42	Landgraff, Lynn	2095 Poplar Hill Rd	Avon, NY	14414	\$194,950		
471-37	Langdon, Mari E	2376 Plank Rd	Lima, NY	14485	\$255,200		
55.20-1-10	Lasher, Angela	6291 South Lima Rd	South Lima, NY	14484	\$75,550		
55.20-1-10	Lasher, Stephen H	6291 South Lima Rd	South Lima, NY	14484	\$75,550		
581-9.1	Laurich, Theresa	2803 Doran Rd	Lima, NY	14485	\$108,000	Theres Plaurick	2/8/23
271-72	Laviani, Kathleen W	1180 York St	Honeoye Falis, NY	14472	\$141,200		
461-14.12	Layfield, Anita	2195 Michigan Rd	Lima, NY	14485	\$112,550		
461-14.12	Layfield, Scott R	2195 Michigan Rd	Lima, NY	14485	\$112,550		





The boundary of the proposed Lima Water District No. 5 is set forth in the Map. Plan and Report annexed hereto and made a part hereof as Exhibit A, which we, the undersigned, have read, understand and agree to the maximum amount to be expended for the Lima Water District No. 5 is \$31,140,000 with an estimated average cost for each taxable property of \$978 per year, as set forth in Exhibit A.

#### STATEMENT OF WITNESS

Tax ID	Owner Name	Street or PO Box	Municipality	Zip Code	Assessed Value	Signature	Date
362-56.121	Littlefield, Sue	1863 Heath Markham Rd	Lima, NY	14485	\$116,550		
362-39	Lloyd, Charles N Jr	2097 Poplar Hill Rd	Lima, NY	14485	\$155,000		
362-39	Lloyd, Jillian	2097 Poplar Hill Rd	Lima, NY	14485	\$155,000		
281-13	Lloyd, Juanita L	1457 Bragg St	Lima, NY	14485	\$188,000		
273-51.6	Lloyd, Sharon	7170 Gale Rd	Lima, NY	14485	\$258,300	hui	
481-22.122	Jon Hall	2608 Doran Rd	Lima, NY	14485	\$191,800	AMM	2/8/23
471-39	Log & Timber Structrues, LLC	2776 Pond Rd	Lima, NY	14485	\$8,000	10	
371-2.3	Lombardozzi, Michelle	1610 York St	Lima, NY	14485	\$100,000		
371-2.3	Lombardozzi, Tomy	1610 York St	Lima, NY	14485	\$100,000		
461-14.111	Longhouse, Judith	2194 Michigan Rd	Lima, NY	14485	\$173,350		
461-14.111	Longhouse, Richard G	2194 Michigan Rd	Lima, NY	14485	\$173,350		
262-21.124	Lopuchowycz, Łuke W	6852 Egan Rd	Honeoye Falls, NY	14472	\$108,550		
362-28.211	Loss, Jeanette L	6791 West Main Rd	Lima, NY	14485	\$34,000		



PETITION TO REQUEST LIN

The boundary of the proposed Lima Water District No. 5 is set forth in the Map, Plan and Report annexed hereto and made a part hereof as Exhibit A, which we, the undersigned, have read, understand and agree to the maximum amount to be expended for the Lima Water District No. 5 is \$31,140,000 with an estimated average cost for each taxable property of \$978 per year, as set forth in Exhibit A.

ATER DISTRICT NO. 5

#### STATEMENT OF WITNESS

I, <u>Jan</u> in the Town of Lima, County of Livingston and State of New York within the boundaries of the proposed Lima Water District No. 5 as set forth in the annexed Exhibit A. Each of the owners of taxable real property located within the boundaries of the proposed Lima Water District No. 5, whose names are subscribed 

Tax ID	Owner Name	Street or PO Box	Municipality	Zip Code	Assessed Value	Signature	Date
371-8.13	MacIntyre, Marilyn	7765 East Main Rd	Lima, NY	14485	\$2,000		
471-3	MacIntyre, Robert	2251 Plank Rd	Lima, NY	14485	\$93,950		
362-67.1	Main, Thomas	1882 Heath Markham Rd	Lima, NY	14485	\$59,450		
561-29.2	Malboeuf, Michael C	6429 South Lima Rd	Livonia, NY	14487	\$174,100		
272-11	Mallaber, Kevin C	1588 Bragg St	Lima, NY	14485	\$121,800		
471-40.2	Mallette, Elizabeth	2630 Plank Rd	Lima, NY	14485	\$161,450		
471-40.2	Mallette, Mark P	2630 Plank Rd	Lima, NY	14485	\$161,450		
571-10.112	Manchester, Robert J	7495 Briggs Rd	Lima, NY	14485	\$86,500		
571-10.112	Manchester, Suzanne	7495 Briggs Rd	Lima, NY	14485	\$86,500	-	
481-8.1	Mandell, Matthew G	$5\sqrt{2355 \text{ Doran Rd}}$	Lima, NY	14485	\$157,900	MUMAY	5/21/2
281-21.1	Marcia S. Zornow Revoc. Trust	8059 Gleason Rd	Lima, NY	14485	\$72,000	-	
262-21.21	Markham, Kara K	6884 Egan Rd	Honeoye Falls, NY	14472	\$179,450		
561-60	Marlowe, Joseph R	2739 Garden St	Avon, NY	14414	\$179,800		



We, the undersigned, pursuant to the latest completed assessment roll of the Town of Lima, are owners of taxable real property located in the proposed Lima Water District No. 5 owning in the aggregate at least onehalf (1/2) of the assessed valuation of all of the taxable real property of the proposed Town of Lima and also constituting the signatures of resident owners who own taxable real property aggregating at least one-half (1/2) of the assessed valuation of all of the taxable real property of the proposed Lima Water District No. 5 owned by residents.

The boundary of the proposed Lima Water District No. 5 is set forth in the Map. Plan and Report annexed hereto and made a part hereof as Exhibit A, which we, the undersigned, have read, understand and agree to the maximum amount to be expended for the Lima Water District No. 5 is \$31,140,000 with an estimated average cost for each taxable property of \$978 per year, as set forth in Exhibit A.

#### STATEMENT OF WITNESS

I, <u>Ky</u> <u>if</u> in the Town of Lima, County of Livingston and State of New York within the boundaries of the proposed Lima Water District No. 5 as set forth in the annexed Exhibit A. Each of the owners of taxable real property located within the boundaries of the proposed Lima Water District No. 5, whose names are subscribed to this Petition sheet, containing 👔 signatures, subscribed his/her name in my presence. I understand that this statement will be accepted for all purposes as the equivalent of an affidavit and if it contains a materially

false statement shall subject me to the same penalties as if I had been duly sworn. Signature: \_\_\_\_\_\_\_ Date: \_/0 ~ / 9 - 2 -3 \*Apportioned assessed values were used for parcels with only a portion locted within Lima Water District No. 5

Tax ID	Owner Name	Street or PO Box	Municipality	Zip Code	Assessed Value	Signature	Date
273-54.1	McIntee, Robin	7111 Gale Rd	Lima, NY	14485	\$233,450		
262-13.21	McKenzie, Roger	6933 Egan Rd	Honeoye Falls, NY	14472	\$135,900		
273-54.2	MCM Development, LLC	7111 Gale Rd	Lima, NY	14485	\$252,500		
571-24.2	McMahon, Kevin	4087 East Lake Rd	Livonia, NY	14487	\$136,400		
371-58.1	McMullen, Shelby	1830 Doran Rd	Lima, NY	14485	\$88,500	₽~~	6/02
371-58.1	McMullen, Thomas C	1830 Doran Rd	Lima, NY	14485	\$88,500		
561-58.1	Mehlenbacher, Marc L	2769 Garden St	Avon, NY	14414	\$165,600		
561-61	Mehlenbacher, Nira	821 Thurston Rd	Rochester, NY	14619	\$26,800		
561-61	Mehlenbacher, Scott	821 Thurston Rd	Rochester, NY	14619	\$26,800		
272-7.2	Meisenzahl, Gregory	PO Box 261	Honeoye Falls, NY	14472	\$22,000		
272-7.2	Meisenzahl, Michael J	PO Box 261	Honeoye Falls, NY	14472	\$22,000		
471-17	Mekeel, Bryant C	7421 Chase Rd	Lima, NY	14485	\$242,900	Previously Signed	
362-65.1	Menzie, Mary	PO Box 472	Bloomfield, NY	14469	\$7,000	· · · · · · · · · · · · · · · · · · ·	



PETITION TO REQUEST LIN ATER DISTRICT NO 5



To: The Town Board of the Town of Lima

We, the undersigned, pursuant to the latest completed assessment roll of the Town of Lima, are owners of taxable real property located in the proposed Lima Water District No. 5 owning in the aggregate at least onehalf (1/2) of the assessed valuation of all of the taxable real property of the proposed Town of Lima and also constituting the signatures of resident owners who own taxable real property aggregating at least one-half (1/2) of the assessed valuation of all of the taxable real property of the proposed Lima Water District No. 5 owned by residents.

The boundary of the proposed Lima Water District No. 5 is set forth in the Map, Plan and Report annexed hereto and made a part hereof as Exhibit A, which we, the undersigned, have read, understand and agree to the maximum amount to be expended for the Lima Water District No. 5 is \$31,140,000 with an estimated average cost for each taxable property of \$978 per year, as set forth in Exhibit A.

#### STATEMENT OF WITNESS

I, Kuy JL' JL, state as follows: I am over the age of 18 years and I now reside at 26/0 Down Ry in the Town of Lima, County of Livingston and State of New York within the boundaries of the proposed Lima Water District No. 5 as set forth in the annexed Exhibit A. Each of the owners of taxable real property located within the boundaries of the proposed Lima Water District No. 5, whose names are subscribed to this Petition sheet, containing i signatures, subscribed his/her name in my presence. J understand that this statement will be accepted for all purposes as the equivalent of an affidavit and if it contains a materially

false statement shall subject me to the same penalties as if I had been duly sworn.

Signature: \_\_\_\_\_\_ Date:  $\frac{10 - 19 - 23}{10 - 19 - 23}$ \*Apportioned assessed values were used for parcels with only a portion locted within Lima Water District No. 5

Tax ID	Owner Name	Street or PO Box	Municipality	Zip Code	Assessed Value	Signature	Date
362-1.12	Menzie, Robert G	1555 Heath Markham Rd	Honeoye Falls, NY	14472	\$186,000		
362-30.2	Menzie, Robert G	PO Box 472	Bloomfield, NY	14469	\$2,000		
362-65.1	Menzie, Robert G	PO Box 472	Bloomfield, NY	14469	\$7,000		
55.20-1-18	Michael, Melissa	6365 South Lima Rd	Livonia, NY	14487	\$187,900		
481-17.1	Michalski, Carol	2645 Pond Rd	Lima, NY	14485	\$210,600	Carol Michalste	.3.12.23
481-17.2	Michalski, Kurt E	2605 Pond Rd	Lima, NY	14485	\$225,100	l l	
481-17.1	Michalski, Roland	2645 Pond Rd	Lima, NY	14485	\$210,600	Previously Signed	
272-9	Miftari, Afrim	9652 Bean Hi	Honeoye Falls, NY	14472	\$37,800		
272- <del>9</del>	Miftari, Selvete	9652 Bean Hl	Honeoye Falls, NY	14472	\$37,800		
272-1.222	Mike, Wendy	7525 Corby Rd	Honeoye Falls, NY	14472	\$144,500		
55.20-1-3	Miller, Herbert R Life Use	6259 South Lima Rd	South Lima, NY	14487	\$152,300		
371-32.2	Miller-Kime, Jamie	2028 Clay St	Lima, NY	14485	\$103,050		
561-39.21	Mills, Debra	135 Longview Blvd	Livonia, NY	14487	\$18,900		



ATER DISTRICT NO. 5



To: The Town Board of the Town of Lima

We, the undersigned, pursuant to the latest completed assessment roll of the Town of Lima, are owners of taxable real property located in the proposed Lima Water District No. 5 owning in the aggregate at least onehalf (1/2) of the assessed valuation of all of the taxable real property of the proposed Town of Lima and also constituting the signatures of resident owners who own taxable real property aggregating at least one-half (1/2) of the assessed valuation of all of the taxable real property of the proposed Lima Water District No. 5 owned by residents.

The boundary of the proposed Lima Water District No. 5 is set forth in the Map, Plan and Report annexed hereto and made a part hereof as Exhibit A, which we, the undersigned, have read, understand and agree to the maximum amount to be expended for the Lima Water District No. 5 is \$31,140,000 with an estimated average cost for each taxable property of \$978 per year, as set forth in Exhibit A.

#### STATEMENT OF WITNESS

I, <u>4</u> III, state as follows: I am over the age of 18 years and I now reside at <u>26/0 Percent</u> in the Town of Lima, County of Livingston and State of New York within the boundaries of the proposed Lima Water District No. 5 as set forth in the annexed Exhibit A. Each of the owners of taxable real property located within the boundaries of the proposed Lima Water District No. 5, whose names are subscribed 

Tax ID	Owner Name	Street or PO Box	Municipality	Zip Code	Assessed Value	Signature	Date
561-63.1	O'Connor, Sean	2655 Garden St	Avon, NY	14414	\$150,000		
362-30.13	O'Dea, Daniel F	6957 West Main Rd	Lima, NY	14485	\$108,500		
273-40	O'Grady , James B	1331 Dalton Rd	Lima, NY	14485	\$122,500		
273-40	O'Grady , Sue	1331 Daiton Rd	Lima, NY	14485	\$122,500		
571-24.1	O'Neil, Debra	2934 Plank Rd	Lima, NY	14485	\$99,500		
571-24.1	O'Neil, Thomas F Jr	2934 Plank Rd	Lima, NY	14485	\$99,500		
362-30.11	Orione-Kim, Dayna	6963 West Main Rd	Lima, NY	14485	\$107,500		
362-30.11	Orione-Kim, Yongjoon J	6963 West Main Rd	Lima, NY	14485	\$107,500		
481-22.117	Otterbein, Henrietta	2562 Doran Rd	Lima, NY	14485	\$236,500	Henrista Otal	9/3
581-4.2	Otto, Christine	2680 Pond Rd	Lima, NY	14485	\$91,800		
581-4.2	Otto, Ronald P	2680 Pond Rd	Lima, NY	14485	\$91,800		
262-18	Pagano, Frank A	6913 Egan Rd	Honeoye Falls, NY	14472	\$152,450		
262-18	Pagano, Jacqueline	6913 Egan Rd	Honeoye Falls, NY	14472	\$152,450		





We, the undersigned, pursuant to the latest completed assessment roll of the Town of Lima, are owners of taxable real property located in the proposed Lima Water District No. 5 owning in the aggregate at least onehalf (1/2) of the assessed valuation of all of the taxable real property of the proposed Town of Lima and also constituting the signatures of resident owners who own taxable real property aggregating at least one-half (1/2) of the assessed valuation of all of the taxable real property of the proposed Lima Water District No. 5 owned by residents.

The boundary of the proposed Lima Water District No. 5 is set forth in the Map, Plan and Report annexed hereto and made a part hereof as Exhibit A, which we, the undersigned, have read, understand and agree to the maximum amount to be expended for the Lima Water District No. 5 is \$31,140,000 with an estimated average cost for each taxable property of \$978 per year, as set forth in Exhibit A.

#### STATEMENT OF WITNESS

I, they H. I moves the age of 18 years and I now reside at 26/10 percenter for the Town of Lima, County of Livingston and State of New York within the boundaries of the proposed Lima Water District No. 5 as set forth in the annexed Exhibit A. Each of the owners of taxable real property located within the boundaries of the proposed Lima Water District No. 5, whose names are subscribed to this Petition sheet, containing 🕰 signatures, subscribed his/her name in my presence, I understand that this statement will be accepted for all purposes as the equivalent of an affidavit and if it contains a materially

false statement shall subject me to the same penalties as if I had been duly sworn. Date: 10 - 19 - 23were used for parcels with only a portion locted within Lima Water District No. 5 Signature:

\*Apportioned assessed values

Tax ID	Owner Name	Street or PO Box	Municipality	Zip Code	Assessed Value	Signature	Date
471-11	Parham, Jill	2546 Clay St	Lima, NY	14485	\$117,900		
471-11	Parham, Richard R	2546 Clay St	Lima, NY	14485	\$117,900		
362-11.32	Parker Properties of Lima LLC	PO Box 409	Honeoye Falis, NY	14472	\$189,000		
561-9.3	Parker, Glenn	6700 Woodruff Rd	Lima, NY	14485	\$157,300		
571-34.2	Parker, Glenn A	6700 Woodruff Rd	Lima, NY	14485	\$3,000		
561-9.3	Parker, Jeanne	6700 Woodruff Rd	Lima, NY	14485	\$157,300		
571-34.2	Parker, Jeanne	6700 Woodruff Rd	Lima, NY	14485	\$3,000	4	
371-19.11	Parmelee, Elizabeth J	1886 Doran Rd	Lima, NY	14485	\$319,100	EMATHE	5-25-
461-24	Parnell, Kyle	6679 Jenks Rd	Lima, NY	14485	\$98,000		
362-59	Parslow, Bryan C	2327 Magog Rd	Palmyra, NY	14522	\$40,000		
371-20	Passmore, Shawn	1890 Doran Rd	Lima, NY	14485	\$175,750	Sala	2/18/22
371-20	Passmore, Tiffany M	1890 Doran Rd	Lima, NY	14485	\$175,750	Themas	5.21.
471-12.1	Patterson, Elsie	2664 Clay St	Lima, NY	14485	\$119,000		



TER DISTRICT NO. 5 PETITION TO REQUEST LIM



To: The Town Board of the Town of Lima

We, the undersigned, pursuant to the latest completed assessment roll of the Town of Lima, are owners of taxable real property located in the proposed Lima Water District No. 5 owning in the aggregate at least onehalf (1/2) of the assessed valuation of all of the taxable real property of the proposed Town of Lima and also constituting the signatures of resident owners who own taxable real property aggregating at least one-half (1/2) of the assessed valuation of all of the taxable real property of the proposed Lima Water District No. 5 owned by residents.

The boundary of the proposed Lima Water District No. 5 is set forth in the Map, Plan and Report annexed hereto and made a part hereof as Exhibit A, which we, the undersigned, have read, understand and agree to the maximum amount to be expended for the Lima Water District No. 5 is \$31,140,000 with an estimated average cost for each taxable property of \$978 per year, as set forth in Exhibit A.

#### STATEMENT OF WITNESS

I, <u>HIII</u>, state as follows: I am over the age of 18 years and I now reside at <u>26/0</u> <u>Dercur</u> <u>Ri</u> in the Town of Lima, County of Livingston and State of New York within the boundaries of the proposed Lima Water District No. 5 as set forth in the annexed Exhibit A. Each of the owners of taxable real property located within the boundaries of the proposed Lima Water District No. 5, whose names are subscribed 

Tax ID	Owner Name	Street or PO Box	Municipality	Zip Code	Assessed Value	Signature	Date
272-12.14	Pettee, Eric R	1531 York St	Lima, NY	14485	\$217,050		 
272-12.11	Pettee, James T	388 Monroe St	Honeoye Falls, NY	14472	\$12,000		
272-12.14	Pettee, Korie	1531 York St	Lima, NY	14485	\$217,050		
571-36.2	Pfenninger, Lori	7005 Woodruff Rd	Lima, NY	14485	\$198,000		
381-12	Phelps, Helen	2045 Doran Rd	Lima, NY	14485	\$234,700	Helen a. Phelpes	5/6/2
371-24.11	Phelps, Laurie A	2044 Doran Rd	Lima, NY	14485	\$459,800	for this	5/423
561-49	Pierson-Denny, Amy	6193 South Lima Rd	Livonia, NY	14487	\$135,500		//
571-11.1	Pilato, Robert C	2850 Mccoy Rd	Lima, NY	14485	\$294,800		
273-37	Piles, Maureen	1355 Dalton Rd	Lima, NY	14485	\$226,800		
273-42.33	Pistilli, Mary P	7111 Heath Markham Rd	Lima, NY	14485	\$201,800		
571-8.111	Polfeit, Kelly	2718 Clay St	Lima, NY	14485	\$136,000		
571-8.111	Polfeit, Mark A	2718 Clay St	Lima, NY	14485	\$136,000		
571-9.1	Poprowski, Pam	2778 Clay St	Lima, NY	14485	\$121,300		





We, the undersigned, pursuant to the latest completed assessment roll of the Town of Lima, are owners of taxable real property located in the proposed Lima Water District No. 5 owning in the aggregate at least onehalf (1/2) of the assessed valuation of all of the taxable real property of the proposed Town of Lima and also constituting the signatures of resident owners who own taxable real property aggregating at least one-half (1/2) of the assessed valuation of all of the taxable real property of the proposed Lima Water District No. 5 owned by residents.

The boundary of the proposed Lima Water District No. 5 is set forth in the Map, Plan and Report annexed hereto and made a part hereof as Exhibit A, which we, the undersigned, have read, understand and agree to the maximum amount to be expended for the Lima Water District No. 5 is \$31,140,000 with an estimated average cost for each taxable property of \$978 per year, as set forth in Exhibit A.

#### STATEMENT OF WITNESS

I, Kay Hill, state as follows: I am over the age of 18 years and I now reside at 26/0 Dorran Alin the Town of Lima, County of Livingston and State of New York within the boundaries of the proposed Lima Water District No. 5 as set forth in the annexed Exhibit A. Each of the owners of taxable real property located within the boundaries of the proposed Lima Water District No. 5, whose names are subscribed to this Petition sheet, containing 🔔 signatures, subscribed his/her name in my presence where the this statement will be accepted for all purposes as the equivalent of an affidavit and if it contains a materially

Tax ID	Owner Name	Street or PO Box	Municipality	Zip Code	Assessed Value	Signature	Date
272-21.1	Quinlivan, Heidi	1240 York St	Lima, NY	14485	\$156,350		
272-21.1	Quinlivan, John R	1240 York St	Lima, NY	14485	\$156,350	Previously Signed	
362-8	Rackowski, Jason Michael	1772 Dalton Rd	Lima, NY	14485	\$215,400		
272-7.1	Raforth, Joy	510 Marsh Rd	Pittsford, NY	14534	\$121,350	Previously Signed	
272-7.1	Raforth, Richard L Jr.	510 Marsh Rd	Pittsford, NY	14534	\$121,350		
461-9.2	Ralp R Golemb Living Trust	2340 Livonia Center Rd	Lima, NY	14485	\$104,500		
371-6.1	Randell, Serita	1601 York St	Lima, NY	14485	\$92,550		
461-13	Reagan, Timothy	2269 Michigan Rd	Lima, NY	14485	\$83,100	$\sim$	
481-9	Reakes, Mary	2282 Doran Rd	Lima, NY	14485	\$102,200	$(1\mathbf{P})$	9/3/2
481-9	Reakes, Roger A	2282 Doran Rd	Lima, NY	14485	\$102,200	BA	5/24
571-2.1	Recktenwald Family Trust	1411 Roanne Dr	La Habra, CA	90631	\$92,000		
362-61.112	Recktenwald, Jeffrey E	6615 East Avon Lima Rd	Avon, NY	14414	\$142,500		
362-31	Recktenwald, John	1750 Heath Markham Rd	Lima, NY	14485	\$28,500	·	



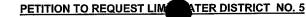
We, the undersigned, pursuant to the latest completed assessment roll of the Town of Lima, are owners of taxable real property located in the proposed Lima Water District No. 5 owning in the aggregate at least onehalf (1/2) of the assessed valuation of all of the taxable real property of the proposed Town of Lima and also constituting the signatures of resident owners who own taxable real property aggregating at least one-half (1/2) of the assessed valuation of all of the taxable real property of the proposed Lima Water District No. 5 owned by residents.

The boundary of the proposed Lima Water District No. 5 is set forth in the Map, Plan and Report annexed hereto and made a part hereof as Exhibit A, which we, the undersigned, have read, understand and agree to the maximum amount to be expended for the Lima Water District No. 5 is \$31,140,000 with an estimated average cost for each taxable property of \$978 per year, as set forth in Exhibit A.

#### STATEMENT OF WITNESS

I, They Hill state as follows: I am over the age of 18 years and I now reside at 26/0 Dorse Min the Town of Lima, County of Livingston and State of New York within the boundaries of the proposed Lima Water District No. 5 as set forth in the annexed Exhibit A. Each of the owners of taxable real property located within the boundaries of the proposed Lima Water District No. 5, whose names are subscribed to this Petition sheet, containing 🧯 signatures, subscribed his/her name in my presencer 🕽 understand that this statement will be accepted for all purposes as the equivalent of an affidavit and if it contains a materially

Tax ID	Owner Name	Street or PO Box	Municipality	Zip Code	Assessed Value	Signature	Date
471-38.1	Ritzler, Alan T	7297 Jenks Rd	Lima, NY	14485	\$176,500		
571-36.14	Robertson, Jean	6975 Woodruff Rd	Lima, NY	14485	\$214,100		
571-36.15	Robertson, Jean	6975 Woodruff Rd	Lima, NY	14485	\$7,000		
571-36.15	Robertson, Stephen J	6975 Woodruff Rd	Lima, NY	14485	\$7,000		
561-9.212	Robison, Debra	6674 Woodruff Rd	Lima, NY	14485	\$157,450		·
561-9.212	Robison, Michael L	6674 Woodruff Rd	Lima, NY	14485	\$157,450		
481-39	Rochester Touristen Verein Inc	2375 Pond Rd	Lima, NY	14485	\$379,800	Previously Signed	
371-18.1	Rodriguez, Everardo A	7926 E Main Rd	Lima, NY	14484	\$169,500		
371-19.192	Rodriguez, Everardo A	7926 E Main Rd	Lima, NY	14485	\$5,000		
371-8.11	Rogers, Gerald	7733 East Main Rd	Lima, NY	14485	\$131,000		
471-50.1	Rogers, Lorena M	2380 Michigan Rd	Lima, NY	14485	\$23,200		
371-8.11	Rogers, Michelle	7733 East Main Rd	Lima, NY	14485	\$131,000	Whahill grass	10/14/23
471-50.1	Rogers, William	2380 Michigan Rd	Lima, NY	14485	\$23,200	, , , , , , , , , , , , , , , , , , ,	





The boundary of the proposed Lima Water District No. 5 is set forth in the Map, Plan and Report annexed hereto and made a part hereof as Exhibit A, which we, the undersigned, have read, understand and agree to the maximum amount to be expended for the Lima Water District No. 5 is \$31,140,000 with an estimated average cost for each taxable property of \$978 per year, as set forth in Exhibit A.

#### STATEMENT OF WITNESS

I, Kay H/11, state as follows: I am over the age of 18 years and I now reside at 2616 page Pd in the Town of Lima, County of Livingston and State of New York within the boundaries of the proposed Lima Water District No. 5 as set forth in the annexed Exhibit A. Each of the owners of taxable real property located within the boundaries of the proposed Lima Water District No. 5, whose names are subscribed to this Petition sheet, containing 2 signatures, subscribed his/her name in my presence munderstand that this statement will be accepted for all purposes as the equivalent of an affidavit and if it contains a materially false statement shall subject ments the same penalties as if I had been duly sworn.

Signature: \_\_\_\_\_\_ Date: <u>/6 ~ /9 - 2</u> \*Apportioned assessed values were used for parcels with only a portion locted within Lima Water District No. 5

Tax ID	Owner Name	Street or PO Box	Municipality	Zip Code	Assessed Value	Signature	Date
561-7.2	Romanowski, Carol J	2832 Livonia Center Rd	Lima, NY	14485	\$378,300	Previously Signed	
561-17	Rose, Devin C	6648 Woodruff Rd	Lima, NY	14485	\$139,200		
371-19.12	Roth, George W	1880 Doran Rd	Lima, NY	14485	\$126,000	Suzeh Reth	2/1/23
371-19.12	Roth, Luanne	1880 Doran Rd	Lima, NY	14485	\$126,000	Juane Loph	2/1/23
273-30	Russell, Stacy	7105 Gale Rd	Lima, NY	14485	\$204,100		ļ.
561-12	Ryan, Donna	2891 Livonia Center Rd	Lima, NY	14485	\$148,550		
561-12	Ryan, Timothy J	2891 Livonia Center Rd	Lima, NY	14485	\$148,550		
362-1.117	Sabourin, Katie	1564 Heath Markham Rd	Honeoye Falls, NY	14472	\$155,000		
362-1.117	Sabourin, Raymond	1564 Heath Markham Rd	Honeoye Falls, NY	14472	\$155,000		
362-10	Salerno, Edmund P Jr.	1830 Dalton Rd	Lima, NY	14485	\$199,800		
571-32	Saunders, Christopher	4777 Reservior Rd	Geneseo, NY	14454	\$163,600		
273-41	Sayer, Robert K	1329 Dalton Rd	Lima, NY	14485	\$128,250		
273-41	Sayer, Sally	1329 Dalton Rd	Lima, NY	14485	\$128,250		



ATER DISTRICT NO. 5



To: The Town Board of the Town of Lima

We, the undersigned, pursuant to the latest completed assessment roll of the Town of Lima, are owners of taxable real property located in the proposed Lima Water District No. 5 owning in the aggregate at least onehalf (1/2) of the assessed valuation of all of the taxable real property of the proposed Town of Lima and also constituting the signatures of resident owners who own taxable real property aggregating at least one-half (1/2) of the assessed valuation of all of the taxable real property of the proposed Lima Water District No. 5 owned by residents.

The boundary of the proposed Lima Water District No. 5 is set forth in the Map, Plan and Report annexed hereto and made a part hereof as Exhibit A, which we, the undersigned, have read, understand and agree to the maximum amount to be expended for the Lima Water District No. 5 is \$31,140,000 with an estimated average cost for each taxable property of \$978 per year, as set forth in Exhibit A.

#### STATEMENT OF WITNESS

I, <u>Kay</u> in the Town of Lima, County of Livingston and State of New York within the boundaries of the proposed Lima Water District No. 5 as set forth in the annexed Exhibit A. Each of the owners of taxable real property located within the boundaries of the proposed Lima Water District No. 5, whose names are subscribed to this Petition sheet, containing 2, signatures, subscribed his/her name in my presence understand that this statement will be accepted for all purposes as the equivalent of an affidavit and if it contains a materially

false statement shall subject me to the same penalties as if I had been duly sworn. Signature: \*Apportioned assessed values were used for parcels with only a portion locted within Lima Water District No. 5

Tax ID	Owner Name	Street or PO Box	Municipality	Zip Code	Assessed Value	Signature	Date
481-24.1	Shanks, Barrita	2191 Pond Rd	Lima, NY	14485	\$88,000		
481-16.12	Shanks, David W	2450 Pond Rd	Lima, NY	14485	\$229,100		
481-16.2	Shanks, Deborah L	2560 Pond Rd	Lima, NY	14485	\$210,800		
481-16.11	Shanks, Edna P	2500 Pond Rd	Lima, NY	14485	\$171,000		
381-16.12	Shanks, James E	2243 Pond Rd	Lima, NY	14485	\$226,200	Jan So	3423
381-16.12	Shanks, Jamie	2243 Pond Rd	Lima, NY	14485	\$226,200	Ochuk	36,20
381-16.2	Shanks, Jeffery A	2191 Pond Rd	Lima, NY	14485	\$259,800 6	/ 611 0	
481-24.1	Shanks, Jeffrey	2191 Pond Rd	Lima, NY	14485	\$88,000		
381-16.11	Shanks, Jeffrey A	2191 Pond Rd	Lima, NY	14485	\$305,000		
481-16.11	Shanks, Lee	2500 Pond Rd	Lima, NY	14485	\$171,000		
481-40	Shanks, Scott Thomas	4928 Blank Rd	Hemlock, NY	14466	\$2,000		
461-5.112	Shelley, Brian	2059 Livonia Center Rd	Lima, NY	14485	\$20,000		
461-5.113	Shelley, Brian A	2059 Livonia Center Rd	Lima, NY	14485	\$193,050		

We, the undersigned, pursuant to the latest completed assessment roll of the Town of Lima, are owners of taxable real property located in the proposed Lima Water District No. 5 owning in the aggregate at least onehalf (1/2) of the assessed valuation of all of the taxable real property of the proposed Town of Lima and also constituting the signatures of resident owners who own taxable real property aggregating at least one-half (1/2) of the assessed valuation of all of the taxable real property of the proposed Lima Water District No. 5 owned by residents.

The boundary of the proposed Lima Water District No. 5 is set forth in the Map, Plan and Report annexed hereto and made a part hereof as Exhibit A, which we, the undersigned, have read, understand and agree to the maximum amount to be expended for the Lima Water District No. 5 is \$31,140,000 with an estimated average cost for each taxable property of \$978 per year, as set forth in Exhibit A.

#### STATEMENT OF WITNESS

I, <u>for p</u>, <u>for p</u>,

Tax ID	Owner Name	Street or PO Box	Municipality	Zip Code	Assessed Value	Signature	Date
461-5.113	Shelley, Donna	2059 Livonia Center Rd	Lima, NY	14485	\$193,050		
481-10.11	Simpson, Kim	2360 Doran Rd	Lima, NY	14485	\$200,000	dur ninp~	10-14-22
481-10.11	Simpson, Tom	2360 Doran Rd	Lima, NY	14485	\$200,000	Previously Signed	
273-27.119	Slocum, Myrna A	. 7200 Gale Rd	Lima, NY	14485	\$2,000	I cate lamon	4-11-27
273-28.1	Slocum, Myrna B	7200 Gale Rd	Lima, NY	14485	\$1,300	Previously Signed	·
273-27.119 *	Slocum, Robert	7200 Gale Rd	Lima, NY	14485	\$2,000	Just Jaca	4-16-2
362-75	Smith, Catherine	2272 Michigan Rd	Lima, NY	14485	\$154,200		
461-12.11	Smith, Catherine	2272 Michigan Rd	Lima, NY	14485	\$2,000		
461-57.111	Smith, Catherine	2272 Michigan Rd	Lima, NY	14485	\$10,000		
381-14.2	Smith, Eric D	1823 Doran Rd	Lima, NY	14485	\$100,500	Surstund	2/17/20
362-75	Smith, Guye R	2272 Michigan Rd	Lima, NY	14485	\$154,200		
461-12.11	Smith, Guye R	2272 Michigan Rd	Lima, NY	14485	\$2,000		
461-57.111	Smith, Guye R	2272 Michigan Rd	Lima, NY	14485	\$10,000		





We, the undersigned, pursuant to the latest completed assessment roll of the Town of Lima, are owners of taxable real property located in the proposed Lima Water District No. 5 owning in the aggregate at least onehalf (1/2) of the assessed valuation of all of the taxable real property of the proposed Town of Lima and also constituting the signatures of resident owners who own taxable real property aggregating at least one-half (1/2) of the assessed valuation of all of the taxable real property of the proposed Lima Water District No. 5 owned by residents.

The boundary of the proposed Lima Water District No. 5 is set forth in the Map, Plan and Report annexed hereto and made a part hereof as Exhibit A, which we, the undersigned, have read, understand and agree to the maximum amount to be expended for the Lima Water District No. 5 is \$31,140,000 with an estimated average cost for each taxable property of \$978 per year, as set forth in Exhibit A.

#### STATEMENT OF WITNESS

I, 100 H, 11 , state as follows: I am over the age of 18 years and I now reside at 26/0 Doraw Win the Town of Lima, County of Livingston and State of New York within the boundaries of the proposed Lima Water District No. 5 as set forth in the annexed Exhibit A. Each of the owners of taxable real property located within the boundaries of the proposed Lima Water District No. 5, whose names are subscribed to this Petition sheet, containing 2 signatures, subscribed his/her name in my presence? I understand that this statement will be accepted for all purposes as the equivalent of an affidavit and if it contains a materially

false statement shall subject the to the same penalties as if I had been duly swom. Signature: <u>16 - 19 - 23</u> \*Apportioned assessed values were used for parcels with only a portion locted within Lima Water District No. 5

Tax ID	Owner Name	Street or PO Box	Municipality	Zip Code	Assessed Value	Signature	Date
481-3.24	Spezzano, Roberta	2267 Doran Rd	Lima, NY	14485	\$207,650		
561-55	Spillers, Gregory	1638 Pine Hill Dr	Melbourne, FL	32935	\$79,950	-	
561-55	Spillers, Margaret	1638 Pine Hill Dr	Melbourne, FL	32935	\$79,950		
273-43	Squires, Timothy	7131 Heath Markham Rd	Lima, NY	14485	\$184,500		
571-27.11	Steerman, Christine M	2878 Plank	Lima, NY	14485	\$251,000	Previously Signed	
481-3.23	Stein, Ileana	2269 Doran Rd	Lima, NY	14485	\$160,600	fluft /	2/14/23
481-3.23	Stein, Steven A	2269 Doran Rd	Lima, NY	14485	\$160,600	Atteven Stern	2/14/23
273-33.1	Steotzel, Linda	7175 Gale Rd	Lima, NY	14485	\$143,000		
481-4	Stephens, Adam	8052 Gleason Rd	Lima, NY	14485	\$213,600		
481-4	Stephens, Sara J	8052 Gleason Rd	Lima, NY	14485	\$213,600		
55.20-1-6	Stevens, Loyd	6271 South Lima Rd	South Lima, NY	14487	\$145,600		
371-19.14	Stevens, Margaret	1860 Doran Rd	Lima, NY	14485	\$149,700		
371-19.14	Stevens, Ronald R	1860 Doran Rd	Lima, NY	14485	\$149,700		



PETITION TO REQUEST LIN

The boundary of the proposed Lima Water District No. 5 is set forth in the Map, Plan and Report annexed hereto and made a part hereof as <u>Exhibit A</u>, which we, the undersigned, have read, understand and agree to the maximum amount to be expended for the Lima Water District No. 5 is **\$31,140,000** with an estimated average cost for each taxable property of **\$978** per year, as set forth in <u>Exhibit A</u>.

ATER DISTRICT NO. 5

#### STATEMENT OF WITNESS

, state as follows: I am over the age of 18 years and I now reside at 26/0 Peran Righthe Town of Lima, County of Livingston and State of New York within the boundaries of the Lima Water District No. 5 as set forth in the annexed Exhibit A. Each of the owners of taxable real property located within the boundaries of the proposed Lima Water District No. 5, whose names are subscribed proposéd L to this Petition sheet, containing \_\_\_\_\_\_ signatures, subscribed his/her name in my preserve. I understand that this statement will be accepted for all purposes as the equivalent of an affidavit and if it contains a materially

false statement shall subject me to the same penalties as if I had been duly swom. Signature: 33 Date:  $10^{-}/9 - 23$ 

\*Apportioned assessed values were used for parcels with only a portion locted within Lima Water District No. 5

Tax ID	Owner Name	Street or PO Box	Municipality	Zip Code	Assessed Value	Signature	Date
471-51	Stevenson, Blake	7670 Chase Rd	Lima, NY	14485	\$187,500		
471-51	Stevenson, Sofia	7670 Chase Rd	Lima, NY	14485	\$187,500		
481-20	Stock, Nikolas W	2607 Doran Rd	Lima, NY	14485	\$181,100	Mes a Stah	2-11-23
273-31	Stoffel, Lewis E	7159 Gale Rd	Lima, NY	14485	\$215,200		
571-36.13	Stratton, April	6897 Woodruff Rd	Lima, NY	14485	\$161,550		
571-36.13	Stratton, Michael A	6897 Woodruff Rd	Lima, NY	14485	\$161,550		
471-35	Stratton, Norman	2320 Plank Rd	Lima, NY	14485	\$134,000	Previously Signed	
272-13	Stryker, Jason P	1423 York St	Lima, NY	14485	\$236,700		
471-33.12	Sullivan, Jr, Roy	2290 Plank Rd	Lima, NY	14485	\$108,900		
471-33.12	Sullivan, Melissa	2290 Plank Rd	Lima, NY	14485	\$108,900		
461-27.214	Swaisgood, Kimberly	6658 Jenks Rd	Lima, NY	14485	\$129,650		
461-27.214	Swaisgood, Robert	6658 Jenks Rd	Lima, NY	14485	\$129,650		
561-22.119	Swan Property Holdings, LLC	1823 Lakeville Rd	Avon, NY		\$25,000		



TER DISTRICT NO. 5



We, the undersigned, pursuant to the latest completed assessment roll of the Town of Lima, are owners of taxable real property located in the proposed Lima Water District No. 5 owning in the aggregate at least onehalf (1/2) of the assessed valuation of all of the taxable real property of the proposed Town of Lima and also constituting the signatures of resident owners who own taxable real property aggregating at least one-half (1/2) of the assessed valuation of all of the taxable real property of the proposed Lima Water District No. 5 owned by residents.

The boundary of the proposed Lima Water District No. 5 is set forth in the Map, Plan and Report annexed hereto and made a part hereof as Exhibit A, which we, the undersigned, have read, understand and agree to the maximum amount to be expended for the Lima Water District No. 5 is \$31,140,000 with an estimated average cost for each taxable property of \$978 per year, as set forth in Exhibit A.

#### STATEMENT OF WITNESS

I, <u>hat</u> <u>hi</u>, <u>hat</u>, <u>hi</u>, <u>h</u>

Tax ID	Owner Name	Street or PO Box	Municipality	Zip Code	Assessed Value		Signature	Date
371-8.2	Tenny, Marietta	7713 East Main Rd	Lima, NY	14485	\$113,800	Ma	utalla Tenny	10/14/23
371-8.2	Tenny, Robert E	7713 East Main Rd	Lima, NY	14485	\$113,800			
561-18.2	Tewksbury, Dwight	6629 Woodruff Rd	Lima, NY	14485	\$139,700			
561-18.2	Tewksbury, Elsie	6629 Woodruff Rd	Lima, NY	14485	\$139,700			
362-28.22	The Village of Lima	7329 East Main Sts	Lima, NY	14485	\$307,200			
471-48.113	Thompson, Duane A	2630 Clay St	Lima, NY	14485	\$124,300			
471-48.113	Thompson, Marie	2630 Clay St	Lima, NY	14485	\$124,300			
362-26	Titus, Eric	2276 Michigan Rd	Lima, NY	14485	\$178,600			
362-26	Titus, Eric	2276 Michigan Rd	Lima, NY	14485	\$178,600			
273-42.5	Toland, James D	7130 Heath Markham Rd	Lima, NY	14485	\$97,750			
273-42.5	Toland, Robyn	7130 Heath Markham Rd	Lima, NY	14485	\$97,750			
362-11.33	Tondryk, Anthony	7783 Martin Rd	Lima, NY	14485	\$82,200			
273-51.7	Tooley, Curtis A	7176 Gale Rd	Lima, NY	14485	\$122,100			



We, the undersigned, pursuant to the latest completed assessment roll of the Town of Lima, are owners of taxable real property located in the proposed Lima Water District No. 5 owning in the aggregate at least onehalf (1/2) of the assessed valuation of all of the taxable real property of the proposed Town of Lima and also constituting the signatures of resident owners who own taxable real property aggregating at least one-half (1/2) of the assessed valuation of all of the taxable real property of the proposed Lima Water District No. 5 owned by residents.

The boundary of the proposed Lima Water District No. 5 is set forth in the Map, Plan and Report annexed hereto and made a part hereof as Exhibit A, which we, the undersigned, have read, understand and agree to the maximum amount to be expended for the Lima Water District No. 5 is \$31,140,000 with an estimated average cost for each taxable property of \$978 per year, as set forth in Exhibit A.

#### STATEMENT OF WITNESS

I, <u>May</u> <u>July</u>, state as follows: I am over the age of 18 years and I now reside at <u>26/8</u> <u>Birl</u> the Town of Lima, County of Livingston and State of New York within the boundaries of the proposed Lima Water District No. 5 as set forth in the annexed Exhibit A. Each of the owners of taxable real property located within the boundaries of the proposed Lima Water District No. 5, whose names are subscribed to this Petition sheet, containing signatures, subscribed his/her name in my presence) understand that this statement will be accepted for all proposed link while boundaries of the pro

Tax ID	Owner Name	Street or PO Box	Municipality	Zip Code	Assessed Value	Signature	Date
273-51.7	Tooley, Susan	7176 Gale Rd	Lima, NY	14485	\$122,100		
581-6.2	Torpey, Andrew J	2776 Pond Rd	Lima, NY	14485	\$503,100	ann	2-11-20
481-18	Torpey, Linda	2600 Pond Rd	Lima, NY	14485	\$118,700	Lindam, Torpey	2/19/23
481-18	Torpey, Richard L	2600 Pond Rd	Lima, NY	14485	\$118,700	Brennia L. Terphy	4/9/23
481-7.3	Towner, Daniel M	2389 Doran Rd	Lima, NY	14485	\$220,050	01	5/1/23
481-7.3	Towner, Jaimie	2389 Doran Rd	Lima, NY	14485	\$220,050		5/4/27
273-9.112	Travers, Craig R	1149 Dalton Rd	Honeoye Falls, NY	14472	\$135,000		
273-9.112	Travers, Therese	1149 Dalton Rd	Honeoye Falls, NY	14472	\$135,000		
362-63	Tremer, Karen	6601 East Avon-Lima Rd	Avon, NY	14414	\$103,300		
362-63	Tremer, Thomas M	6601 East Avon-Lima Rd	Avon, NY	14414	\$103,300		
481-25	Trezise, Kenneth D	2607 Clay St	Lima, NY	14485	\$142,900		
481-25	Trezise, Leslie	2607 Clay St	Lima, NY	14485	\$142,900		
273-42.21	Tubbs, Anne	7160 Heath-Markham Rd	Lima, NY	14485	\$380,500		

TER DISTRICT NO. 5

#### To: The Town Board of the Town of Lima

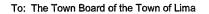
We, the undersigned, pursuant to the latest completed assessment roll of the Town of Lima, are owners of taxable real property located in the proposed Lima Water District No. 5 owning in the aggregate at least onehalf (1/2) of the assessed valuation of all of the taxable real property of the proposed Town of Lima and also constituting the signatures of resident owners who own taxable real property aggregating at least one-half (1/2) of the assessed valuation of all of the taxable real property of the proposed Lima Water District No. 5 owned by residents.

The boundary of the proposed Lima Water District No. 5 is set forth in the Map, Plan and Report annexed hereto and made a part hereof as Exhibit A, which we, the undersigned, have read, understand and agree to the maximum amount to be expended for the Lima Water District No. 5 is \$31,140,000 with an estimated average cost for each taxable property of \$978 per year, as set forth in Exhibit A.

#### STATEMENT OF WITNESS

I, <u>Jaco</u>, <u>Juli</u>, state as follows: I am over the age of 18 years and I now reside at <u>26 /b</u> <u>Parameter</u> the Town of Lima, County of Livingston and State of New York within the boundaries of the proposed Lima Water District No. 5 as set forth in the annexed Exhibit A. Each of the owners of taxable real property located within the boundaries of the proposed Lima Water District No. 5, whose names are subscribed to this Petition sheet, containing 1 signatures, subscribed his/her name in my presence ready inderstand that this statement will be accepted for all purposes as the equivalent of an affidavit and if it contains a materially

Tax ID	Owner Name	Street or PO Box	Municipality	Zip Code	Assessed Value	Signature	Date
273-42.21	Tubbs, Scott E	7160 Heath-Markham Rd	Lima, NY	14485	\$380,500		
561-22.115	Tuntemeke-Clements, Karen	2932 Poplar Hill Rd	Lima, NY	14485	\$205,200		
272-56.111	Tuttobene, Paul L Jr.	29 Stonefield Ct	Honeoye Falls, NY	14472	\$4,000		
272-20.2	Ullock, Craig	7650 Corby Rd	Honeoye Falls, NY	14472	\$149,950		
281-21.2	Underhill, Barbara	1266 Bragg St	Lima, NY	14485	\$124,450		
281-21.2	Underhill, Jerry W	1266 Bragg St	Lima, NY	14485	\$124,450		
371-35.111	Upstate Properties, LLC	7574 East Main Rd	Lima, NY	14485	\$1,085,000		
571-23.2	Uzialko, Michael D	2964 Plank Rd	Lima, NY	14485	\$86,300	muhl & gh	10/14/2
571-23.2	Uzialko, Patricia	2964 Plank Rd	Lima, NY	14485	\$86,300	Previously Signed	
362-40	Vail, Molly	2120 Poplar Hill Rd	Avon, NY	14414	\$111,000		
362-40	Vail, William R	2120 Poplar Hill Rd	Avon, NY	14414	\$111,000		
461-5.22	Van Vliet, Marie	2051 Livonia Center Rd	Lima, NY	14485	\$157,750		
461-5.22	Van Vliet, Richie E	2051 Livonia Center Rd	Lima, NY	14485	\$157,750		



The boundary of the proposed Lima Water District No. 5 is set forth in the Map, Plan and Report annexed hereto and made a part hereof as Exhibit A, which we, the undersigned, have read, understand and agree to the maximum amount to be expended for the Lima Water District No. 5 is \$31,140,000 with an estimated average cost for each taxable property of \$978 per year, as set forth in Exhibit A.

#### STATEMENT OF WITNESS

I, Kan I, Kate as follows: I am over the age of 18 years and I now reside at 26/0 Dores Ref in the Town of Lima, County of Livingston and State of New York within the boundaries of the proposed Lima Water District No. 5 as set forth in the annexed Exhibit A. Each of the owners of taxable real property located within the boundaries of the proposed Lima Water District No. 5, whose names are subscribed to this Petition sheet, containing 4 signatures, subscribed his/her name in my presence. Junderstand that this statement will be accepted for all purposes as the equivalent of an affidavit and if it contains a materially false statement shall subject me to the same penalties as if I had been duly sworn.

Signature: <u>Signature:</u> <u>Signat</u>

Tax ID	Owner Name	Street or PO Box	Municipality	Zip Code	Assessed Value	Signature	Date
471-10	VanDeWalker, Shawnee	7487 Chase Rd	Lima, NY	14485	\$79,500		
471-47	Vanson, Cheryl	7356 Doran Ln	Lima, NY	14485	\$22,800		
362-7	Vella, Theresa	1800 Dalton Rd	Lima, NY	14485	\$110,950		
481-22.114	Villa, Gary	7980 Chase Rd	Lima, NY	14485	\$136,150	Can Villa	5.2.2
481-22.114	Villa, Rita	7980 Chase Rd	Lima, NY	14485	\$136,150	Retable	5.2.23
362-34.1	Village of Lima	7329 East Main St	Lima, NY	14485	\$77,700		
371-17.1	Vonglis, Andrew	1820 Doran Rd	Lima, NY	14485	\$121,000	ander P UNA	5-71.8
371-17.1	Vonglis, Tammy	1820 Doran Rd	Lima, NY	14485	\$121,000	Koningsonalis	5.21.2
481-19.2	Wagner, David Life use	2651 Doran Rd	Lima, NY	14485	\$86,950	Previously Signed	
481-19.2	Wagner, Linda	2651 Doran Rd	Lima, NY	14485	\$86,950		
461-27.3	Wahlers, Donna A	6648 Jenks Rd	Lima, NY	14485	\$165,450	·	
461-27.3	Wahlers, Kenneth	6648 Jenks Rd	Lima, NY	14485	\$165,450		
461-26	Wallace, Melissa	6642 Jenks Rd	Lima, NY	14485	\$93,250		



PETITION TO REQUEST LIN TER DISTRICT NO. 5



To: The Town Board of the Town of Lima

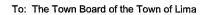
We, the undersigned, pursuant to the latest completed assessment roll of the Town of Lima, are owners of taxable real property located in the proposed Lima Water District No. 5 owning in the aggregate at least onehalf (1/2) of the assessed valuation of all of the taxable real property of the proposed Town of Lima and also constituting the signatures of resident owners who own taxable real property aggregating at least one-half (1/2) of the assessed valuation of all of the taxable real property of the proposed Lima Water District No. 5 owned by residents.

The boundary of the proposed Lima Water District No. 5 is set forth in the Map, Plan and Report annexed hereto and made a part hereof as Exhibit A, which we, the undersigned, have read, understand and agree to the maximum amount to be expended for the Lima Water District No. 5 is \$31,140,000 with an estimated average cost for each taxable property of \$978 per year, as set forth in Exhibit A.

#### STATEMENT OF WITNESS

I, <u>Hay</u> HIII, state as follows: I am over the age of 18 years and I now reside at <u>26 /6</u> Derver Fin<sup>4</sup> the Town of Lima, County of Livingston and State of New York within the boundaries of the proposed Lima Water District No. 5 as set forth in the annexed Exhibit A. Each of the owners of taxable real property located within the boundaries of the proposed Lima Water District No. 5, whose names are subscribed to this Petition sheet, containing 🧟 signatures, subscribed his/her name in my presence. Lunderstand that this statement will be accepted for all purposes as the equivalent of an affidavit and if it contains a materially

Tax ID	Owner Name	Street or PO Box	Municipality	Zip Code	Assessed Value	Signature	Date
471-4	Will, Marcella	2295 Plank Rd	Lima, NY	14485	\$76,500		
471-4	Will, Scott L	2295 Plank Rd	Lima, NY	14485	\$76,500	Previously Signed	
561-65.1	Williamee-Lynch, Tina M	2790 Poplar Hill Rd	Lima, NY	14485	\$236,600		
481-24.3	Wilson, James D	7877 Chase Rd	Lima, NY	14485	\$150,000		
481-24.3	Wilson, Suzan	7877 Chase Rd	Lima, NY	14485	\$150,000		
362-56.2	Winans, Nancy	1869 Heath Markham Rd	Lima, NY	14485	\$151,000	Nancy lehenares	5-19-23
362-56.2	Winans, Robert K	1869 Heath Markham Rd	Lima, NY	14485	\$151,000	Rovery Winans	2/4/2
371-60.12	Winseman, Manda	7803 East Main Rd	Lima, NY	14485	\$265,450		7.4
371-60.12	Winseman, Scott G	7803 East Main Rd	Lima, NY	14485	\$265,450	•	
581-14.221	Wirth, Bethanne	2771 Clay St	Lima, NY	14485	\$190,250		
581-14.221	Wirth, Paul J	2771 Clay St	Lima, NY	14485	\$190,250	, <u>,</u> ,	
581-3.2	Withers, Karl	111 Cuddy Ct	Webster, NY	14580	\$66,000	Kul alaba	14/14/20
571-21	Witter, Andrea	2980 Plank Rd	Lima, NY	14485	\$281,100	<u> </u>	



The boundary of the proposed Lima Water District No. 5 is set forth in the Map, Plan and Report annexed hereto and made a part hereof as Exhibit A, which we, the undersigned, have read, understand and agree to the maximum amount to be expended for the Lima Water District No. 5 is \$31,140.000 with an estimated average cost for each taxable property of \$978 per year, as set forth in Exhibit A.

#### STATEMENT OF WITNESS

Tax ID	Owner Name	Street or PO Box	Municipality	Zip Code	Assessed Value	Signature	Date	
571-21	Witter, Ryan K	2980 Plank Rd	Lima, NY	14485	\$281,100			
262-19	Woddcock, Victoria	6909 Egan Rd	Honeoye Falls, NY	14472	\$124,100	Vanluge	14-00	¢î~
561-45	Wolfson, Danielle	6209 South Lima Rd	South Lima, NY	14487	\$97,800			
561-45	Wolfson, Victor H	6209 South Lima Rd	South Lima, NY	14487	\$97,800			
471-31.32	Wood, David	7343 Doran Ln	Lima, NY	14485	\$238,700	Previously Signed		
362-33.313	Wood, Katherine	6731 West Main Rd	Lima, NY	14485	\$165,000			
272-16	Worth, Maria	1279 York St	Lima, NY	14485	\$109,850			
561-54	Wright, Benjamin R	2923 Garden St	Avon, NY	14414	\$150,400	· · ·		
461-30.111	Wright, Bonnie	2643 Poplar Hill Rd	Lima, NY	14485	\$12,500			
461-30.112	Wright, Bonnie	2643 Poplar Hill Rd	Lima, NY	14485	\$174,400			
461-30.111	Wright, Clifton A III	2643 Poplar Hill Rd	Lima, NY	14485	\$12,500	· · ·		
461-30.112	Wright, Clifton A III	2643 Poplar Hill Rd	Lima, NY	14485	\$174,400			
262-10	Yakymyszyn, John	1344 Dalton Rd	Lima, NY	14485	\$288,500			

The boundary of the proposed Lima Water District No. 5 is set forth in the Map, Plan and Report annexed hereto and made a part hereof as Exhibit A, which we, the undersigned, have read, understand and agree to the maximum amount to be expended for the Lima Water District No. 5 is \$31,140,000 with an estimated average cost for each taxable property of \$978 per year, as set forth in Exhibit A.

of the Town of Lima

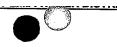
To: The Town

#### STATEMENT OF WITNESS

1, Roland Michal State as follows: I am over the age of 18 years and I now reside at 2645 Pond Pol in the Town of Lima, County of Livingston and State of New York within the boundaries of the proposed Lima Water District No. 5 as set forth in the annexed Exhibit A. Each of the owners of taxable real property located within the boundaries of the proposed Lima Water District No. 5 as set forth in the annexed Exhibit A. Each of the owners of taxable real property located within the boundaries of the proposed Lima Water District No. 5 as set forth in the annexed Exhibit A. to this Petition sheet, containing 2 signatures, subscribed his/her name in my presence. I understand that this statement will be accepted for all purposes as the equivalent of an affidavit and if it contains a materially 

Tax ID	Owner Name	Street or PO Box	Municipality	Zip Code	Assessed Value	Signature	Date
362-20	Allen, Susan	7077 West Main Rd	Lima, NY	14485	\$42,550		
561-29.1	Allison, Mary	3650 Livonia Center Rd	Livonia, NY	14487	\$86,751		
561-29.1	Allison, Ralph E	3650 Livonia Center Rd	Livonia, NY	14487	\$86,751		
461-20.3	Altmire, Jacob	789 Hawthorne Pl	Webster, NY	14580	\$9,000		
461-20.3	Altmire, Jeffrey R	789 Hawthorne Pl	Webster, NY	14580	\$9,000		
481-23.21	Alu, Diane L	7870 Chase Rd	Lima, NY	14485	\$268,500		
371-21	Andrews, Mark	2000 Doran Rd	Lima, NY	14485	\$141,500		
371-21	Andrews, Sara Crowell	2000 Doran Rd	Lima, NY	14485	\$141,500		
262-19	Andruczyk, David J	6909 Egan Rd	Honeoye Falls, NY	14472	\$124,100		. <u> </u>
272-25	Angle Cemetery	7619 Corby Rd	Honeoye Falls, NY	14472	\$16,000		
571-29	Apostoleris, Catherine	7296 Woodruff Rd	Lima, NY	14485	\$215,300	A.11.1	10/14/23
571-29	Apostoleris, Nicholas H	7296 Woodruff Rd	Lima, NY	14485	\$215,300	level 1	10/14/2
571-8.112	Arner, Frederick C	7612 Briggs Rd	Lima, NY	14485	\$2,500	N. M.	11712

To: The Town of the Town of Lima





We, the undersigned, pursuant to the latest completed assessment roll of the Town of Lima, are owners of taxable real property located in the proposed Lima Water District No. 5 owning in the aggregate at least onehalf (1/2) of the assessed valuation of all of the taxable real property of the proposed Town of Lima and also constituting the signatures of resident owners who own taxable real property aggregating at least one-half (1/2) of the assessed valuation of all of the taxable real property of the proposed Lima Water District No. 5 owned by residents.

The boundary of the proposed Lima Water District No. 5 is set forth in the Map, Plan and Report annexed hereto and made a part hereof as Exhibit A, which we, the undersigned, have read, understand and agree to the maximum amount to be expended for the Lima Water District No. 5 is \$31,140,000 with an estimated average cost for each taxable property of \$978 per year, as set forth in Exhibit A.

#### STATEMENT OF WITNESS

the as follows: I am over the age of 18 years and I now reside at 2675 Provel Rd. in the Town of Lima, County of Livingston and State of New York within the boundaries of the proposed Lima Water District No. 5 as set forth in the annexed Exhibit A. Each of the owners of taxable real property located within the boundaries of the proposed Lima Water District No. 5, whose names are subscribed to this Petition sheet, containing I signatures, subscribed his/her name in my presence. I understand that this statement will be accepted for all purposes as the equivalent of an affidavit and if it contains a materially

### false statement shall subject me to the same penalties as if I had been day sworn. Signature: *Locard Multiande*, Date: 10/19/23

\*Apportioned assessed values were used for parcels with only a portion locted within Lima Water District No. 5

Tax ID	Owner Name	Street or PO Box	Municipality	Zip Code	Assessed Value	Signature	Date
471-54.1	Crisan, Miroslav	2564 Clay St	Lima, NY	14485	\$176,900		-
461-27.221	Crossway, Lisa	6670 Jenks Rd	Lima, NY	14485	\$155,000		
461-27.221	Crossway, Stephen	6670 Jenks Rd	Lima, NY	14485	\$155,000	· · · · · · · · · · · · · · · · · · ·	
362-17	Crosten, Wendie	7090 W Main Rd	Lima, NY	14485	\$150,450		
362-17	Croston, Robert S III	7090 W Main Rd	Lima, NY	14485	\$150,450		
461-3.3	Crown Atlantic Co LLC	4017 Washington Rd	McMurray, PA	15317	\$163,400	<u>^</u>	
273-44	CRP Properties LLC	3366 Clover St	Pittsford, NY	14534	\$115,100	(g	614
471-19.112	Csapo, Robert J	44 Short Hills Dr	Hilton, NY	14468	\$19,100	Previously Signed	
571-33.1	Culbertson, Betty	7289 Kober Dr	Lima, NY	14485	\$158,800		
571-33.1	Culbertson, Daniel	7289 Kober Dr	Lima, NY	14485	\$158,800	Previously Signed	
581-4.11	Cynthia A Chambery	2700 Pond Rd	Lima, NY	14485	\$25,000		
272-1.11	Dain, Mary P	PO Box 22	Honeoye Falls, NY	14472	\$140,400		
561-11	Dalberth, Dixie	2901 Livonia Center Rd	Lima, NY	14485	\$114,250		-

he Town of Lima To: The Town





We, the undersigned, pursuant to the latest completed assessment roll of the Town of Lima, are owners of taxable real property located in the proposed Lima Water District No. 5 owning in the aggregate at least onehalf (1/2) of the assessed valuation of all of the taxable real property of the proposed Town of Lima and also constituting the signatures of resident owners who own taxable real property aggregating at least one-half (1/2) of the assessed valuation of all of the taxable real property of the proposed Lima Water District No. 5 owned by residents.

The boundary of the proposed Lima Water District No. 5 is set forth in the Map, Plan and Report annexed hereto and made a part hereof as Exhibit A, which we, the undersigned, have read, understand and agree to the maximum amount to be expended for the Lima Water District No. 5 is \$31,140,000 with an estimated average cost for each taxable property of \$978 per year, as set forth in Exhibit A.

#### STATEMENT OF WITNESS

Reland Michals State as follows: I am over the age of 18 years and I now reside at 2645 Pord RL in the Town of Lima, County of Livingston and State of New York within the boundaries of the proposed Lima Water District No. 5 as set forth in the annexed Exhibit A. Each of the owners of taxable real property located within the boundaries of the proposed Lima Water District No. 5, whose names are subscribed to this Petition sheet, containing \_\_\_\_\_\_ signatures, subscribed his/her name in my presence. I understand that this statement will be accepted for all purposes as the equivalent of an affidavit and if it contains a materially

### false statement shall subject me to the same penalties as if I had been duty sworn. Signature: for any microsoft in the same penalties as if I had been duty sworn. Signature: for any microsoft in the same penalties as if I had been duty sworn. \*Apportioned assessed values were used for parcels with only a portion locted within Lima Water District No. 5

Tax ID	Owner Name	Street or PO Box	Municipality	Zip Code	Assessed Value	Signature	Date
273-50	Pahuta, Aimee M	1131 Dalton Rd	Honeoye Falls, NY	14472	\$212,500		1
273-50	Pahuta, Matthew	1131 Dalton Rd	Honeoye Falls, NY	14472	\$212,500		
561-50	Paine, Jeffrey	6189 South Lima Rd	South Lima, NY	14487	\$75,200		
561-50	Paine, Susan M	6189 South Lima Rd	South Lima, NY	14487	\$75,200		
362-38.1	Palmer, Dina	6700 West Main Rd	Lima, NY	14485	\$108,300		
272-19	Palmer, Gregg C	7700 Corby Rd	Lima, NY	14485	\$253,500	Previously Signed	
362-38.1	Palmer, John A	6700 West Main Rd	Lima, NY	14485	\$108,300	<u></u>	
273-45.1	Palmer, Scott C	1197 Dalton Rd	Honeoye Falls, NY	14472	\$190,200	x And	to714
471-23.1	Pamper, Gertrude R	2493 Plank Rd	Lima, NY	14485	\$242,700		
471-30	Panipinto, Gerald A	7372 Doran Ln	Lima, NY	14485	\$152,600		
471-31.35	Panipinto, Gerald A	7372 Doran Ln	Lima, NY	14485	\$24,000		
272-22	Pankratz, Eric J	7630 Corby Rd	Honeoye Falls, NY	14472	\$211,700		
273-47	Parcells, Philip G	7227 Heath Markham Rd	Lima, NY	14485	\$213,700		

119.0

To: The Tow of the Town of Lima



We, the undersigned, pursuant to the latest completed assessment roll of the Town of Lima, are owners of taxable real property located in the proposed Lima Water District No. 5 owning in the aggregate at least onehalf (1/2) of the assessed valuation of all of the taxable real property of the proposed Town of Lima and also constituting the signatures of resident owners who own taxable real property aggregating at least one-half (1/2) of the assessed valuation of all of the taxable real property of the proposed Lima Water District No. 5 owned by residents.

The boundary of the proposed Lima Water District No. 5 is set forth in the Map, Plan and Report annexed hereto and made a part hereof as Exhibit A, which we, the undersigned, have read, understand and agree to the maximum amount to be expended for the Lima Water District No. 5 is \$31,140,000 with an estimated average cost for each taxable property of \$978 per year, as set forth in Exhibit A.

STATEMENT OF WITNESS

I. Roland Michaelski state as follows: I am over the age of 18 years and I now reside at <u>2695 Pond Rol</u>, in the Town of Lima, County of Livingston and State of New York within the boundaries of the proposed Lima Water District No. 5 as set forth in the annexed Exhibit A. Each of the owners of taxable real property located within the boundaries of the proposed Lima Water District No. 5, whose names are subscribed to this Petition sheet, containing \_\_\_\_\_ signatures, subscribed his/her name in my presence. I understand that this statement will be accepted for all purposes as the equivalent of an affidavit and if it contains a materially

# false statement shall subject me to the same penalties as if I had been duly sworn. Signature: Sign

Tax ID	Owner Name	Street or PO Box	Municipality	Zip Code	Assessed Value	Signature	Data
471-38.1	Ritzler, Alan T	7297 Jenks Rd	Lima, NY	14485	\$176,500		Date
571-36.14	Robertson, Jean	6975 Woodruff Rd	Lima, NY	14485	\$214,100	· · · · · · · · · · · · · · · · · · ·	
571-36.15	Robertson, Jean	6975 Woodruff Rd	Lima, NY	14485	\$7,000		_
571-36.15	Robertson, Stephen J	6975 Woodruff Rd	Lima, NY	14485	\$7,000		
561-9.212	Robison, Debra	6674 Woodruff Rd	Lima, NY	14485	\$157,450		_
561-9.212	Robison, Michael L	6674 Woodruff Rd	Lima, NY	14485	\$157,450		
481-39	Rochester Touristen Verein Inc	2375 Pond Rd	Lima, NY	14485	\$379,800	Previously Signed	
371-18.1	Rodriguez, Everardo A	7926 E Main Rd	Lima, NY	14484	\$169,500		
371-19.192	Rodriguez, Everardo A	7926 E Main Rd	Lima, NY	14485	\$5,000		
371-8.11	Rogers, Gerald	7733 East Main Rd	Lima, NY	14485	\$131,000	Alia	16 11
471-50.1	Rogers, Lorena M	2380 Michigan Rd	Lima, NY	14485	\$23,200	plant	10-14-
371-8.11	Rogers, Michelle	7733 East Main Rd	Lima, NY	14485	\$131,000		
471-50.1	Rogers, William	2380 Michigan Rd	Lima, NY	14485	\$23,200		

To: The To: of the Town of Lima

We, the undersigned, pursuant to the latest completed assessment roll of the Town of Lima, are owners of taxable real property located in the proposed Lima Water District No. 5 owning in the aggregate at least onehalf (1/2) of the assessed valuation of all of the taxable real property of the proposed Town of Lima and also constituting the signatures of resident owners who own taxable real property aggregating at least one-half (1/2) of the assessed valuation of all of the taxable real property of the proposed Lima Water District No. 5 owned by residents.

The boundary of the proposed Lima Water District No. 5 is set forth in the Map, Plan and Report annexed hereto and made a part hereof as Exhibit A, which we, the undersigned, have read, understand and agree to the maximum amount to be expended for the Lima Water District No. 5 is \$31,140,000 with an estimated average cost for each taxable property of \$978 per year, as set forth in Exhibit A.

ENDOUNOI NO. 3

#### STATEMENT OF WITNESS

1 Bland Michael State as follows: I am over the age of 18 years and I now reside at 26 45 Pond RdJ in the Town of Lima, County of Livingston and State of New York within the boundaries of the proposed Lima Water District No. 5 as set forth in the annexed Exhibit A. Each of the owners of taxable real property located within the boundaries of the proposed Lima Water District No. 5, whose names are subscribed to this Petition sheet, containing 2 signatures, subscribed his/her name in my presence. I understand that this statement will be accepted for all purposes as the equivalent of an affidavit and if it contains a materially

## false statement shall subject me to the same penalties as if I had been duly sworn. Signature: Sig

Tax ID	Owner Name	Street or PO Box	Municipality	Zip Code	Assessed Value	Signature	Date
273-42.21	Tubbs, Scott E	7160 Heath-Markham Rd	Lima, NY	14485	\$380,500		
561-22.115	Tuntemeke-Clements, Karen	2932 Poplar Hill Rd	Lima, NY	14485	\$205,200		
272-56.111	Tuttobene, Paul L Jr.	29 Stonefield Ct	Honeoye Falls, NY	14472	\$4,000		
272-20.2	Ullock, Craig	7650 Corby Rd	Honeoye Fails, NY	14472	\$149,950		
281-21.2	Underhill, Barbara	1266 Bragg St	Lima, NY	14485	\$124,450		
281-21.2	Underhill, Jerry W	1266 Bragg St	Lima, NY	14485	\$124,450		
371-35.111	Upstate Properties, LLC	7574 East Main Rd	Lima, NY	14485	\$1,085,000		
571-23.2	Uzialko, Michael D	2964 Plank Rd	Lima, NY	14485	\$86,300		
571-23.2	Uzialko, Patricia	2964 Plank Rd	Lima, NY	14485	\$86,300	Previously Signed	
362-40	Vail, Moliy	2120 Poplar Hill Rd	Avon, NY	14414	\$111,000		
362-40	Vail, William R	2120 Poplar Hill Rd	Avon, NY	14414	\$111,000		<u> </u>
461-5.22	Van Vliet, Marie	2051 Livonia Center Rd	Lima, NY	14485	\$157,750	x Anity Pl Pality	4142
461-5.22	Van Vliet, Richie E	2051 Livonia Center Rd	Lima, NY	14485	\$157,750	Richie E. Van Mal	141.

We, the undersigned, pursuant to the latest completed assessment roll of the Town of Lima, are owners of taxable real property located in the proposed Lima Water District No. 5 owning in the aggregate at least onehalf (1/2) of the assessed valuation of all of the taxable real property of the proposed Town of Lima and also constituting the signatures of resident owners who own taxable real property aggregating at least one-half (1/2) of the assessed valuation of all of the taxable real property of the proposed Lima Water District No. 5 owned by residents.

The boundary of the proposed Lima Water District No. 5 is set forth in the Map, Plan and Report annexed hereto and made a part hereof as Exhibit A, which we, the undersigned, have read, understand and agree to the maximum amount to be expended for the Lima Water District No. 5 is \$31,140,000 with an estimated average cost for each taxable property of \$978 per year, as set forth in Exhibit A.

#### STATEMENT OF WITNESS

I, State as follows: I am over the age of 18 years and I now reside at 269 Pas P proposed Lima Water District No. 5 as set forth in the annexed Exhibit A. Each of the owners of taxable real property located within the boundaries of the proposed Lima Water District No. 5, whose names are subscribed 

Tax ID	Owner Name	Street or PO Box	Municipality	Zip Code	Assessed Value	Signature	Date
273-42.4	Kuehl, Laura	7124 Heath Markham Rd	Lima, NY	14485	\$140,500		
273-42.4	Kuehl, Robert A	7124 Heath Markham Rd	Lima, NY	14485	\$140,500		
471-31.21	Kulp, Erin	7399 Doran Ln	Lima, NY	14485	\$108,750		
272-26.14	Kummer, Deborah	7556 Corby Rd	Honeoye Falls, NY	14472	\$113,400		
272-26.14	Kummer, Peter	7556 Corby Rd	Honeoye Falls, NY	14472	\$113,400		
461-27.7	Kwak, Leonard	2603 Poplar Hill Rd	Lima, NY	14485	\$15,000		· ·
461-27.6	Kwak, Leonard M	2603 Poplar Hill Rd	Lima, NY	14485	\$15,000		
461-27.8	Kwak, Leonard M	2603 Poplar Hill Rd	Lima, NY	14485	\$129,750		
461-27.8	Kwak, Suzanne	2603 Poplar Hill Rd	Lima, NY	14485	\$129,750		
461-19	LaBue, Irene Marie	6805 Jenks Rd	Lima, NY	14485	\$271,100		<u> </u>
273-35	LaFlam, Donald S	1361 Dalton Rd	Lima, NY	14485	\$166,850	Previously Signed	
273-35	LaFlam, Jenny	1361 Dalton Rd	Lima, NY	14485	\$166,850	Jenny 27 Lom	10/14/2
571-41.22	Lakra, Kimberly	2881 Plank Rd	Lima, NY	14485	\$72,100	0	_[[ [] a



We, the undersigned, pursuant to the latest completed assessment roll of the Town of Lima, are owners of taxable real property located in the proposed Lima Water District No. 5 owning in the aggregate at least onehalf (1/2) of the assessed valuation of all of the taxable real property of the proposed Town of Lima and also constituting the signatures of resident owners who own taxable real property aggregating at least onethe assessed valuation of all of the taxable real property of the proposed Lima Water District No. 5 owned by residents.

The boundary of the proposed Lima Water District No. 5 is set forth in the Map, Plan and Report annexed hereto and made a part hereof as Exhibit A, which we, the undersigned, have read, understand and agree to the maximum amount to be expended for the Lima Water District No. 5 is \$31,140,000 with an estimated average cost for each taxable property of \$978 per year, as set forth in Exhibit A.

### STATEMENT OF WITNESS

I, \_\_\_\_\_\_, state as follows: I am over the age of 18 years and I now reside at 2665 Point and I the Town of Livingston and State of New York within the boundaries of the proposed for a Water District No. 5 as set forth in the annexed Exhibit A. Each of the owners of taxable real property located within the boundaries of the proposed Lima Water District No. 5, whose names are subscribed to this Poetion sheet, containing \_\_\_\_\_\_\_ signatures, subscribed his/her name in my presence. I understand that this statement will be accepted for all purposes as the equivalent of an affidavit and if it contains a materially false statement is statement will be accepted for all purposes as the equivalent of an affidavit and if it contains a materially false statement is an affidavit and if it contains a materially false statement is an affidavit and if it contains a materially false statement is a statement will be accepted for all purposes as the equivalent of an affidavit and if it contains a materially false statement is an affidavit and if it contains a materially false statement is a statement in the statement is a statement will be accepted for all purposes as the equivalent of an affidavit and if it contains a materially false statement is a materially false statement is a statement will be accepted for all purposes as the equivalent of an affidavit and if it contains a materially false statement is a materially false statement is a statement in the statement is a statement will be accepted for all purposes as the equivalent of an affidavit and if it contains a materially false statement is a statement in the statement will be accepted for all purposes as the equivalent of an affidavit and if it contains a materially false statement is a statement in the statement is a

Signature: Min Tan Date: 10-14-23

\*Apportioned assessed values were used for parcels with only a portion locted within Lima Water District No. 5

Tax ID	Owner Name	Street or PO Box	Municipality	Zip Code	Assessed Value	Signature	Date
481-28.21	Neenan, Paul	7719 Chase Rd	Lima, NY	14485	\$4,000		
481-32.111	Neenan, Paul	7719 Chase Rd	Lima, NY	14485	\$5,000		
481-32.32	Neenan, Paul	7719 Chase Rd	Lima, NY	14485	\$5,200		
571-10.111	Neenan, Paul	7719 Chase Rd	Lima, NY	14485	\$30,000		
471-6.12	Neenan, Paul L	7719 Chase Rd	Lima, NY	14485	\$28,950		
481-28.22	Neenan, Paul L	7719 Chase Rd	Lima, NY	14485	\$165,400		<u> </u>
571-7	Neenan, Paul L	7719 Chase Rd	Lima, NY	14485	\$40,000	······································	
481-32.211	Neenan, Sharon	2369 Clay St	Lima, NY <sup>.</sup>	14485	\$102,550	· · · · · · · · · · · · · · · · · · ·	<u> </u>
262-12.12	Nells, James R	1403 Dalton Rd	Lima, NY	14485	\$118,800		
262-12.12	Nells, Johanna	1403 Dalton Rd	Lima, NY	14485	\$118,800		
471-38.3	Nelson, Micah P	2494 Plank Rd	Lima, NY	14485	\$176,900	20hiller	10/ 14/2:
55.20-1-9	Nelson, Virginia	6293 South Lima Rd	Livonia, NY	14487	\$75,450	- cr y	
561-51	Nesbitt, David L	2961 Garden St	Avon, NY	14414	\$133,800		

Ø

To: The Town Board of the Town of Lima

We, the undersigned, pursuant to the latest completed assessment roll of the Town of Lima, are owners of taxable real property located in the proposed Lima Water District No. 5 owning in the aggregate at least onehalf (1/2) of the assessed valuation of all of the taxable real property of the proposed Town of Lima and also constituting the signatures of resident owners who own taxable real property aggregating at least one-half (1/2) of the assessed valuation of all of the taxable real property of the proposed Lima Water District No. 5 owned by residents.

The boundary of the proposed Lima Water District No. 5 is set forth in the Map, Plan and Report annexed hereto and made a part hereof as Exhibit A, which we, the undersigned, have read, understand and agree to the maximum amount to be expended for the Lima Water District No. 5 is \$31,140,000 with an estimated average cost for each taxable property of \$978 per year, as set forth in Exhibit A.

### STATEMENT OF WITNESS

in Roiser

hause 1 state as follows: I am over the age of 18 years and I now reside at 1720 Brigs RA Ar in the Town of Lima, County of Livingston and State of New York within the boundaries of the proposed Lima Water District No. 5 as set forth in the annexed Exhibit A. Each of the owners of taxable real property located within the boundaries of the proposed Lima Water District No. 5, whose names are subscribed to this Petition sheet, containing 📙 signatures, subscribed his/her name in my presence. I understand that this statement will be accepted for all purposes as the equivalent of an affidavit and if it contains a materially

# false statement shall subject me to the same penalties as if I had been duly sworn. Signature: Dave Beetrichen\_\_\_\_\_Date: 6/33/23\_\_\_\_

Tax ID	Owner Name	Street or PO Box	Municipality	Zip Code	Assessed Value	Signature	Date
471-19.111	Bailey, James D	7427 Chase Rd	Lima, NY	14485	\$201,100		
471-19.21	Bailey, John H	7447 Chase Rd	Lima, NY	14485	\$90,700		
273-42.31	Bailey, Kelly	1227 Dalton Rd	Honeoye Fails, NY	14472	\$98,350		
471-38.3	Baker, Lindsay	2494 Plank Rd	Lima, NY	14485	\$176,900	1	
381-1.2	Banker, Jericho B	1741 Bragg St	Lima, NY	14485	\$131,250		
381-1.2	Banker, Joseph	1741 Bragg St	Lima, NY	14485	\$131,250		
371-24.2	Barber, Paula	2090 Doran Rd	Lima, NY	14485	\$93,900		
481-24.2	Barber, Paula	2090 Doran Rd	Lima, NY	14485	\$5,000		
371-24.2	Barber, William R	2090 Doran Rd	Lima, NY	14485	\$93,900	₽ · ·	
481-24.2	Barber, William R	2090 Doran Rd	Lima, NY	14485	\$5,000		
561-24	Barker, Gary	6540 Woodruff Rd	Lima, NY	14485	\$159,300	Ja Baha	6/6/23
561-40	Barnard, Michael	6321 South Lima Rd	South Lima, NY	14558	\$6,000	, auto	~~~~
55.20-1-15.11	Barnard, Michael W Jr	6321 South Lima Rd	South Lima, NY	14558	\$146,900		

To: The Town Board of the Town of Lima

We, the undersigned, pursuant to the latest completed assessment roll of the Town of Lima, are owners of taxable real property located in the proposed Lima Water District No. 5 owning in the aggregate at least onehalf (1/2) of the assessed valuation of all of the taxable real property of the proposed Town of Lima and also constituting the signatures of resident owners who own taxable real property aggregating at least one-half (1/2) of the assessed valuation of all of the taxable real property of the proposed Lima Water District No. 5 owned by residents.

The boundary of the proposed Lima Water District No. 5 is set forth in the Map, Plan and Report annexed hereto and made a part hereof as Exhibit A, which we, the undersigned, have read, understand and agree to the maximum amount to be expended for the Lima Water District No. 5 is \$31,140,000 with an estimated average cost for each taxable property of \$978 per year, as set forth in Exhibit A.

### STATEMENT OF WITNESS

I, David Beiferheuster state as follows: I am over the age of 18 years and I now reside at 7300 Brigs RAM in the Town of Lima, County of Livingston and State of New York within the boundaries of the proposed Lima Water District No. 5 as set forth in the annexed Exhibit A. Each of the owners of taxable real property located within the boundaries of the proposed Lima Water District No. 5, whose names are subscribed to this Petition sheet, containing 1 signatures, subscribed his/her name in my presence. I understand that this statement will be accepted for all purposes as the equivalent of an affidavit and if it contains a materially

# false statement shall subject me to the same penalties as if I had been duly sworn. Signature: <u>\_\_\_\_\_\_\_</u>Date: \_\_\_\_\_Date: \_\_\_\_\_\_Date: \_\_\_\_\_\_\_Date: \_\_\_\_\_\_\_Date: \_\_\_\_\_\_\_Date: \_\_\_\_\_\_\_Date: \_\_\_\_\_\_\_Date: \_\_\_\_\_\_\_Date: \_\_\_\_\_\_\_Date: \_\_\_\_\_\_\_Date: \_\_\_\_\_\_Date: \_\_\_\_\_\_\_Date: \_\_\_\_\_\_Date: \_\_\_\_\_\_\_Date: \_\_\_\_\_\_Date: \_\_\_\_\_Date: \_\_\_\_\_Date: \_\_\_\_\_Date: \_\_\_\_\_Date: \_\_\_\_\_\_Date: \_\_\_\_\_\_Date: \_\_\_\_\_\_Date: \_\_\_\_\_Date: \_\_\_\_\_\_Date: \_\_\_\_\_\_Date: \_\_\_\_\_Date: \_\_\_\_\_Date: \_\_\_\_\_Date: \_\_\_\_\_Date: \_\_\_\_\_Date: \_\_\_\_\_Date: \_\_\_\_\_\_Date: \_\_\_\_\_\_\_Date: \_\_\_\_\_\_Date: \_\_\_\_\_\_Date: \_\_\_\_\_\_Date: \_\_\_\_\_\_Date: \_\_\_\_\_\_Date: \_\_\_\_\_\_Date: \_\_\_\_\_\_\_Date: \_\_\_\_\_\_\_Date: \_\_\_\_\_\_\_Date: \_\_\_\_\_\_Date: \_\_\_\_\_\_\_Date: \_\_\_\_\_\_\_Date: \_\_\_\_\_\_Date: \_\_\_\_\_\_\_Date: \_\_\_\_\_\_Date: \_\_\_\_\_\_\_Date: \_\_\_\_\_\_Date: \_\_\_\_\_\_\_Date: \_\_\_\_\_\_Date: \_\_\_\_\_\_Date: \_\_\_\_\_\_\_Date: \_\_\_\_\_\_\_Date: \_\_\_\_\_\_\_Date: \_\_\_\_\_\_\_Date: \_\_\_\_\_\_\_Date: \_\_\_\_\_\_\_Date: \_\_\_\_\_\_\_Date: \_\_\_\_\_\_\_Date: \_\_\_\_\_\_Date: \_\_\_\_\_\_Date: \_\_\_\_\_\_Date: \_\_\_\_\_\_\_Date: \_\_\_\_\_\_Date: \_\_\_\_\_\_\_Date: \_\_\_\_\_\_\_Date: \_\_\_\_\_\_Date: \_\_\_\_\_\_Date: \_\_\_\_\_\_\_Date: \_\_\_\_\_\_\_Date: \_\_\_\_\_\_\_Date: \_\_\_\_\_\_Date: \_\_\_\_\_\_\_Date: \_\_\_\_\_\_\_Date: \_\_\_\_\_\_Date: \_\_\_\_\_\_Date: \_\_\_\_\_\_\_Date: \_\_\_\_\_\_Date: \_\_\_\_\_\_DAte: \_\_\_\_\_\_DAte: \_\_\_\_\_\_DAte: \_\_\_\_\_\_DAte: \_\_\_\_\_\_\_DAte: \_\_\_\_\_\_DAte: \_\_\_\_\_\_DAte: \_\_\_\_\_\_DAte: \_\_\_\_\_\_\_DAte: \_\_\_\_\_\_DAte: \_\_\_\_\_\_\_DAte: \_\_\_\_\_\_\_DAte:

Tax ID	Owner Name	Street or PO Box	Municipality	Zip Code	Assessed Value	Signature	Date
381-13.121	Hunt, Christopher C	8044 East Main Rd	Lima, NY	14485	\$423,500	Previously Signed	
561-23	Huntington, Ryan D	6570 Woodruff Rd	Lima, NY	14485	\$234,700	They that	6/255
581-15	Ion, Arthur	2715 Clay St	Lima, NY	14485	\$77,850		
581-15	lon, Audrey	2715 Clay St	Lima, NY	14485	\$77,850		
481-26.4	Januzzi, Christopher K	2630 Doran Rd	Lima, NY	14485	\$239,000		
461-29.32	JLD Property Solutions, Inc	239 Rochester St	Avon, NY	14414	\$190,700		
581-4.11	John C Chambery Living Trust	2700 Pond Rd	Lima, NY	14485	\$25,000		
561-47	Johnson Scott, Lindsay	6203 South Lima Rd	South Lima, NY	14487	\$75,300		
561-72.3	Jones, Dawn M	6640 Woodruff Rd	Lima, NY	14485	\$159,100	· · · · · · · · · · · · · · · · · · ·	
561-72.511	Jones, Dawn Marie	PO Box 379	Lima, NY,	14485	\$52,000		
481-15.1	Jones, J. Thomas	2519 Doran Rd	Lima, NY	14485	\$80,000	Previously Signed	
371-9.21	Jones, Sheila A	7783 East Main Rd Apt A	Lima, NY	14485	\$96,550		
272-1.212	Joseph, Greg S	7515 Corby Rd	Honeoye Falls, NY	14472	\$186,750		

### PETITION TO REQUEST LIM **\TER DISTRICT NO. 5**

### To: The Town Board of the Town of Lima

We, the undersigned, pursuant to the latest completed assessment roll of the Town of Lima, are owners of taxable real property located in the proposed Lima Water District No. 5 owning in the aggregate at least onehalf (1/2) of the assessed valuation of all of the taxable real property of the proposed Town of Lima and also constituting the signatures of resident owners who own taxable real property aggregating at least one-half (1/2) of the assessed valuation of all of the taxable real property of the proposed Lima Water District No. 5 owned by residents.

The boundary of the proposed Lima Water District No. 5 is set forth in the Map. Plan and Report annexed hereto and made a part hereof as Exhibit A, which we, the undersigned, have read, understand and agree to the maximum amount to be expended for the Lima Water District No. 5 is \$31,140,000 with an estimated average cost for each taxable property of \$978 per year, as set forth in Exhibit A.

### STATEMENT OF WITNESS

I, Duid Beiter haven I, Duid Beiter haven I am over the age of 18 years and I now reside at <u>1300 Brigs RJ. Ar</u> in the Town of Lima, County of Livingston and State of New York within the boundaries of the proposed Lima Water District No. 5 as set forth in the annexed Exhibit A. Each of the owners of taxable real property located within the boundaries of the proposed Lima Water District No. 5, whose names are subscribed to this Petition sheet, containing <u>3</u> signatures, subscribed his/her name in my presence. I understand that this statement will be accepted for all purposes as the equivalent of an affidavit and if it contains a materially

# Signature: Pere Perez Date: 6/33/37 \*Apportioned assessed values were used for parcels with only a portion locted within Lima Water District No. 5

Tax ID	Owner Name	Street or PO Box	Municipality	Zip Code	Assessed Value	Signature	Date
471-12.1	Patterson, Gary G	2664 Clay St	Lima, NY	14485	\$119,000		
471-50.2	Patterson, Linda A	2380 Michigan Rd	Lima, NY	14485	\$18,600	1	
471-29.11	Byte Way Pa <del>yog John</del>	2419 Plank Rd	Lima, NY	14485	\$266,200	Buffer month Mager Al	5/1/23
471-29.13	Payne, John	2419 Plank Rd	Lima, NY	14485	\$19,600		
471-31.33	Payne, Kylena	50 East St	Honeoye Falls, NY	14472	\$12,500	A	
471-31.31	Peers, Jane	2337 Plank Rd	Lima, NY	14485	\$152,300	an se an	4132
481-23.1	Pelow aka Breese, Kody Michael	7880 Chase Rd	Lima, NY	14485	\$127,750		
461-13	Perlman, Krystal L	2269 Michigan Rd	Lima, NY	14485	\$83,100		
262-7.2	Perry, Travis J	7049 Heath Markham Rd	Honeoye Falls, NY	14472	\$115,000		
	Peterson, Steven B	6698 West Main Rd	Lima, NY	14485	\$149,250		
461-29.311	Petroski, Bernadette	2632 Poplar Hill Rd	Lima, NY	14485	\$384,350		
461-29.311	Petroski, Mark E	2632 Poplar Hill Rd	Lima, NY	14485	\$384,350	Previously Signed	·
272-12.11	Pettee, Carol	388 Monroe St	Honeoye Falls, NY	14472	\$12,000		

To: The Town Board of the Town of Lima

We, the undersigned, pursuant to the latest completed assessment roll of the Town of Lima, are owners of taxable real property located in the proposed Lima Water District No. 5 owning in the aggregate at least onehalf (1/2) of the assessed valuation of all of the taxable real property of the proposed Town of Lima and also constituting the signatures of resident owners who own taxable real property aggregating at least one-half (1/2) of the assessed valuation of all of the taxable real property of the taxable real property of the proposed Lima Water District No. 5 owned by residents.

The boundary of the proposed Lima Water District No. 5 is set forth in the Map, Plan and Report annexed hereto and made a part hereof as **Exhibit A**, which we, the undersigned, have read, understand and agree to the maximum amount to be expended for the Lima Water District No. 5 is **\$31,140,000** with an estimated average cost for each taxable property of **\$978** per year, as set forth in **Exhibit A**.

### STATEMENT OF WITNESS

I, David Betchausen, state as follows: I am over the age of 18 years and I now reside at 1300 bigs RA. Apt in the Town of Lima, County of Livingston and State of New York within the boundaries of the proposed Lima Water District No. 5 as set forth in the annexed Exhibit A. Each of the owners of taxable real property located within the boundaries of the proposed Lima Water District No. 5 as set forth in the annexed Exhibit A. Each of the owners of taxable real property located within the boundaries of the proposed Lima Water District No. 5, whose names are subscribed to this Petition sheet, containing <u>I</u> signatures, subscribed his/her name in my presence. I understand that this statement will be accepted for all purposes as the equivalent of an affidavit and if it contains a materially

### false statement shall subject me to the same penalties as if I had been duly sworn. Signature: <u>Fine Battern</u>Date: <u>6/33/23</u>

Tax ID	Owner Name	Street or PO Box	Municipality	Zip Code	Assessed Value	Signature	Date
471-4	Will, Marcella	2295 Plank Rd	Lima, NY	14485	\$76,500	Marchuill	4/23
471-4	Will, Scott L	2295 Plank Rd	Lima, NY	14485	\$76,500	Previously Signed	
561-65.1	Williamee-Lynch, Tina M	2790 Poplar Hill Rd	Lima, NY	14485	\$236,600	· · · · · · · · · · · · · · · · · · ·	
481-24.3	Wilson, James D	7877 Chase Rd	Lima, NY	14485	\$150,000	· .	
481-24.3	Wilson, Suzan	7877 Chase Rd	Lima, NY	14485	\$150,000		
362-56.2	Winans, Nancy	1869 Heath Markham Rd	Lima, NY	14485	\$151,000	~	
362-56.2	Winans, Robert K	1869 Heath Markham Rd	Lima, NY	14485	\$151,000		
371-60.12	Winseman, Manda	7803 East Main Rd	Lima, NY	14485	\$265,450	·	
371-60.12	Winseman, Scott G	7803 East Main Rd	Lima, NY	14485	\$265,450	· · · · · · · · · · · · · · · · · · ·	
581-14.221	Wirth, Bethanne	2771 Clay St	Lima, NY	14485	\$190,250		
581-14.221	Wirth, Paul J	2771 Clay St	Lima, NY	14485	\$190,250	······	
581-3.2	Withers, Karl	111 Cuddy Ct	Webster, NY	14580	\$66,000		
571-21	Witter, Andrea	2980 Plank Rd	Lima, NY	14485	\$281,100		

We, the undersigned, pursuant to the latest completed assessment roll of the Town of Lima, are owners of taxable real property located in the proposed Lima Water District No. 5 owning in the aggregate at least onehalf (1/2) of the assessed valuation of all of the taxable real property of the proposed Town of Lima and also constituting the signatures of resident owners who own taxable real property aggregating at least one-half (1/2) of

the assessed valuation of all of the taxable real property of the proposed Lima Water District No. 5 owned by residents. The boundary of the proposed Lima Water District No. 5 is set forth in the Map, Plan and Report annexed hereto and made a part hereof as Exhibit A, which we, the undersigned, have read, understand and agree to the maximum amount to be expended for the Lima Water District No. 5 is \$31,140,000 with an estimated average cost for each taxable property of \$978 per year, as set forth in Exhibit A.

### STATEMENT OF WITNESS

I. <u>Rosent Winner</u>state as follows: I am over the age of 18 years and I now reside at 1841 HATH Male the Town of Lima, County of Livingston and State of New York within the boundaries of the proposed Lima Water District No. 5 as set forth in the annexed Exhibit A. Each of the owners of taxable real property located within the boundaries of the proposed Lima Water District No. 5, whose names are subscribed to this Petition sheet, containing \_\_\_\_\_\_ signatures, subscribed his/her name in my presence. I understand that this statement will be accepted for all purposes as the equivalent of an affidavit and if it contains a materially

# false statement subject me to the same penalties as if I had been duly swom. Signature: Signature: Date: 2//23 \*Apportioned assessed values were used for parcels with only a portion locted within Lima Water District No. 5

		T					
Tax ID	Owner Name	Street or PO Box	Municipality	Zip Code	Assessed Value	Signature	Date
262-10	Yakymyszyn, John	1344 Dalton Rd	Lima, NY	14485	\$288,500		
262-11	Griffin, Phillip J	1370 Dalton Rd	Lima, NY	14485	\$253,800		
262-12.11	Krieger, Marc	111 Willard Rd	Pittsford, NY	14534	\$40,000		
262-12.12	Nells, James R	1403 Dalton Rd	Lima, NY	14485	\$118,800		
262-12.12	Nells, Johanna	1403 Dalton Rd	Lima, NY	14485	\$118,800		·
262-13.11	Krieger, Dorothy	135 Willard Rd	Pittsford, NY	14534	\$4,000		
262-13.11	Brongo, Donna	135 Willard Rd	Pittsford, NY	14534	\$4,000		
262-13.12	Brisbane, Frank A	6975 Egan Rd	Honeoye Falls, NY	14472	\$117,850		<del></del>
262-13.12	Brisbane, Joan	6975 Egan Rd	Honeoye Falls, NY	14472	\$117,850		
262-13.21	Cary, Donna I	6933 Egan Rd	Honeoye Falls, NY	14472	\$135,900		7
262-13.21	McKenzie, Roger	6933 Egan Rd	Honeoye Falis, NY	14472			~
262-13.22	Churnetski, Paul M	6931 Egan Rd	Honeoye Falls, NY		\$135,900	flogue Mikening 2/1	ilv
262-13.22	Churnetski, Jilie	6931 Egan Rd	Honeoye Falls, NY	14472	\$141,250		
<u> </u>			Page 1 of 104	14472	\$141,250		





We, the undersigned, pursuant to the latest completed assessment roll of the Town of Lima, are owners of taxable real property located in the proposed Lima Water District No. 5 owning in the aggregate at least onehalf (1/2) of the assessed valuation of all of the taxable real property of the proposed Town of Lima and also constituting the signatures of resident owners who own taxable real property aggregating at least one-half (1/2) of

the assessed valuation of all of the taxable real property of the proposed Lima Water District No. 5 owned by residents. The boundary of the proposed Lima Water District No. 5 is set forth in the Map, Plan and Report annexed hereto and made a part hereof as Exhibit A, which we, the undersigned, have read, understand and agree to the maximum amount to be expended for the Lima Water District No. 5 is \$31,140,000 with an estimated average cost for each taxable property of \$978 per year, as set forth in Exhibit A.

## STATEMENT OF WITNESS

1, Kiber Wikas state as follows: I am over the age of 18 years and I now reside at 1869 HEATH MANAR the Town of Lima, County of Livingston and State of New York within the boundaries of the proposed Lima Water District No. 5 as set forth in the annexed Exhibit A. Each of the owners of taxable real property located within the boundaries of the proposed Lima Water District No. 5, whose names are subscribed to this Petition sheet, containing \_\_\_\_\_\_ signatures, subscribed his/her name in my presence. I understand that this statement will be accepted for all purposes as the equivalent of an affidavit and if it contains a materially

# false statement shell subject me to the same penalties as if I had been/duly swom. Signature: <u>Kuski Minane</u> Date: <u>211/23</u> \*Apportioned assessed values were used for parcels with only a portion logied within Lima Water District No. 5

Tax ID	Owner Name	Street or PO Box	Municipality	Zip Code	Assessed Value	Signature	Date
262-8	DeGraff, Charles A	1330 Dalton Rd	Lima, NY	14485	\$126,750		
262-8	DeGraff, Barbara	1330 Dalton Rd	Lima, NY	14485	\$126,750		
262-9	Bliss, Larry R	1340 Dalton Rd	Lima, NY	14485	\$116,800		
262-9	Bliss, Joanne	1340 Dalton Rd	Lima, NY	14485	\$116,800		
271-2.115	Cintineo, John A	1037 York St	Honeoye Falis, NY	14472	\$199,800	OD DAT	21.1
271-2.115	Cintineo, Madonna	1037 York St	Honeoye Falls, NY	14472	\$199,800	Madom Carlas	21/23
271-2.116	Gardner, Martin J	7400 Corby Rd	Honeoye Falls, NY	14472	\$12,000	Martone with	4 1/23
271-2.116	Gardner, Catherine	7400 Corby Rd	Honeoye Falls, NY	14472	\$12,000		
271-66	Weagley, Michael	711 West Ave	Rochester, NY	14611	\$189,000	· · · · · · · · · · · · · · · · · · ·	
271-67	Brewer, Kerry L	1181 York St	Honeoye Falls, NY	14472	\$195,000		
271-68	Reulbach, Kathleen	1073 York St	Honeoye Falls, NY	14472	\$119,800		
271-72	Laviani, Kathleen W	1180 York St	Honeoye Falls, NY	14472	\$141,200		





We, the undersigned, pursuant to the latest completed assessment roll of the Town of Lima, are owners of taxable real property located in the proposed Lima Water District No. 5 owning in the aggregate at least one-

half (1/2) of the assessed valuation of all of the taxable real property of the proposed Town of Lima and also constituting the signatures of resident owners who own taxable real property aggregating at least one-half (1/2) of the assessed valuation of all of the taxable real property of the proposed Lima Water District No. 5 owned by residents. The boundary of the proposed Lima Water District No. 5 is set forth in the Map, Plan and Report annexed hereto and made a part hereof as Exhibit A, which we, the undersigned, have read, understand and agree to

the maximum amount to be expended for the Lima Water District No. 5 is \$31,140,000 with an estimated average cost for each taxable property of \$978 per year, as set forth in Exhibit A.

## STATEMENT OF WITNESS

23527 Winaids, state as follows: I am over the age of 18 years and I now reside at 1889 Horr Myselin the Town of Lima, County of Livingston and State of New York within the boundaries of the proposed Lima Water District No. 5 as set forth in the annexed Exhibit A. Each of the owners of taxable real property located within the boundaries of the proposed Lima Water District No. 5, whose names are subscribed to this Petition sheet, containing \_\_\_\_\_\_ signatures, subscribed his/her name in my presence. I understand that this statement will be accepted for all purposes as the equivalent of an affidavit and if it contains a materially

false statement shall subject me to the same penalties as if I had been duly sworn. Signature: Kola Wman Date: 2/3/23

Tax ID	Owner Name	Street or PO Box	Municipality	Zip Code	Assessed Value	Cienchurg	<u> </u>
272-14.1	Bartold, Donald R	1388 York St	Lima, NY	14485		Signature	Date
272-14.1	Bartold, Carol	1388 York St	Lima, NY	14485	\$128,250		
272-14.2	Hollenbeck, Richard C	1426 York St	Lima, NY	14485	\$128,250 \$28,000		
272-14.2	Hollenbeck, S. Jean	1426 York St	Lima, NY	14485	\$28,000		+
272-15	Juergens, Alex	1285 York St	Lima, NY	14485	\$140,300		
272-15	Dehm, Adrienne	1285 York St	Lima, NY	14485	\$140,300		
272-16	Britt, Mark T	1279 York St	Lima, NY	14485	\$109,850		
272-16	Worth, Maria	1279 York St	Lima, NY	14485	\$109,850		<u></u>
272-17	Clarke, Mona H	1275 York St	Lima, NY	14485	\$216,400		<b></b>
272-18	Mc Kay, Robert F	7710 Corby Rd	Lima, NY	14485		PL+ FORM D	<u> </u>
272-18	Mc Kay, Donna	7710 Corby Rd	Lima, NY	14485	\$177,950	Robert F.M. Kay. Jr.	21:23
272-19	Palmer, Gregg C	7700 Corby Rd	Lima, NY	14485	¢252.500		
						Kegg Chalm	2-1-2





We, the undersigned, pursuant to the latest completed assessment roll of the Town of Lima, are owners of taxable real property located in the proposed Lima Water District No. 5 owning in the aggregate at least onehalf (1/2) of the assessed valuation of all of the taxable real property of the proposed Town of Lima and also constituting the signatures of resident owners who own taxable real property aggregating at least one-half (1/2) of

the assessed valuation of all of the taxable real property of the proposed Lima Water District No. 5 owned by residents. The boundary of the proposed Lima Water District No. 5 is set forth in the Map, Plan and Report annexed hereto and made a part hereof as Exhibit A, which we, the undersigned, have read, understand and agree to

the maximum amount to be expended for the Lima Water District No. 5 is \$31,140,000 with an estimated average cost for each taxable property of \$978 per year, as set forth in Exhibit A.

### STATEMENT OF WITNESS

I, Romer Winners, state as follows: I am over the age of 18 years and I now reside at 1869 Mearn Move in the Town of Lima, County of Livingston and State of New York within the boundaries of the proposed Lima Water District No. 5 as set forth in the annexed Exhibit A. Each of the owners of taxable real property located within the boundaries of the proposed Lima Water District No. 5, whose names are subscribed to this Petition sheet, containing \_\_\_\_\_\_ signatures, subscribed his/her name in my presence. I understand that this statement will be accepted for all purposes as the equivalent of an affidavit and if it contains a materially

# false statement shall subject me to the same penalties as if I had been duly sworn. Signature: Date: 2//25 \*Apportioned assessed values were used for parcels with only a portion locted within Lima Water District No. 5

Edmondson, James E Edmondson, Beth Evans, Kent J Evans, Diane	1190 York St 1190 York St 1245 York St	Lima, NY Lima, NY Lima, NY	14485 14485	Assessed Value \$123,950 \$123,950	Signature	Date
Evans, Kent J	1245 York St		14485			
		Lima, NY				
Evans, Diane			14485	\$174,400		+
	1245 York St	Lima, NY	14485	\$174,400		+
Fischer, Erin A	7650 Corby Rd					
Ullock, Craig	7650 Corby Rd	Honeoye Falls, NY				
Quinlivan, John R	1240 York St	Lima, NY	14485			
Quinlivan, Heidi	1240 York St	Lima, NY	14485		( ) · · · · · · · · · · · · · · · · · ·	2/1/28
Pankratz, Eric J	7630 Corby Rd	Honeoye Falls, NY				<u> </u>
Vhitman, Kimberly M	7620 Corby Rd					<b> </b>
Fletcher, Gerald	7553 Corby Rd				· · · · · · · · · · · · · · · · · · ·	
Fletcher, Gail	7553 Corby Rd					
Angle Cemetery	7619 Corby Rd					
	Ullock, Craig Quinlivan, John R Quinlivan, Heidi Pankratz, Eric J 'hitman, Kimberly M Fletcher, Gerald Fletcher, Gail	Ullock, Craig7650 Corby RdQuinlivan, John R1240 York StQuinlivan, Heidi1240 York StPankratz, Eric J7630 Corby RdPhitman, Kimberly M7620 Corby RdFletcher, Gerald7553 Corby RdFletcher, Gail7553 Corby Rd	Ullock, Craig7650 Corby RdHoneoye Falls, NYQuinlivan, John R1240 York StLima, NYQuinlivan, Heidi1240 York StLima, NYPankratz, Eric J7630 Corby RdHoneoye Falls, NYPhitman, Kimberly M7620 Corby RdHoneoye Falls, NYFletcher, Gerald7553 Corby RdHoneoye Falls, NY	Ullock, Craig7650 Corby RdHoneoye Falls, NY14472Quinlivan, John R1240 York StLima, NY14485Quinlivan, Heidi1240 York StLima, NY14485Pankratz, Eric J7630 Corby RdHoneoye Falls, NY14472'hitman, Kimberly M7620 Corby RdHoneoye Falls, NY14472Fletcher, Gerald7553 Corby RdHoneoye Falls, NY14472Angle Cemetery7619 Corby RdHoneoye Falls, NY14472	Ullock, Craig7650 Corby RdHoneoye Falls, NY14472\$149,950Quinlivan, John R1240 York StLima, NY14485\$156,350Quinlivan, Heidi1240 York StLima, NY14485\$156,350Quinlivan, Heidi1240 York StLima, NY14485\$156,350Pankratz, Eric J7630 Corby RdHoneoye Falls, NY14472\$211,700'hitman, Kimberly M7620 Corby RdHoneoye Falls, NY14472\$190,500Fletcher, Gerald7553 Corby RdHoneoye Falls, NY14472\$117,950Angle Cemetery7610 Corby RdHoneoye Falls, NY14472\$117,950	Ullock, Craig7650 Corby RdHoneoye Falls, NY14472\$149,950Quinlivan, John R1240 York StLima, NY14485\$156,350Quinlivan, Heidi1240 York StLima, NY14485\$156,350Pankratz, Eric J7630 Corby RdHoneoye Falls, NY14472\$211,700Phitman, Kimberly M7620 Corby RdHoneoye Falls, NY14472\$190,500Fletcher, Gerald7553 Corby RdHoneoye Falls, NY14472\$117,950Fletcher, Gail7553 Corby RdHoneoye Falls, NY14472\$117,950





We, the undersigned, pursuant to the latest completed assessment roll of the Town of Lima, are owners of taxable real property located in the proposed Lima Water District No. 5 owning in the aggregate at least one-

half (1/2) of the assessed valuation of all of the taxable real property of the proposed Town of Lima and also constituting the signatures of resident owners who own taxable real property aggregating at least one-half (1/2) of the assessed valuation of all of the taxable real property of the proposed Lima Water District No. 5 owned by residents.

The boundary of the proposed Lima Water District No. 5 is set forth in the Map, Plan and Report annexed hereto and made a part hereof as Exhibit A, which we, the undersigned, have read, understand and agree to the maximum amount to be expended for the Lima Water District No. 5 is \$31,140,000 with an estimated average cost for each taxable property of \$978 per year, as set forth in Exhibit A.

### STATEMENT OF WITNESS

INANS, state as follows: I am over the age of 18 years and I now reside at 1869 H LATH MAQUING the Town of Lima, County of Livingston and State of New York within the boundaries of the proposed Lima Water District No. 5 as set forth in the annexed Exhibit A. Each of the owners of taxable real property located within the boundaries of the proposed Lima Water District No. 5, whose names are subscribed to this Petition sheet, containing \_\_\_\_\_\_ signatures, subscribed his/her name in my presence. I understand that this statement will be accepted for all purposes as the equivalent of an affidavit and if it contains a materially

false statement shapsubject me to the same penalties as if I had been duly swom. Signature: Sunta Date: 2/8/23

Tax ID	Owner Name	Street or PO Box	Municipality	Zip Code	Assessed Value	Signature	
272-56.112	DeMartinis, Kimball	7637 Corby Rd	Honeoye Falls, NY	14472	\$500		Date
272-56.112	DeMartinis, Shirley	7637 Corby Rd	Honeoye Falls, NY	14472	\$500		
272-7.1	Raforth, Richard L Jr.	510 Marsh Rd	Pittsford, NY	14534	\$121,350		<u> </u>
272-7.1	Raforth, Joy	510 Marsh Rd	Pittsford, NY	14534		$\partial \eta = \theta$	
272-7.2	Meisenzahl, Michael J	PO Box 261	Honeoye Falls, NY	14472	\$121,350 \$22,000	Jun Kaforth.	2-1-23
272-7.2	Meisenzahl, Gregory	PO Box 261	Honeoye Falls, NY	14472	\$22,000		
272-9	Miftari, Afrim	9652 Bean HI	Honeoye Falls, NY	14472			
272-9	Miftari, Selvete	9652 Bean Hi	Honeoye Falls, NY	14472	\$37,800 \$37,800		
273-1	Koch, Aimee LeFever	1105 Dalton Rd	Honeoye Falls, NY	14472			
273-1	Koch, Scott	1105 Dalton Rd	Honeoye Falls, NY	14472	\$219,425		
273-12.2	Purvis, Brent A	7256 Heath Markham Rd	Lima, NY		\$219,425		
273-12.2	Purvis, Deborah	7256 Heath Markham Rd	Lima, NY	14485	\$104,700		
				14485	\$104,700		
		I					



To: The Town Board of the Town of Lima

We, the undersigned, pursuant to the latest completed assessment roll of the Town of Lima, are owners of taxable real property located in the proposed Lima Water District No. 5 owning in the aggregate at least onehalf (1/2) of the assessed valuation of all of the taxable real property of the proposed Town of Lima and also constituting the signatures of resident owners who own taxable real property aggregating at least one-half (1/2) of

the assessed valuation of all of the taxable real property of the proposed Lima Water District No. 5 owned by residents. The boundary of the proposed Lima Water District No. 5 is set forth in the Map, Plan and Report annexed hereto and made a part hereof as Exhibit A, which we, the undersigned, have read, understand and agree to the maximum amount to be expended for the Lima Water District No. 5 is \$31,140,000 with an estimated average cost for each taxable property of \$978 per year, as set forth in Exhibit A.

### STATEMENT OF WITNESS

1, 1, 1, 5, state as follows: I am over the age of 18 years and I now reside at 1869 Near HMML Prof. 60 proposed Lima Water District No. 5 as set forth in the annexed Exhibit A. Each of the owners of taxable real property located within the boundaries of the proposed Lima Water District No. 5, whose names are subscribed to this Petition sheet, containing \_\_\_\_\_\_ signatures, subscribed his/her name in my presence. I understand that this statement will be accepted for all purposes as the equivalent of an affidavit and if it contains a materially

### false statement single subject me to the same penalties as if I had been duly sworn. Signature: INTIM Date: 2/1/22

	Street or PO Box	Municipality	Zip Code	Assessed Value	Signature	Date
Slocum, Myrna A	7200 Gale Rd	Lima, NY	14485	\$2.000		
Slocum, Robert	7200 Gale Rd	Lima, NY	14485			
Brockett, Mark S	7180 Gale Rd	Lima, NY				
Brockett, Colleen	7180 Gale Rd		<b> </b>			
XERGLHNEIDER, ERIN	7200 Gale Rd				¢ 01.	
Kirkwood, James D	7186 Gale Rd				100	_ \$11/23
Kirkwood, Evelyn	7186 Gale Rd					
Mace, Justin Z	7108 Gale Rd					
Mace, Vanessa	7108 Gale Rd				·	
Russell, Stacy	7105 Gale Rd					
Stoffel, Lewis E	7159 Gale Rd					
Crippen, Keith M	7169 Gale Rd					
Crippen, Maria						_
	Slocum, Robert Brockett, Mark S Brockett, Colleen Kirkwood, James D Kirkwood, James D Kirkwood, Evelyn Mace, Justin Z Mace, Vanessa Russell, Stacy Stoffel, Lewis E Crippen, Keith M	Slocum, Robert7200 Gale RdBrockett, Mark S7180 Gale RdBrockett, Colleen7180 Gale RdVery Side Mark S7200 Gale RdVery Side Mark S7200 Gale RdVery Side Mark S7186 Gale RdKirkwood, James D7186 Gale RdMace, Justin Z7108 Gale RdMace, Vanessa7108 Gale RdRussell, Stacy7105 Gale RdStoffel, Lewis E7159 Gale RdCrippen, Keith M7169 Gale Rd	Slocum, Myrna A7200 Gale RdLima, NYSlocum, Robert7200 Gale RdLima, NYBrockett, Mark S7180 Gale RdLima, NYBrockett, Colleen7180 Gale RdLima, NYKirkwood, James D7186 Gale RdLima, NYKirkwood, Evelyn7186 Gale RdLima, NYMace, Justin Z7108 Gale RdLima, NYRussell, Stacy7105 Gale RdLima, NYStoffel, Lewis E7159 Gale RdLima, NYCrippen, Keith M7169 Gale RdLima, NY	Slocum, Myrna A7200 Gale RdLima, NY14485Slocum, Robert7200 Gale RdLima, NY14485Brockett, Mark S7180 Gale RdLima, NY14485Brockett, Colleen7180 Gale RdLima, NY14485Kirkwood, James D7186 Gale RdLima, NY14485Kirkwood, Evelyn7186 Gale RdLima, NY14485Mace, Justin Z7108 Gale RdLima, NY14485Russell, Stacy7105 Gale RdLima, NY14485Stoffel, Lewis E7159 Gale RdLima, NY14485Crippen, Keith M7169 Gale RdLima, NY14485	Slocum, Myrna A7200 Gale RdLima, NY14485\$2,000Slocum, Robert7200 Gale RdLima, NY14485\$2,000Brockett, Mark S7180 Gale RdLima, NY14485\$85,050Brockett, Colleen7180 Gale RdLima, NY14485\$85,050Kirkwood, James D7186 Gale RdLima, NY14485\$163,400Kirkwood, James D7186 Gale RdLima, NY14485\$163,400Mace, Justin Z7108 Gale RdLima, NY14485\$158,500Mace, Vanessa7108 Gale RdLima, NY14485\$158,500Stoffel, Lewis E7159 Gale RdLima, NY14485\$204,100Stoffel, Lewis E7159 Gale RdLima, NY14485\$215,200Crippen, Keith M7169 Gale RdLima, NY14485\$215,200Crippen, Maria7168 Gale RdLima, NY14485\$215,200	Slocum, Myrna A7200 Gale RdLima, NY14485\$2,000Slocum, Robert7200 Gale RdLima, NY14485\$2,000Brockett, Mark S7180 Gale RdLima, NY14485\$85,050Brockett, Colleen7180 Gale RdLima, NY14485\$85,050Brockett, Colleen7180 Gale RdLima, NY14485\$85,050Kirkwood, James D7186 Gale RdLima, NY14485\$163,400Kirkwood, Evelyn7186 Gale RdLima, NY14485\$163,400Mace, Justin Z7108 Gale RdLima, NY14485\$163,400Mace, Vanessa7108 Gale RdLima, NY14485\$158,500Russell, Stacy7105 Gale RdLima, NY14485\$204,100Stoffel, Lewis E7159 Gale RdLima, NY14485\$215,200Crippen, Kerth M7169 Gale RdLima, NY14485\$122,100



We, the undersigned, pursuant to the latest completed assessment roll of the Town of Lima, are owners of taxable real property located in the proposed Lima Water District No. 5 owning in the aggregate at least onehalf (1/2) of the assessed valuation of all of the taxable real property of the proposed Town of Lima and also constituting the signatures of resident owners who own taxable real property aggregating at least one-half (1/2) of

the assessed valuation of all of the taxable real property of the proposed Lima Water District No. 5 owned by residents. The boundary of the proposed Lima Water District No. 5 is set forth in the Map, Plan and Report annexed hereto and made a part hereof as Exhibit A, which we, the undersigned, have read, understand and agree to the maximum amount to be expended for the Lima Water District No. 5 is \$31,140,000 with an estimated average cost for each taxable property of \$978 per year, as set forth in Exhibit A.

### STATEMENT OF WITNESS

to this Petition sheet, containing \_\_\_\_\_\_\_ signatures, subscribed his/her name in my presence. I understand that this statement will be accepted for all purposes as the equivalent of an affidavit and if it contains a materially

### false statement shall subject me to the same penalties as if I had been duly sworn. Signature: Date: 2 ely Winan 1 23

Tax ID	Owner Name	Street or PO Box	Municipality	Zip Code	Assessed Value	Signature	Date
273-33.1	Beaumont, LaVerne L	7175 Gale Rd	Lima, NY	14485	\$143,000		
273-33.1	Steotzel, Linda	7175 Gale Rd	Lima, NY	14485	\$143,000		<u> </u>
273-34	Flagg, Kenneth	7179 Gale Rd	Lima, NY	14485	\$232,600		
273-35	LaFlam, Donald S	1361 Dalton Rd	Lima, NY	14485	\$166,850	Mar	044
273-35	LaFlam, Jenny	1361 Dalton Rd	Lima, NY	14485	\$166,850	Jen	<u>?   2</u>
273-36	Matteson, Dale E	1367 Dalton Rd	Lima, NY	14485	\$93,150	1.15 M Q1	
273-36	Matteson, Janine	1367 Dalton Rd	Lima, NY	14485	\$93,150	Och E Mallon	53/0//
273-37	Piles, Maureen	1355 Dalton Rd	Lima, NY	14485	\$226,800		
273-38	Hill, David M	1349 Dalton Rd	Lima, NY	14485	\$87,800		
273-38	Hill, Patricia	1349 Dalton Rd	Lima, NY	14485	\$87,800		- <u></u>
273-39	Young, Michael C	1343 Dalton Rd	Lima, NY	14485	\$207,400		
273-40	O'Grady, James B	1331 Dalton Rd	Lima, NY	14485	\$122,500		
273-40	O'Grady, Sue	1331 Dalton Rd	Lima, NY	14485	\$122,500		





We, the undersigned, pursuant to the latest completed assessment roll of the Town of Lima, are owners of taxable real property located in the proposed Lima Water District No. 5 owning in the aggregate at least onehalf (1/2) of the assessed valuation of all of the taxable real property of the proposed Town of Lima and also constituting the signatures of resident owners who own taxable real property aggregating at least one-half (1/2) of

the assessed valuation of all of the taxable real property of the proposed Lima Water District No. 5 owned by residents. The boundary of the proposed Lima Water District No. 5 is set forth in the Map, Plan and Report annexed hereto and made a part hereof as Exhibit A, which we, the undersigned, have read, understand and agree to

the maximum amount to be expended for the Lima Water District No. 5 is \$31,140,000 with an estimated average cost for each taxable property of \$978 per year, as set forth in Exhibit A.

### STATEMENT OF WITNESS

Willards\_, state as follows: I am over the age of 18 years and I now reside at 2869 Herry MACHINE Reform County of Livingston and State of New York within the boundaries of the proposed Lima Water District No. 5 as set forth in the annexed Exhibit A. Each of the owners of taxable real property located within the boundaries of the proposed Lima Water District No. 5, whose names are subscribed to this Petition sheet, containing \_\_\_\_\_\_ signatures, subscribed his/her name in my presence. I understand that this statement will be accepted for all purposes as the equivalent of an affidavit and if it contains a materially

false statement shall subject me to the same penalties as if I had been duly sworn. Signature: Date: 2 in 

Tax ID	Owner Name	Street or PO Box	Municipality	Zip Code	Assessed Value	Signature	Date
273-42.5	Toland, James D	7130 Heath Markham Rd	Lima, NY	14485	\$97,750	•	
273-42.5	Toland, Robyn	7130 Heath Markham Rd	Lima, NY	14485	\$97,750		
273-43	Squires, Timothy	7131 Heath Markham Rd	Lima, NY	14485	\$184,500		
273-44	CRP Properties LLC	3366 Clover St	Pittsford, NY	14534	\$115,100		
273-45.1	Palmer, Scott C	1197 Dalton Rd	Honeoye Falls, NY	14472	\$190,200		
273-46.111	Hofmann, James R Jr.	7165 Heath Markham Rd	Lima, NY	14485	\$161,950	1 et	
273-46.111	Hofmann, Laurene	7165 Heath Markham Rd	Lima, NY	14485	\$161,950	TAR	<u>a/1/23</u>
273-46.13	Garvey, Steven D	7207 Heath Markham Rd	Lima, NY	14485	\$100,500	•	
273-46.13	Garvey, Torri Ann	7207 Heath Markham Rd	Lima, NY	14485	\$100,500		
273-47	Parcells, Philip G	7227 Heath Markham Rd	Lima, NY	14485	\$213,700		
273-48	Colegrove, Richard	7237 Heath Markham Rd	Lima, NY	14485	\$125,650		
273-48	Colegrove, Jill	7237 Heath Markham Rd	Lima, NY	14485	\$125,650		
					++23,030		
			D 10 11				



We, the undersigned, pursuant to the latest completed assessment roll of the Town of Lima, are owners of taxable real property located in the proposed Lima Water District No. 5 owning in the aggregate at least one-

half (1/2) of the assessed valuation of all of the taxable real property of the proposed Town of Lima and also constituting the signatures of resident owners who own taxable real property aggregating at least one-half (1/2) of the assessed valuation of all of the taxable real property of the proposed Lima Water District No. 5 owned by residents. The boundary of the proposed Lima Water District No. 5 is set forth in the Map, Plan and Report annexed hereto and made a part hereof as Exhibit A, which we, the undersigned, have read, understand and agree to

PETITION TO REQUEST MA WATER DISTRICT NO. 5

the maximum amount to be expended for the Lima Water District No. 5 is \$31,140,000 with an estimated average cost for each taxable property of \$978 per year, as set forth in Exhibit A.

### STATEMENT OF WITNESS

I, 26400 WINANS, state as follows: I am over the age of 18 years and I now reside at 1808 H HATH MARKHIE Town of Livingston and State of New York within the boundaries of the proposed Lima Water District No. 5 as set forth in the annexed Exhibit A. Each of the owners of taxable real property located within the boundaries of the proposed Lima Water District No. 5, whose names are subscribed to this Petition sheet, containing \_\_\_\_\_\_\_\_\_ signatures, subscribed his/her name in my presence. I understand that this statement will be accepted for all purposes as the equivalent of an affidavit and if it contains a materially

# false statement shall subject me to the same penalties as if I had been duly sworn. Signature: <u>Charles Withows</u> Date: <u>2/2/23</u> \*Apportioned assessed values were used for parcels with only a portion locted within Lima Water District No. 5

Tax ID	Owner Name	Street or PO Box	Municipality	Zip Code	Assessed Value	Signature	Date
273-49	Powell, Anthony	1147 Dalton Rd	Honeoye Falls, NY	14472	\$220,200		
273-49	Powell, Nancy	1147 Dalton Rd	Honeoye Falls, NY	14472	\$220,200		
273-50	Pahuta, Aimee M	1131 Dalton Rd	Honeoye Falls, NY	14472	\$212,500		
273-50	Pahuta, Matthew	1131 Dalton Rd	Honeoye Falls, NY	14472	\$212,500		
273-51.2	Luft, Andrew J	1465 Dalton Rd	Lima, NY	14485	\$235,000	<u>Cl. 114</u>	
273-51.3	Yorks, Michael	1469 Dalton Rd	Lima, NY	14485	\$129,600	Ginton & dis	2-1-2
273-51.3	Yorks, Dawn	1469 Dalton Rd	Lima, NY	14485	\$129,600		
273-51.4	Mace, Justin	7108 Gale Rd	Lima, NY	14485	\$23,000		
273-51.5	Zornow, William C	7164 Gale Rd	Lima, NY	14485	\$254,200		 
273-51.6	Lloyd, Sharon	7170 Gale Rd	Lima, NY	14485	\$258,300		
273-51.7	Tooley, Curtis A	7176 Gale Rd	Lima, NY	14485			
273-51.7	Tooley, Susan	7176 Gale Rd	Lima, NY	<u> </u>	\$122,100		
273-52	Kraft, Stewart C	1291 Dalton Rd	Lima, NY	14485	\$122,100		
			Page 10 of 104	14485	\$190,000		



We, the undersigned, pursuant to the latest completed assessment roll of the Town of Lima, are owners of taxable real property located in the proposed Lima Water District No. 5 owning in the aggregate at least onehalf (1/2) of the assessed valuation of all of the taxable real property of the proposed Town of Lima and also constituting the signatures of resident owners who own taxable real property aggregating at least one-half (1/2) of

the assessed valuation of all of the taxable real property of the proposed Lima Water District No. 5 owned by residents. The boundary of the proposed Lima Water District No. 5 is set forth in the Map, Plan and Report annexed hereto and made a part hereof as Exhibit A, which we, the undersigned, have read, understand and agree to

the maximum amount to be expended for the Lima Water District No. 5 is \$31,140,000 with an estimated average cost for each taxable property of \$978 per year, as set forth in Exhibit A.

### STATEMENT OF WITNESS

Reland Michael Skatte as follows: I am over the age of 18 years and I now reside at 2645 Pond Rel. in the Town of Lima, County of Livingston and State of New York within the boundaries of the proposed Lima Water District No. 5 as set forth in the annexed Exhibit A. Each of the owners of taxable real property located within the boundaries of the proposed Lima Water District No. 5, whose names are subscribed to this Petition sheet, containing \_\_\_\_\_\_ signatures, subscribed his/her name in my presence. I understand that this statement will be accepted for all purposes as the equivalent of an affidavit and if it contains a materially

false statement shall subject me to the same penalties as if I had been duly swom. Signature: Colored Merce State Date: 2/1/22 \*Apportioned assessed values were used for parcels with only a portion locted within Lima Water District No. 5

Tax ID	Owner Name	Street or PO Box	Municipality	Zip Code	Assessed Value	Signature	Date
55.20-1-7.2	Kramer, Larry	6275 South Lima Rd	Livonia, NY	14487	\$77,050		
55.20-1-7.2	Kramer, Marlene	6275 South Lima Rd	Livonia, NY	14487	\$77,050	Rang Brann	2/1/3
55.20-1-8	Krause, John C	6287 South Lima Rd	Livonia, NY	14487	\$142,200	11 Jailens Sm	21/23
55.20-1-9	Bracchi, Bethany A	6293 South Lima Rd	Livonia, NY	14487	\$75,450		
55.20-1-9	Nelson, Virginia	6293 South Lima Rd	Livonia, NY	14487	\$75,450		
561-1	Wilkins, Stewart	2603 Garden St	Avon, NY	14415	\$191,000		
561-10.1	Wallman, Charles E	2933 Livonia Center Rd	Lima, NY	14485	\$9,550		
561-10.1	Wallman, Patricia A	2933 Livonia Center Rd	Lima, NY	14485	\$9,550		
561-10.2	Wallman, Patricia A	2933 Livonia Center Rd	Lima, NY	14485	\$74,750		
561-10.2	Wallman, Charles E	2933 Livonia Center Rd	Lima, NY	14485	\$74,750		
561-10.3	Wallman, Charles E Delitus C E	2933 Livonia Center Rd	Lima, NY	14484			
561-10.3	Wallman, Patricia A	2933 Livonia Center Rd	Lima, NY	14484	\$9,600		
				14404	\$9,600		





We, the undersigned, pursuant to the latest completed assessment roll of the Town of Lima, are owners of taxable real property located in the proposed Lima Water District No. 5 owning in the aggregate at least onehalf (1/2) of the assessed valuation of all of the taxable real property of the proposed Town of Lima and also constituting the signatures of resident owners who own taxable real property aggregating at least one-half (1/2) of

the assessed valuation of all of the taxable real property of the proposed Lima Water District No. 5 owned by residents. The boundary of the proposed Lima Water District No. 5 is set forth in the Map, Plan and Report annexed hereto and made a part hereof as Exhibit A, which we, the undersigned, have read, understand and agree to the maximum amount to be expended for the Lima Water District No. 5 is \$31,140,000 with an estimated average cost for each taxable property of \$978 per year, as set forth in Exhibit A.

### STATEMENT OF WITNESS

hate as follows: I am over the age of 18 years and I now reside at 2645 Pond Rel in the Town of Lima, County of Livingston and State of New York within the boundaries of the proposed Lima Water District No. 5 as set forth in the annexed Exhibit A. Each of the owners of taxable real property located within the boundaries of the proposed Lima Water District No. 5, whose names are subscribed to this Petition sheet, containing \_\_\_\_\_ signatures, subscribed his/her name in my presence. I understand that this statement will be accepted for all purposes as the equivalent of an affidavit and if it contains a materially

false statement shall subject me to the same penalties as if I had been duly swom. Signature: <u>Signature</u> <u>Signat</u>

Owner Name	Street or PO Box	Municipality	Zip Code	Assessed Value	Signature	Date
Warner, David J	2871 Livonia Center Rd	Lima, NY	14485	\$60,000		
Warner, David J	2871 Livonia Center Rd	Lima, NY	14485	\$60,000		
Dalberth, Michael	2901 Livonia Center Rd	Lima, NY	14485		· · · · · · · · · · · · · · · · · · ·	
Dalberth, Dixie	2901 Livonia Center Rd	Lima, NY	14485			
Ryan, Timothy J	2891 Livonia Center Rd	Lima, NY	14485			
Ryan, Donna	2891 Livonia Center Rd	Lima, NY	14485			
Warner, David J	2871 Livonia Center Rd	Lima, NY				
Warner, Jean	2871 Livonia Center Rd	Lima, NY			·	
Garrity, Jason M	2838 Livonia Center Rd				1 A M	0//
Garrity, Sarah	2838 Livonia Center Rd					2/1/23
Bujnowski Family Trust	4 Mud Pond Rd				June 2	21.125
Beikirch, Ryan						<u> </u>
Bujnowski Family Trust						
	Warner, David J Warner, David J Dalberth, Michael Dalberth, Dixie Ryan, Timothy J Ryan, Donna Warner, David J Warner, Jean Garrity, Jason M Garrity, Sarah Bujnowski Family Trust Beikirch, Ryan	Warner, David J2871 Livonia Center RdWarner, David J2871 Livonia Center RdDalberth, Michael2901 Livonia Center RdDalberth, Dixie2901 Livonia Center RdRyan, Timothy J2891 Livonia Center RdRyan, Donna2891 Livonia Center RdWarner, David J2871 Livonia Center RdWarner, Jean2871 Livonia Center RdGarrity, Jason M2838 Livonia Center RdBujnowski Family Trust4 Mud Pond RdBeikirch, Ryan6653 Woodruff Rd	Warner, David J2871 Livonia Center RdLima, NYWarner, David J2871 Livonia Center RdLima, NYDalberth, Michael2901 Livonia Center RdLima, NYDalberth, Dixie2901 Livonia Center RdLima, NYRyan, Timothy J2891 Livonia Center RdLima, NYRyan, Donna2891 Livonia Center RdLima, NYWarner, David J2871 Livonia Center RdLima, NYWarner, David J2871 Livonia Center RdLima, NYGarrity, Jason M2838 Livonia Center RdLima, NYGarrity, Sarah2838 Livonia Center RdLima, NYBujnowski Family Trust4 Mud Pond RdBlairstown, NJBeikirch, Ryan6653 Woodruff RdLima, NY	Warner, David J2871 Livonia Center RdLima, NY14485Warner, David J2871 Livonia Center RdLima, NY14485Dalberth, Michael2901 Livonia Center RdLima, NY14485Dalberth, Dixie2901 Livonia Center RdLima, NY14485Ryan, Timothy J2891 Livonia Center RdLima, NY14485Ryan, Timothy J2891 Livonia Center RdLima, NY14485Warner, David J2891 Livonia Center RdLima, NY14485Warner, David J2871 Livonia Center RdLima, NY14485Garrity, Jason M2831 Livonia Center RdLima, NY14485Garrity, Sarah2838 Livonia Center RdLima, NY14485Bujnowski Family Trust4 Mud Pond RdBlairstown, NJ07825Beikirch, Ryan6653 Woodruff RdLima, NY14485	Warner, David J2871 Livonia Center RdLima, NY14485S60,000Warner, David J2871 Livonia Center RdLima, NY14485\$60,000Dalberth, Michael2901 Livonia Center RdLima, NY14485\$114,250Dalberth, Dixie2901 Livonia Center RdLima, NY14485\$114,250Ryan, Timothy J2891 Livonia Center RdLima, NY14485\$148,550Ryan, Donna2891 Livonia Center RdLima, NY14485\$148,550Warner, David J2871 Livonia Center RdLima, NY14485\$148,550Garrity, Jason M2838 Livonia Center RdLima, NY14485\$115,150Garrity, Sarah2838 Livonia Center RdLima, NY14485\$190,650Bujnowski Family Trust4 Mud Pond RdBlairstown, NJ07825\$40,000Bujnowski Family Trust4 Mud Pond RdLima, NY14485\$367,200	Warner, David J2871 Livonia Center RdLima, NY14485\$60,000Warner, David J2871 Livonia Center RdLima, NY14485\$60,000Dalberth, Michael2901 Livonia Center RdLima, NY14485\$114,250Dalberth, Dixie2901 Livonia Center RdLima, NY14485\$114,250Ryan, Timothy J2891 Livonia Center RdLima, NY14485\$148,550Ryan, Timothy J2891 Livonia Center RdLima, NY14485\$148,550Warner, David J2891 Livonia Center RdLima, NY14485\$148,550Warner, David J2891 Livonia Center RdLima, NY14485\$148,550Warner, David J2871 Livonia Center RdLima, NY14485\$148,550Warner, David J2871 Livonia Center RdLima, NY14485\$148,550Garrity, Jason M2838 Livonia Center RdLima, NY14485\$115,150Garrity, Jason M2838 Livonia Center RdLima, NY14485\$190,650Bujnowski Family Trust4 Mud Pond RdBlairstown, NJ07825\$40,000Beikirch, Ryan6653 Woodruff RdLima, NY14485\$367,200





We, the undersigned, pursuant to the latest completed assessment roll of the Town of Lima, are owners of taxable real property located in the proposed Lima Water District No. 5 owning in the aggregate at least onehalf (1/2) of the assessed valuation of all of the taxable real property of the proposed Town of Lima and also constituting the signatures of resident owners who own taxable real property aggregating at least one-half (1/2) of

the assessed valuation of all of the taxable real property of the proposed Lima Water District No. 5 owned by residents. The boundary of the proposed Lima Water District No. 5 is set forth in the Map, Plan and Report annexed hereto and made a part hereof as Exhibit A, which we, the undersigned, have read, understand and agree to the maximum amount to be expended for the Lima Water District No. 5 is \$31,140,000 with an estimated average cost for each taxable property of \$978 per year, as set forth in Exhibit A.

# STATEMENT OF WITNESS

as follows: I am over the age of 18 years and I now reside a 2645 loud Rd in the Town of Lima, County of Livingston and State of New York within the boundaries of the proposed Lima Water District No. 5 as set forth in the annexed Exhibit A. Each of the owners of taxable real property located within the boundaries of the proposed Lima Water District No. 5, whose names are subscribed to this Petition sheet, containing \_\_\_\_\_\_ signatures, subscribed his/her name in my presence. I understand that this statement will be accepted for all purposes as the equivalent of an affidavit and if it contains a materially r name in my presence. I understand that this statement will be accepted by sworn, false statement shall subject me to the same penalties as if I had been duly sworn. Date: 1/23/2023

Signature: Signature:

Tax ID	Owner Name	Street or PO Box	Municipality	Zip Code	Assessed Value	Signature	Date
561-22.113	Mitchell, Scott	6465 South Lima Road	South Lima, NY	14458	\$4,000	5.005	
561-22.113	Mitchell, Kimberly	6465 South Lima Road	South Lima, NY	14458	\$4,000	1. 11-11-5	21.2
561-22.115	Tuntemeke-Clements, Karen	2932 Poplar Hill Rd	Lima, NY	14485	\$205,200		+
561-22.117	Mitchell, Scott	6465 South Lima Road	Livonia, NY	14487	\$6,000	Seman	
561-22.117	Mitchell, Kimberly	6465 South Lima Road	Livonia, NY	14487	\$6,000	De Man	2-1-2
561-22.118	Reynolds, Daniel	2972 Poplar Hill Rd	Lima, NY	14485	\$10,300		
561-22.118	Reynolds, Gloria	2972 Poplar Hill Rd	Lima, NY	14485	\$10,300		
561-22.119	Swan Property Holdings, LLC	1823 Lakeville Rd	Avon, NY		\$25,000		
561-22.121	Leslie, Scott A	2963 Poplar Hill Rd	Lima, NY	14485	\$103,850		
561-22.121	Leslie, Joan	2963 Poplar Hill Rd	Lima, NY	14485	\$103,850		
561-22.2	Reynolds, Daniel	2972 Poplar Hill Rd	Lima, NY	14485	\$79,250		
561-22.2	Reynolds, Gloria	2972 Poplar Hill Rd	Lima, NY	14485	\$79,250		
561-23	Huntington, Ryan D	6570 Woodruff Rd	Lima, NY	14485	\$234,700		



We, the undersigned, pursuant to the latest completed assessment roll of the Town of Lima, are owners of taxable real property located in the proposed Lima Water District No. 5 owning in the aggregate at least onehalf (1/2) of the assessed valuation of all of the taxable real property of the proposed Town of Lima and also constituting the signatures of resident owners who own taxable real property aggregating at least one-half (1/2) of

the assessed valuation of all of the taxable real property of the proposed Lima Water District No. 5 owned by residents. The boundary of the proposed Lima Water District No. 5 is set forth in the Map, Plan and Report annexed hereto and made a part hereof as Exhibit A, which we, the undersigned, have read, understand and agree to the maximum amount to be expended for the Lima Water District No. 5 is \$31,140,000 with an estimated average cost for each taxable property of \$978 per year, as set forth in Exhibit A.

### STATEMENT OF WITNESS

I, Roland Michals here as follows: I am over the age of 18 years and I now reside at 2645 for a Rol in the Town of Lima, County of Livingston and State of New York within the boundaries of the proposed Lima Water District No. 5 as set forth in the annexed Exhibit A. Each of the owners of taxable real property located within the boundaries of the proposed Lima Water District No. 5, whose names are subscribed to this Petition sheet, containing \_\_\_\_\_ signatures, subscribed his/her name in my presence. I understand that this statement will be accepted for all purposes as the equivalent of an affidavit and if it contains a materially

# false statement shall subject me to the same penalties as if I had been duly sworn. Signature: \*Apportioned assessed values were used for parcels with only a portion locked within Lima Water District No. 5

· · · ·	1					
Owner Name	Street or PO Box	Municipality	Zip Code	Assessed Value	Signature	Date
Barker, Gary	6540 Woodruff Rd	Lima, NY	14485	\$159,300		
Wells-Bowen, Susan	6540 Woodruff Rd	Lima, NY	14485	\$159,300		
Benson, Blake E	6577 Woodruff Rd	Lima, NY	14485	\$701,600		
Bondi, Andrew	2798 Poplar Hill Rd	Lima, NY	14485		·	
Bondi, Allison	2798 Poplar Hill Rd	Lima, NY	14485			
King, Harold W	2924 Poplar Hill Rd	Lima, NY	14485			
Mitchell, Scott W	6465 South Lima Rd	South Lima, NY	14487		$\tilde{c}$	
Hemmerick, Kimberly	6465 South Lima Rd	South Lima, NY	14487		2.11m	2-1-2
Allison, Ralph E	3650 Livonia Center Rd	Livonia, NY	14487			
Allison, Mary	3650 Livonia Center Rd	Livonia, NY				
Malboeuf, Michael C	6429 South Lima Rd					
Edgewood Real Estate, LLC	5064 Wilson Rd					
Edgewood Real Estate, LLC						
	Wells-Bowen, Susan Benson, Blake E Bondi, Andrew Bondi, Allison King, Harold W Mitchell, Scott W Hemmerick, Kimberly Allison, Ralph E Allison, Mary Malboeuf, Michael C Edgewood Real Estate, LLC	Barker, Gary6540 Woodruff RdWells-Bowen, Susan6540 Woodruff RdBenson, Blake E6577 Woodruff RdBondi, Andrew2798 Poplar Hill RdBondi, Allison2798 Poplar Hill RdKing, Harold W2924 Poplar Hill RdMitchell, Scott W6465 South Lima RdHemmerick, Kimberly6465 South Lima RdAllison, Ralph E3650 Livonia Center RdMalboeuf, Michael C6429 South Lima RdEdgewood Real Estate, LLC5064 Wilson Rd	Barker, Gary6540 Woodruff RdLima, NYWells-Bowen, Susan6540 Woodruff RdLima, NYBenson, Blake E6577 Woodruff RdLima, NYBondi, Andrew2798 Poplar Hill RdLima, NYBondi, Andrew2798 Poplar Hill RdLima, NYBondi, Allison2798 Poplar Hill RdLima, NYMitchell, Scott W6465 South Lima RdSouth Lima, NYMitchell, Scott W6465 South Lima RdSouth Lima, NYAllison, Ralph E3650 Livonia Center RdLivonia, NYMalboeuf, Michael C6429 South Lima RdLivonia, NYEdgewood Real Estate, LLC5064 Wilson RdGroveland, NY	Barker, Gary6540 Woodruff RdLima, NY14485Wells-Bowen, Susan6540 Woodruff RdLima, NY14485Benson, Blake E6577 Woodruff RdLima, NY14485Bondi, Andrew2798 Poplar Hill RdLima, NY14485Bondi, Andrew2798 Poplar Hill RdLima, NY14485Mitchell, Scott W6465 South Lima RdSouth Lima, NY14487Hemmerick, Kimberly6465 South Lima RdSouth Lima, NY14487Allison, Ralph E3650 Livonia Center RdLivonia, NY14487Malboeuf, Michael C6429 South Lima RdGroveland, NY14487Edgewood Real Estate, LLC5064 Wilson RdGroveland, NY14462	Barker, GaryG540 Woodruff RdLima, NY14485\$159,300Wells-Bowen, Susan6540 Woodruff RdLima, NY14485\$159,300Benson, Blake E6577 Woodruff RdLima, NY14485\$501,600Bondi, Andrew2798 Poplar Hill RdLima, NY14485\$274,850Bondi, Allison2798 Poplar Hill RdLima, NY14485\$274,850King, Harold W2924 Poplar Hill RdLima, NY14485\$274,850Mitchell, Scott W6465 South Lima RdSouth Lima, NY14487\$74,800Hemmerick, Kimberly6465 South Lima RdSouth Lima, NY14487\$74,800Allison, Ralph E3650 Livonia Center RdLivonia, NY14487\$86,751Malboeuf, Michael C6429 South Lima RdLivonia, NY14487\$86,751Malboeuf, Michael C5064 Wilson RdGroveland, NY14487\$174,100Edgewood Real Estate, LLC5064 Wilson RdGroveland, NY14482\$500	Action of the order of boxWulnicipalityZip CodeAssessed ValueSignatureBarker, Gary6540 Woodruff RdLima, NY14485\$159,300Wells-Bowen, Susan6540 Woodruff RdLima, NY14485\$159,300Benson, Blake E6577 Woodruff RdLima, NY14485\$701,600Bondi, Andrew2798 Poplar Hill RdLima, NY14485\$274,850Bondi, Allison2798 Poplar Hill RdLima, NY14485\$274,850Mitchell, Scott W6465 South Lima RdSouth Lima, NY14485\$178,500Mitchell, Scott W6465 South Lima RdSouth Lima, NY14487\$74,800Allison, Ralph E3650 Livonia Center RdLivonia, NY14487\$86,751Allison, Mary3650 Livonia Center RdLivonia, NY14487\$174,100Edgewood Real Estate, LLC5064 Wilson RdGroveland, NY14462\$500





We, the undersigned, pursuant to the latest completed assessment roll of the Town of Lima, are owners of taxable real property located in the proposed Lima Water District No. 5 owning in the aggregate at least onehalf (1/2) of the assessed valuation of all of the taxable real property of the proposed Town of Lima and also constituting the signatures of resident owners who own taxable real property aggregating at least one-half (1/2) of the assessed valuation of all of the taxable real property of the proposed Lima Water District No. 5 owned by residents.

The boundary of the proposed Lima Water District No. 5 is set forth in the Map, Plan and Report annexed hereto and made a part hereof as Exhibit A, which we, the undersigned, have read, understand and agree to the maximum amount to be expended for the Lima Water District No. 5 is \$31,140,000 with an estimated average cost for each taxable property of \$978 per year, as set forth in Exhibit A.

### STATEMENT OF WITNESS

as follows: I am over the age of 18 years and I now reside at 2675 Foud Rol in the Town of Lima, County of Livingston and State of New York within the boundaries of the proposed Lima Water District No. 5 as set forth in the annexed Exhibit A. Each of the owners of taxable real property located within the boundaries of the proposed Lima Water District No. 5, whose names are subscribed to this Petition sheet, containing \_\_\_\_\_\_ signatures, subscribed his/her name in my presence. I understand that this statement will be accepted for all purposes as the equivalent of an affidavit and if it contains a materially

# false statement shall subject me to the same perialities as if I had been duly swom. Signature: \*Apportioned assessed values were used for parcels with only a portion locted within Lima Water District No. 5

Tax ID	Owner Name	Street or PO Box	Municipality	Zip Code	Assessed Value	Signature	Date
561-38.1	Hatton, Anne E	6385 South Lima Rd	Livonia, NY	14487	\$217,400		
561-39.11	Ciufo, Christopher	6351 South Lima Rd	Livonia, NY	14487	\$304,600	CEE	2-1-23
561-39.21	Mills, James Michael	135 Longview Blvd	Livonia, NY	14487	\$18,900	ut	
561-39.21	Mills, Debra	135 Longview Blvd	Livonia, NY	14487	\$18,900		
561-4.1	Kinsella Thomas E	2714 Poplar Hill Rd	Lima, NY	14485	\$490,000		
561-4.21	Kinsella, Louise B	2714 Poplar Hill Rd	Lima, NY	14485	\$191,100		
561-40	Barnard, Michael	6321 South Lima Rd	South Lima, NY	14558	\$6,000		
561-42	-Riley, John	6281 South Lima Rd	South Lima, NY	14558	\$97,500	Derensia Calada	-
561-42	Riley, Laurie	6281 South Lima Rd	South Lima, NY	14558	\$97,500	Deceased (12/24/2 Laune H Riley	LJ
561-43.11	Finocchario, Catherine	6307 South Lima Rd	Livonia, NY	14487	\$186,800	Neiden C ++ Nucl	
561-43.12	Finocchario, Nicholas	6311 South Lima Rd	Livonia, NY	14558	\$103,100		
561-43.12	Mura-Finocchario, Jennifer	6311 South Lima Rd	Livonia, NY	14558	\$103,100		





We, the undersigned, pursuant to the latest completed assessment roll of the Town of Lima, are owners of taxable real property located in the proposed Lima Water District No. 5 owning in the aggregate at least onehalf (1/2) of the assessed valuation of all of the taxable real property of the proposed Town of Lima and also constituting the signatures of resident owners who own taxable real property aggregating at least one-half (1/2) of the assessed valuation of all of the taxable real property of the proposed Lima Water District No. 5 owned by residents.

The boundary of the proposed Lima Water District No. 5 is set forth in the Map, Plan and Report annexed hereto and made a part hereof as Exhibit A, which we, the undersigned, have read, understand and agree to the maximum amount to be expended for the Lima Water District No. 5 is \$31,140,000 with an estimated average cost for each taxable property of \$978 per year, as set forth in Exhibit A.

### STATEMENT OF WITNESS

to this Petition sheet, containing \_\_\_\_\_ signatures, subscribed his/her name in my presence. I understand that this statement will be accepted for all purposes as the equivalent of an affidavit and if it contains a materially

# false statement shall subject me to the same penalties as if I had been duly sworn. Signature: \*Apportioned assessed values were used for parcels with only a portion locted within Lima Water District No. 5

Tax ID	Owner Name	Street or PO Box	Municipality	Zip Code	Assessed Value	Signature	Date
561-44.1	Maurer, Russell	6251 South Lima Rd	South Lima, NY	14558	\$75,600		
561-44.1	Maurer, Linda	6251 South Lima Rd	South Lima, NY	14558	\$75,600		
561-44.2	Cooper, William R	6243 South Lima Rd	South Lima, NY	14558	\$84,100	With Com	2-12
561-44.2	Cooper, Kristen	6243 South Lima Rd	South Lima, NY	14558	\$84,100		
561-45	Wolfson, Victor H	6209 South Lima Rd	South Lima, NY	14487	\$97,800		
561-45	Wolfson, Danielle	6209 South Lima Rd	South Lima, NY	14487	\$97,800		
561-46	Brisbane, John A	4395 Main St	Hemlock, NY	14466	\$25,000		
561-46	Brisbane, Terri	4395 Main St	Hemlock, NY	14466	\$25,000		
561-47	Scott, Bradley	6203 South Lima Rd	South Lima, NY	14487	\$75,300		
561-47	Johnson Scott, Lindsay	6203 South Lima Rd	South Lima, NY	14487	\$75,300		·
561-48	Luther, Julie B	6199 South Lima Rd	Livonia, NY	14487	\$151,600		
561-49	Denny, Stephen G	6193 South Lima Rd	Livonia, NY	14487	\$135,500		
561-49	Pierson-Denny, Amy	6193 South Lima Rd	Livonia, NY	14487	\$135,500		



We, the undersigned, pursuant to the latest completed assessment roll of the Town of Lima, are owners of taxable real property located in the proposed Lima Water District No. 5 owning in the aggregate at least onehalf (1/2) of the assessed valuation of all of the taxable real property of the proposed Town of Lima and also constituting the signatures of resident owners who own taxable real property aggregating at least one-half (1/2) of the assessed valuation of all of the taxable real property of the proposed Lima Water District No. 5 owned by residents.

The boundary of the proposed Lima Water District No. 5 is set forth in the Map, Plan and Report annexed hereto and made a part hereof as Exhibit A, which we, the undersigned, have read, understand and agree to the maximum amount to be expended for the Lima Water District No. 5 is \$31,140,000 with an estimated average cost for each taxable property of \$978 per year, as set forth in Exhibit A.

### STATEMENT OF WITNESS

State as follows: I am over the age of 18 years and I now reside at 2645 Pone Rol in the Town of Lima, County of Livingston and State of New York within the boundaries of the proposed Lima Water District No. 5 as set forth in the annexed Exhibit A. Each of the owners of taxable real property located within the boundaries of the proposed Lima Water District No. 5, whose names are subscribed to this Petition sheet, containing \_\_\_\_\_ signatures, subscribed his/her name in my presence. I understand that this statement will be accepted for all purposes as the equivalent of an affidavit and if it contains a materially

false statement shall subject me to the same penalties as if I had been duly swom. Signature: Date: 2//223 \*Apportioned assessed values were used for parcels with only a portion locted within Lima Water District No. 5

Tax ID	Owner Name	Street or PO Box	Municipality	Zip Code	Assessed Value	Signature	Date
561-7.1	Brisbane, Carolyn Life Use	30 Locust St	Pittsford, NY	14534	\$131,000		
561-7.1	Brisbane, Linda L	30 Locust St	Pittsford, NY	14534	\$131,000		
561-7.2	Romanowski, Carol J	2832 Livonia Center Rd	Lima, NY	14485	\$378,300	Red	
561-70.1	Carey, Diana L	6584 Woodruff Rd	Lima, NY	14485	\$290,600	Quo Mmaninshi	2/1/23
561-71.1	Carey, William M	6584 Woodruff Rd	Lima, NY	14485	\$11,000		
561-71.1	Carey, Diana L	6584 Woodruff Rd	Lima, NY	14485	\$11,000		
561-72.11	Brown, Richard J	6632 Woodruff Rd	Lima, NY	14485	\$115,800		
561-72.11	Brown, Autumn	6632 Woodruff Rd	Lima, NY	14485	\$115,800		
561-72.2	David, Kevin S	6636 Woodruff Rd	Lima, NY	14485	\$182,500		
561-72.3	Jones, Dawn M	6640 Woodruff Rd	Lima, NY	14485	\$159,100		
561-72.511	Jones, Dawn Marie	PO Box 379	Lima, NY	14485	\$52,000		
561-73	Case, Herbert R	6624 Woodruff Rd	Lima, NY	14485	\$96,400		
561-73	Case, Karen	6624 Woodruff Rd	Lima, NY	14485	\$96,400		



We, the undersigned, pursuant to the latest completed assessment roll of the Town of Lima, are owners of taxable real property located in the proposed Lima Water District No. 5 owning in the aggregate at least onehalf (1/2) of the assessed valuation of all of the taxable real property of the proposed Town of Lima and also constituting the signatures of resident owners who own taxable real property aggregating at least one-half (1/2) of the assessed valuation of all of the taxable real property of the proposed Lima Water District No. 5 owned by residents.

The boundary of the proposed Lima Water District No. 5 is set forth in the Map, Plan and Report annexed hereto and made a part hereof as Exhibit A, which we, the undersigned, have read, understand and agree to the maximum amount to be expended for the Lima Water District No. 5 is \$31,140,000 with an estimated average cost for each taxable property of \$978 per year, as set forth in Exhibit A.

### STATEMENT OF WITNESS

ate as follows: I am over the age of 18 years and I now reside at 2645 Pond R. in the Town of Lima, County of Livingston and State of New York within the boundaries of the proposed Lima Water District No. 5 as set forth in the annexed Exhibit A. Each of the owners of taxable real property located within the boundaries of the proposed Lima Water District No. 5, whose names are subscribed to this Petition sheet, containing \_\_\_\_\_ signatures, subscribed his/her name in my presence. I understand that this statement will be accepted for all purposes as the equivalent of an affidavit and if it contains a materially

### false statement shall subject me to the same penalties as if I had been duly sworn. Signature: Cland Michael Sky Date: 2/1/23

Tax ID	Owner Name	Street or PO Box	Municipality	Zip Code	Assessed Value	Signature	Date
571-17.2	Lamb, Clyde P Jr	2855 Plank Rd	Lima, NY	14485	\$98,400		
571-17.2	Lamb, Dawn	2855 Plank Rd	Lima, NY	14485	\$98,400		
571-19.1	Boerner, Linda J	2985 Plank Rd	Lima, NY	14485	\$166,100		
571-19.2	Buckholz, Carl L	2989 Plank Rd	Lima, NY	14485	\$104,500		
571-19.2	Buckholz, Vanessa	2989 Plank Rd	Lima, NY	14485	\$104,500		
571-2.1	Recktenwald Family Trust	1411 Roanne Dr	La Habra, CA	90631	\$92,000		
571-20	Webster, William Z	2996 Plank Rd	Lima, NY	14485	\$129,450		
571-20	Webster, Suzanne	2996 Plank Rd	Lima, NY	14485	\$129,450		
571-21	Witter, Ryan K	2980 Plank Rd	Lima, NY	14485	\$281,100		
571-21	Witter, Andrea	2980 Plank Rd	Lima, NY	14485	\$281,100		
571-22	Corser, Adam	2970 Plank Rd	Lima, NY	14485	\$181,400		
571-23.2	Uzialko, Michael D 7200622 Canto	A Mike for signadure	2 Lima, NY	14485	\$86,300		
571-23.2	Uzialko, Patricia	2964 Plank Rd	Lima, NY	14485		Patricia Uzralla	2/12





We, the undersigned, pursuant to the latest completed assessment roll of the Town of Lima, are owners of taxable real property located in the proposed Lima Water District No. 5 owning in the aggregate at least onehalf (1/2) of the assessed valuation of all of the taxable real property of the proposed Town of Lima and also constituting the signatures of resident owners who own taxable real property aggregating at least one-half (1/2) of the assessed valuation of all of the taxable real property of the proposed Lima Water District No. 5 owned by residents.

The boundary of the proposed Lima Water District No. 5 is set forth in the Map, Plan and Report annexed hereto and made a part hereof as Exhibit A, which we, the undersigned, have read, understand and agree to the maximum amount to be expended for the Lima Water District No. 5 is \$31,140,000 with an estimated average cost for each taxable property of \$978 per year, as set forth in Exhibit A.

### STATEMENT OF WITNESS

as follows: I am over the age of 18 years and I now reside at 2645Pound E- In the Town of Lima, County of Livingston and State of New York within the boundaries of the proposed Lima Water District No. 5 as set forth in the annexed Exhibit A. Each of the owners of taxable real property located within the boundaries of the proposed Lima Water District No. 5, whose names are subscribed to this Petition sheet, containing \_\_\_\_\_\_ signatures, subscribed his/her name in my presence. I understand that this statement will be accepted for all purposes as the equivalent of an affidavit and if it contains a materially false statement shall subject me to the same penalties as if I had been duly swom.

# Signature: Signature:

Tax ID	Owner Name	Street or PO Box	Municipality	Zip Code	Assessed Value	Signature	Date
571-24.1	O'Neil, Thomas F Jr	2934 Plank Rd	Lima, NY	14485	\$99,500		
571-24.1	O'Neil, Debra	_ 2934 Plank Rd	Lima, NY	14485	\$99,500		· · ·
571-24.2	McMahon, Kevin	4087 East Lake Rd	Livonia, NY	14487	\$136,400		
571-25.1	Hayes, Matthew	2924 Plank Rd	Lima, NY	14485	\$199,800		
571-26.12	Milton, Edward A	2900 Plank Rd	Lima, NY	14485	\$97,650		
571-26.12	Milton, Doris	2900 Plank Rd	Lima, NY	14485	\$97,650		
571-26.2	Jost, Russell W	2890 Plank Rd	Lima, NY	14485	\$267,500		
571-27.11	Steerman, Christine M	2878 Plank	Lima, NY	14485	\$251,000	Chril Aleen	211
571-27.12	Snell , Jeffery L	2886 Plank Rd	Lima, NY	14485	\$114,900	cum selen	2/1/23
571-27.12	Snell , Kristine	2886 Plank Rd	Lima, NY	14485	\$114,900		
571-28	Wells, John A Jr	2856 Plank Rd	Lima, NY	14485	\$87,550	Acho Hall 1	2-1-23
571-28	Wells, Karen	.2856 Plank Rd	Lima, NY	14485	\$87,550	Jona Nr a j	
						Alaun J. 12.ells	2/1/23



We, the undersigned, pursuant to the latest completed assessment roll of the Town of Lima, are owners of taxable real property located in the proposed Lima Water District No. 5 owning in the aggregate at least onehalf (1/2) of the assessed valuation of all of the taxable real property of the proposed Town of Lima and also constituting the signatures of resident owners who own taxable real property aggregating at least one-half (1/2) of the assessed valuation of all of the taxable real property of the proposed Lima Water District No. 5 owned by residents.

The boundary of the proposed Lima Water District No. 5 is set forth in the Map, Plan and Report annexed hereto and made a part hereof as Exhibit A, which we, the undersigned, have read, understand and agree to the maximum amount to be expended for the Lima Water District No. 5 is \$31,140,000 with an estimated average cost for each taxable property of \$978 per year, as set forth in Exhibit A.

### STATEMENT OF WITNESS

Rolance Michaels state as follows: I am over the age of 18 years and I now reside at <u>2645 fond</u> Rol in the Town of Lima, County of Livingston and State of New York within the boundaries of the proposed Lima Water District No. 5 as set forth in the annexed Exhibit A. Each of the owners of taxable real property located within the boundaries of the proposed Lima Water District No. 5, whose names are subscribed to this Petition sheet, containing \_\_\_\_\_\_ signatures, subscribed his/her name in my presence. I understand that this statement will be accepted for all purposes as the equivalent of an affidavit and if it contains a materially

# false statement shall subject month in same perfatties as if I had been duly swom. Signature: Signature: Month March March Date: 2///23 \*Apportioned assessed values were used for parcels with only a portion locked within Lima Water District No. 5

Tax ID	Owner Name	Street or PO Box	Municipality	Zip Code	Assessed Value	Signature	Date
571-29	Apostoleris, Nicholas H	7296 Woodruff Rd	· Lima, NY	14485	\$215,300		
571-29	Apostoleris, Catherine	7296 Woodruff Rd	Lima, NY	14485	\$215,300		
571-30	Begin Again Horse Rescue, Inc	5698 East Lake Rd	Honeoye, NY	14471	\$113,000		
571-32	Saunders, Christopher	4777 Reservior Rd	Geneseo, NY	14454	\$163,600		<u> </u>
571-33.1	Culbertson, Daniel	7289 Kober Dr	Lima, NY	14485		Vaniel Cilbertan	0/1
571-33.1	Culbertson, Betty	7289 Kober Dr	Lima, NY	14485	\$158,800	Caner Workin	2/1/2
571-33.2	Buckland, William K	7042 Woodruff Rd	Lima, NY	14485	\$14,000		
571-34.11	Collins, Gregory	4820 Darby Rd	Avon, NY	14414	\$8,000		
571-34.11	Collins, Joanna	4820 Darby Rd	Avon, NY	14414	\$8,000		
571-34.12	Collins, Gregory	4820 Darby Rd	Avon, NY	14414	\$33,000		
571-34.12	Collins, Joanna	4820 Darby Rd	Avon, NY	14414	\$33,000		
571-34.2	Parker, Glenn A	6700 Woodruff Rd	Lima, NY	14485	\$3,000		
571-34.2	Parker, Jeanne	6700 Woodruff Rd	Lima, NY	14485	\$3,000		

To: The Town Board of the Town of Lima

We, the undersigned, pursuant to the latest completed assessment roll of the Town of Lima, are owners of taxable real property located in the proposed Lima Water District No. 5 owning in the aggregate at least onehalf (1/2) of the assessed valuation of all of the taxable real property of the proposed Town of Lima and also constituting the signatures of resident owners who own taxable real property aggregating at least one-half (1/2) of

the assessed valuation of all of the taxable real property of the proposed Lima Water District No. 5 owned by residents. The boundary of the proposed Lima Water District No. 5 is set forth in the Map, Plan and Report annexed hereto and made a part hereof as Exhibit A, which we, the undersigned, have read, understand and agree to the maximum amount to be expended for the Lima Water District No. 5 is \$31,140,000 with an estimated average cost for each taxable property of \$978 per year, as set forth in Exhibit A.

### STATEMENT OF WITNESS

tate as follows: I am over the age of 18 years and I now reside at 264.5 Power Rol. in the Town of Lima, County of Livingston and State of New York within the boundaries of the proposed Lima Water District No. 5 as set forth in the annexed Exhibit A. Each of the owners of taxable real property located within the boundaries of the proposed Lima Water District No. 5, whose names are subscribed to this Petition sheet, containing \_\_\_\_\_\_ signatures, subscribed his/her name in my presence. I understand that this statement will be accepted for all purposes as the equivalent of an affidavit and if it contains a materially false statement shall subject me to the same penalties as if I had been duly sworn.

Signature: Signature: Million Million Date: 2/1/23 \*Apportioned assessed values were used for parcels with only a portion locted within Lima Water District No. 5

Tax ID	Owner Name	Street or PO Box	Municipality	Zip Code	Assessed Value	Signature	Date
571-36.11	Ripple, Nicholas	6805 Woodruff Rd	Lima, NY	14485	\$164,650	Tel -	2/1/2
571-36.11	Ripple, Robin	6805 Woodruff Rd	Lima, NY	14485	\$164,650	18-12-	7112
571-36.12	Harris, Hillary C	6851 Woodruff Rd	Lima, NY	14485	\$134,600		
571-36.12	Bennett, Jonaton	6851 Woodruff Rd	Lima, NY	14485	\$134,600		
571-36.13	Stratton, Michael A	6897 Woodruff Rd	Lima, NY	14485	\$161,550		
571-36.13	Stratton, April	6897 Woodruff Rd	Lima, NY	14485	\$161,550		
571-36.14	Robertson, Jean	6975 Woodruff Rd	Lima, NY	14485	\$214,100		
571-36.15	Robertson, Stephen J	6975 Woodruff Rd	Lima, NY	14485	\$7,000		
571-36.15	Robertson, Jean	6975 Woodruff Rd	Lima, NY	14485	\$7,000		
571-36.16	Brisbane, Carolyn Life Use	30 Locust St	Lima, NY	14485	\$1,000		
571-36.16	Brisbane, Linda L	30 Locust St	Lima, NY	14485	\$1,000		
571-36.2	Pfenninger, Lori	7005 Woodruff Rd	Lima, NY	14485	\$198,000		
			Dogo 07 -5404				

### To: The Town Board of the Town of Lima

We, the undersigned, pursuant to the latest completed assessment roll of the Town of Lima, are owners of taxable real property located in the proposed Lima Water District No. 5 owning in the aggregate at least onehalf (1/2) of the assessed valuation of all of the taxable real property of the proposed Town of Lima and also constituting the signatures of resident owners who own taxable real property aggregating at least one-half (1/2) of

the assessed valuation of all of the taxable real property of the proposed Lima Water District No. 5 owned by residents. The boundary of the proposed Lima Water District No. 5 is set forth in the Map, Plan and Report annexed hereto and made a part hereof as Exhibit A, which we, the undersigned, have read, understand and agree to the maximum amount to be expended for the Lima Water District No. 5 is \$31,140,000 with an estimated average cost for each taxable property of \$978 per year, as set forth in Exhibit A.

### STATEMENT OF WITNESS

I, Council Manufacture as follows: I am over the age of 18 years and I now reside at 2645 Pond Iden the Town of Lima, County of Livingston and State of New York within the boundaries of the proposed Lima Water District No. 5 as set forth in the annexed Exhibit A. Each of the owners of taxable real property located within the boundaries of the proposed Lima Water District No. 5, whose names are subscribed to this Petition sheet, containing \_\_\_\_\_\_ signatures, subscribed his/her name in my presence. I understand that this statement will be accepted for all purposes as the equivalent of an affidavit and if it contains a materially

# false statement shall subject me to the same penalties as if I had been duly sworn. Signature: \*Apportioned assessed values were used for parcels with only a portion locted within Lima Water District No. 5

Tax ID	Owner Name	Street or PO Box	Municipality	Zip Code	Assessed Value	Signature	Date
581-4.12	Chambery, John C	2700 Pond Rd	Lima, NY	14485	\$15,950		
581-4.12	De Cease & Chambery, Cynthia	2700 Pond Rd	Lima, NY	14485	\$15,950		
581-4.2	Otto, Ronald P	2680 Pond Rd	Lima, NY	14485	\$91,800		_
581-4.2	Otto, Christine	2680 Pond Rd	Lima, NY	14485	\$91,800		
581-5.1	Grundman, Donald	9117 Gray Rd	Bloomfield, NY	14469	\$4,500		
581-5.1	Grundman, Mary	9117 Gray Rd	Bloomfield, NY	14469	\$4,500		
581-5.2	Tanner, Jeffrey M	2695 Pond Rd	Lima, NY	14485	\$187,000		2.1.20
581-5.2	Tanner, Jessica	2695 Pond Rd	Lima, NY	14485	\$187,000	frigm 1 ann	2.1.00
581-6.1	Grundman, Cory	9273 Grey Rd	Bloomfield, NY	14469	\$1,000		
581-6.1	Grundman, Shelby	9273 Grey Rd	Bloomfield, NY	14469	\$1,000		
581-6.2	Torpey, Andrew J	2776 Pond Rd	Lima, NY	14485	\$503,100		
581-7.1	Caccamise, Scott	1987 Doran Rd	Lima, NY	14485	\$5,000		
581-7.1	Fedor, Anthony	1987 Doran Rd	Lima, NY	14485	\$5,000		+





We, the undersigned, pursuant to the latest completed assessment roll of the Town of Lima, are owners of taxable real property located in the proposed Lima Water District No. 5 owning in the aggregate at least onehalf (1/2) of the assessed valuation of all of the taxable real property of the proposed Town of Lima and also constituting the signatures of resident owners who own taxable real property aggregating at least one-half (1/2) of

the assessed valuation of all of the taxable real property of the proposed Lima Water District No. 5 owned by residents. The boundary of the proposed Lima Water District No. 5 is set forth in the Map, Plan and Report annexed hereto and made a part hereof as Exhibit A, which we, the undersigned, have read, understand and agree to


the maximum amount to be expended for the Lima Water District No. 5 is \$31,140,000 with an estimated average cost for each taxable property of \$978 per year, as set forth in Exhibit A.

## STATEMENT OF WITNESS

with state as follows: I am over the age of 18 years and I now reside at 2695 Pan proposed Lima Water District No. 5 as set forth in the annexed Exhibit A. Each of the owners of taxable real property located within the boundaries of the proposed Lima Water District No. 5, whose names are subscribed in the Town of Lima, County of Livingston and State of New York within the boundaries of the to this Petition sheet, containing \_\_\_\_\_\_ signatures, subscribed his/her name in my presence. I understand that this statement will be accepted for all purposes as the equivalent of an affidavit and if it contains a materially

false statement shall subject me to the same penalties as if I had been duly sworn. Signature: Date: 2-3-23

Tax ID	Owner Name	Street or PO Box	Municipality	Zip Code	Assessed Value		<del></del>
471-17	Mekeel, Bryant C	7421 Chase Rd	Lima, NY	14485		Signature	Date
471-18	Gearinger, Harold G	7417 Chase Rd	Lima, NY		\$242,900	SingRichard	2-1-2
471-18	Gearinger, Kathleen	7417 Chase Rd		14485	\$95,350		
471-19.111	Bailey, James D	7427 Chase Rd	Lima, NY	14485	\$95,350		
471-19.112			Lima, NY	14485	\$201,100	A	
471-19.21	Bailey, John H	44 Short Hills Dr	Hilton, NY	14468	\$19,100	to allo	2-1-23
471-19.21		7447 Chase Rd	Lima, NY	14485	\$90,700		
	Bailey, Bonita	7447 Chase Rd	Lima, NY	14485	\$90,700		
471-2	Grout, Rachel	2235 Plank Rd	Lima, NY	14485	\$69,550		
471-2	Grout, Richard	2235 Plank Rd	Lima, NY	14485	\$69,550		
471-20	Talmadge, Dianne L	7409 Chase Rd	Lima, NY	14485	\$194,400		
471-21	Conyard, Jay W	7401 Chase Rd	Lima, NY	14485	\$209,600		
471-22	Conyard, Jay W	7441 Chase Rd	Lima, NY	14485	\$11,000		
471-23.1	Bomnon Continued on Continued		Lima, NY	14485	\$242,700		
		canon	Page 61 of 104				



We, the undersigned, pursuant to the latest completed assessment roll of the Town of Lima, are owners of taxable real property located in the proposed Lima Water District No. 5 owning in the aggregate at least onehalf (1/2) of the assessed valuation of all of the taxable real property of the proposed Town of Lima and also constituting the signatures of resident owners who own taxable real property aggregating at least one-half (1/2) of

the assessed valuation of all of the taxable real property of the proposed Lima Water District No. 5 owned by residents. The boundary of the proposed Lima Water District No. 5 is set forth in the Map, Plan and Report annexed hereto and made a part hereof as Exhibit A, which we, the undersigned, have read, understand and agree to the maximum amount to be expended for the Lima Water District No. 5 is \$31,140,000 with an estimated average cost for each taxable property of \$978 per year, as set forth in Exhibit A.

### STATEMENT OF WITNESS

ann

state as follows: I am over the age of 18 years and I now reside at 2695 30 R proposed Lima Water District No. 5 as set forth in the annexed Exhibit A. Each of the owners of taxable real property located within the boundaries of the proposed Lima Water District No. 5, whose names are subscribed in the Town of Lima, County of Livingston and State of New York within the boundaries of the 

\*Apportioned assessed values vere used for parcels with only a portion locted within Lima Water District No. 5

011	portion locked within Linta water Dis
- U	
~	

Tax ID	Owner Name	Street or PO Box	Municipality	Zip Code	Assessed Value	Signature	Date
471-3	Macintyre, Robert	2251 Plank Rd	Lima, NY	14485	\$93,950		
471-3	MacIntyre, Aubry	2251 Plank Rd	Lima, NY	14485	\$93,950		<u> </u>
471-30	Panipinto, Gerald A	7372 Doran Ln	Lima, NY	14485	\$152,600		
471-31.122	Zuber, Kenneth R	7396 Doran Ln	Lima, NY	14485	\$266,050		
471-31.122	Zuber, Dawn	7396 Doran Ln	Lima, NY	14485	\$266,050		<u> </u>
471-31.21	Powell, Robet W	7399 Doran Ln	Lima, NY	14485	\$108,750		
471-31.21	Kulp, Erin	7399 Doran Ln	Lima, NY	14485	\$108,750		
471-31.31	Relyea, William Jr.	2337 Plank Rd	Lima, NY	14485	\$152,300		
471-31.31	Peers, Jane	2337 Plank Rd	Lima, NY	14485	\$152,300		
471-31.32	Wood, David	7343 Doran Ln	Lima, NY	14485	\$238,700	$\mathcal{O}(1,1,1)$	
471-31.33	McGunnigle, Stephen A	50 East St	Honeoye Falls, NY	14472		Sand A. wood	2/1
471-31.33	Payne, Kylena	50 East St	Honeoye Falls, NY	14472	\$12,500		
				17772	\$12,500		

Page 63 of 104



We, the undersigned, pursuant to the latest completed assessment roll of the Town of Lima, are owners of taxable real property located in the proposed Lima Water District No. 5 owning in the aggregate at least onehalf (1/2) of the assessed valuation of all of the taxable real property of the proposed Town of Lima and also constituting the signatures of resident owners who own taxable real property aggregating at least one-half (1/2) of

the assessed valuation of all of the taxable real property of the proposed Lima Water District No. 5 owned by residents. The boundary of the proposed Lima Water District No. 5 is set forth in the Map, Plan and Report annexed hereto and made a part hereof as Exhibit A, which we, the undersigned, have read, understand and agree to

the maximum amount to be expended for the Lima Water District No. 5 is \$31,140,000 with an estimated average cost for each taxable property of \$978 per year, as set forth in Exhibit A.

## STATEMENT OF WITNESS

1, SGF TANK, state as follows: I am over the age of 18 years and I now reside at 2695 PalPJ proposed Lima Water District No. 5 as set forth in the annexed Exhibit A. Each of the owners of taxable real property located within the boundaries of the proposed Lima Water District No. 5, whose names are subscribed in the Town of Lima, County of Livingston and State of New York within the boundaries of the to this Petition sheet, containing \_\_\_\_\_\_ signatures, subscribed his/her name in my presenge. I understand that this statement will be accepted for all purposes as the equivalent of an affidavit and if it contains a materially false statement shall subject me to the same penalties as if I had been duly sworn.

Signature: \_\_\_\_\_\_\_Date: \_\_\_\_\_\_Date: \_\_\_\_\_\_Date: \_\_\_\_\_\_\_Date: \_\_\_\_\_\_\_ \*Apportioned assessed values were used for parcels with only a portion locted within Lima Water District No. 5

Tax ID **Owner Name** Street or PO Box Municipality Zip Code **Assessed Value** Signature Date 47.-1-31.34 Lee, Steven M 7367 Doran Lane Lima, NY 14485 \$170.050 47.-1-31.34 Lee, Annette 7367 Doran Lane Lima, NY 14485 \$170.050 47.-1-31.35 Panipinto, Gerald A 7372 Doran Ln Lima, NY 14485 \$24,000 47.-1-32 Matthews, Andrew A 7340 Doran Ln Lima, NY 14485 \$93,350 47.-1-32 Matthews, Carol 7340 Doran Ln Lima, NY 14485 \$93,350 47.-1-33.11 Noto, Judd J 2296 Plank Rd Lima, NY 14485 \$200,000 47.-1-33.11 Noto, Jill 2296 Plank Rd Lima, NY 14485 \$200.000 47.-1-33.12 Sullivan, Jr. Rov 2290 Plank Rd Lima, NY 14485 \$108,900 47.-1-33.12 Sullivan, Melissa 2290 Plank Rd Lima, NY 14485 \$108,900 47.-1-33.2 **Garley Properties LLC** 2308 Plank Rd Lima, NY 14485 \$161,500 47.-1-35 Stratton, Norman 2320 Plank Rd Lima, NY Norman Stratton 2-1-2 14485 \$134,000 47.-1-36 Schenkel, Laurel A 5621 Canadice Lake Rd Springwater, NY 14560 \$5,000 47.-1-37 Langdon, Mari E 2376 Plank Rd Lima, NY 14485 \$255.200



We, the undersigned, pursuant to the latest completed assessment roll of the Town of Lima, are owners of taxable real property located in the proposed Lima Water District No. 5 owning in the aggregate at least onehalf (1/2) of the assessed valuation of all of the taxable real property of the proposed Town of Lima and also constituting the signatures of resident owners who own taxable real property aggregating at least one-half (1/2) of

the assessed valuation of all of the taxable real property of the proposed Lima Water District No. 5 owned by residents. The boundary of the proposed Lima Water District No. 5 is set forth in the Map, Plan and Report annexed hereto and made a part hereof as Exhibit A, which we, the undersigned, have read, understand and agree to the maximum amount to be expended for the Lima Water District No. 5 is \$31,140,000 with an estimated average cost for each taxable property of \$978 per year, as set forth in Exhibit A.

## STATEMENT OF WITNESS

on

, state as follows: I am over the age of 18 years and I now reside at 2695 Pm proposed Lima Water District No. 5 as set forth in the annexed Exhibit A. Each of the owners of taxable real property located within the boundaries of the proposed Lima Water District No. 5, whose names are subscribed in the Town of Lima, County of Livingston and State of New York within the boundaries of the 

Tax ID	Owner Name	Street or PO Box	Municipality	Zip Code	Assessed Value	Signature	Date
471-38.1	Ritzler, Alan T	7297 Jenks Rd	Lima, NY	14485	\$176,500		
471-38.2	Marsh, David J	2508 Plank Rd	Lima, NY	14485	\$231,200		
471-38.3	Nelson, Micah P	2494 Plank Rd	Lima, NY	14485	\$176,900		
471-38.3	Baker, Lindsay	2494 Plank Rd	Lima, NY	14485	\$176,900		
471-39	Log & Timber Structrues, LLC	2776 Pond Rd	Lima, NY	14485	\$8,000		
471-4	Will, Scott L	2295 Plank Rd	Lima, NY	14485	\$76,500	antin	01117
471-4	Will, Marcella	2295 Plank Rd	Lima, NY	14485	\$76,500	#1000	2112
471-40.11	Gruschow Holdings, LLC	7170 Jenks Rd	Lima, NY	14485	\$17,000		
471-40.12	Gray, John J	179 Princess Dr	Rochester, NY	14623	\$20,000		
471-40.2	Mallette, Mark P	2630 Plank Rd	Lima, NY	14485	\$161,450		
471-40.2	Mallette, Elizabeth	2630 Plank Rd	Lima, NY	14485	\$161,450		
471-41.1	Hoff, Steve R	7114 Jenks Rd	Lima, NY	14485	\$149,050		
471-41.1	Hoff, Sarah	7114 Jenks Rd	Lima, NY	14485	\$149,050		

LINON IO REQUEST NA WATER DISTRICT NO. 5



We, the undersigned, pursuant to the latest completed assessment roll of the Town of Lima, are owners of taxable real property located in the proposed Lima Water District No. 5 owning in the aggregate at least onehalf (1/2) of the assessed valuation of all of the taxable real property of the proposed Town of Lima and also constituting the signatures of resident owners who own taxable real property aggregating at least one-half (1/2) of the assessed valuation of all of the taxable real property of the proposed Lima Water District No. 5 owned by residents.

The boundary of the proposed Lima Water District No. 5 is set forth in the Map, Plan and Report annexed hereto and made a part hereof as Exhibit A, which we, the undersigned, have read, understand and agree to the maximum amount to be expended for the Lima Water District No. 5 is \$31,140,000 with an estimated average cost for each taxable property of \$978 per year, as set forth in Exhibit A.

### STATEMENT OF WITNESS

min-state as follows: I am over the age of 18 years and I now reside at 2695 Pow R in the Town of Lima, County of Livingston and State of New York within the boundaries of the proposed Lima Water District No. 5 as set forth in the annexed Exhibit A. Each of the owners of taxable real property located within the boundaries of the proposed Lima Water District No. 5, whose names are subscribed to this Petition sheet, containing \_\_\_\_\_\_ signatures, subscribed his/her name in my presence. I understand that this statement will be accepted for all purposes as the equivalent of an affidavit and if it contains a materially

# false statement shall subject me to the same penalties as if I had been duly swom. Signature: Date: 2-1-2023 Signature: Date: 2-1-2023 \*Apportioned assessed values were used for parcels with only a portion locted within Lima Water District No. 5

Tax ID	Owner Name	Street or PO Box	Municipality	Zin Code			
				Zip Code	Assessed Value	Signature	Date
471-9.21	Lewis, Louise	2520 Clay St	Lima, NY	14485	\$99,850		
471-9.21	Lewis, Kenneth	2520 Clay St	Lima, NY	14485	\$99,850		
481-1.11	Neenan, Dennis J	7719 Chase Rd	Lima, NY	14485	\$170,000		
481-1.11	Neenan, Paul	7719 Chase Rd	Lima, NY	14485	\$170,000		
481-1.2	Neenan, Dennis J	7719 Chase Rd	Lima, NY	14485	\$112,200	· · · · · · · · · · · · · · · · · · ·	
481-1.2	Neenan, Paul	7719 Chase Rd	Lima, NY	14485	\$112,200		
481-10.11	Simpson, Tom	2360 Doran Rd	Lima, NY	14485	\$200,000	In I.	2/16
481-10.11	Simpson, Kim	2360 Doran Rd	Lima, NY	14485	\$200,000	low	2/0/2
481-10.2	West, Rayford J	2270 Doran Rd	Lima, NY	14485	\$161,200		
481-10.2	West, Jenifer	2270 Doran Rd	Lima, NY	14485	\$161,200		
481-12	Golden, Lisa A	2400 Doran Rd	Lima, NY	14485	\$157,800	Ino Q. abol	2/1/20
481-12	Westcott, Patricia	2400 Doran Rd	Lima, NY	14485	\$157,800	have the lawar	2/1/23
481-13	Gray, H. William	2410 Doran Rd	Lima, NY	14485	\$260,500		





We, the undersigned, pursuant to the latest completed assessment roll of the Town of Lima, are owners of taxable real property located in the proposed Lima Water District No. 5 owning in the aggregate at least onehalf (1/2) of the assessed valuation of all of the taxable real property of the proposed Town of Lima and also constituting the signatures of resident owners who own taxable real property aggregating at least one-half (1/2) of

the assessed valuation of all of the taxable real property of the proposed Lima Water District No. 5 owned by residents. The boundary of the proposed Lima Water District No. 5 is set forth in the Map, Plan and Report annexed hereto and made a part hereof as Exhibit A, which we, the undersigned, have read, understand and agree to the maximum amount to be expended for the Lima Water District No. 5 is \$31,140,000 with an estimated average cost for each taxable property of \$978 per year, as set forth in Exhibit A.


### STATEMENT OF WITNESS

I, JCH Tanne, state as follows: I am over the age of 18 years and I now reside at 2695 Pon

proposed Lima Water District No. 5 as set forth in the annexed Exhibit A. Each of the owners of taxable real property located within the boundaries of the proposed Lima Water District No. 5, whose names are subscribed in the Town of Lima, County of Livingston and State of New York within the boundaries of the to this Petition sheet, containing \_\_\_\_\_\_ signatures, subscribed his/her name in my presence. I understand that this statement will be accepted for all purposes as the equivalent of an affidavit and if it contains a materially

false statement shall subject me to the same penalties as if I had been duly swom. Signature: A pt an Date: 2-1-23

Owner Name	Street or PO Box	Municipality	Zip Code	Assessed Value	Circula III	
Jones, J. Thomas	2519 Doran Rd	+		<u> </u>	Signature	Date
Shanks, Edna P	2500 Pond Rd		+		V. Juny	2(1/2)
Shanks, Lee	2500 Pond Rd	Lima, NY	14485			
Shanks, David W	2450 Pond Rd	Lima, NY	14485			
Shanks, Deborah L	2560 Pond Rd	Lima, NY	14485	\$210,800		
Michalski, Roland	2645 Pond Rd	Lima, NY	14485	\$210,600	O. Mastl.h.	2/1/23
Michalski, Carol	2645 Pond Rd	Lima, NY	14485		Koland, Muchersher	2/1/23
Michalski, Kurt E	2605 Pond Rd	Lima, NY	14485	\$225,100		+
Torpey, Richard L	2600 Pond Rd	Lima, NY	14485	\$118,700		
Torpey, Linda	2600 Pond Rd	Lima, NY	14485			+
Murphy, Harold	2 Kay Ter	Rochester, NY	14613			
Carey, Stephen J	2595 Doran Rd	Lima, NY	14485			
Sobelman, Bryn	2595 Doran Rd	Lima, NY	14485			
	Jones, J. Thomas Shanks, Edna P Shanks, Lee Shanks, David W Shanks, Deborah L Michalski, Roland Michalski, Carol Michalski, Kurt E Torpey, Richard L Torpey, Linda Murphy, Harold Carey, Stephen J	Jones, J. Thomas2519 Doran RdShanks, Edna P2500 Pond RdShanks, Lee2500 Pond RdShanks, David W2450 Pond RdShanks, Deborah L2560 Pond RdMichalski, Roland2645 Pond RdMichalski, Carol2645 Pond RdMichalski, Kurt E2600 Pond RdTorpey, Richard L2600 Pond RdTorpey, Linda2600 Pond RdMurphy, Harold2 Kay TerCarey, Stephen J2595 Doran Rd	Jones, J. Thomas2519 Doran RdLima, NYShanks, Edna P2500 Pond RdLima, NYShanks, Lee2500 Pond RdLima, NYShanks, David W2450 Pond RdLima, NYShanks, Deborah L2560 Pond RdLima, NYMichalski, Roland2645 Pond RdLima, NYMichalski, Carol2645 Pond RdLima, NYMichalski, Kurt E2600 Pond RdLima, NYTorpey, Richard L2600 Pond RdLima, NYMurphy, Harold2 Kay TerRochester, NYCarey, Stephen J2505 Doran RdLima, NY	Jones, J. Thomas2519 Doran RdLima, NY14485Jones, J. Thomas2500 Pond RdLima, NY14485Shanks, Edna P2500 Pond RdLima, NY14485Shanks, Lee2500 Pond RdLima, NY14485Shanks, David W2450 Pond RdLima, NY14485Shanks, Deborah L2560 Pond RdLima, NY14485Michalski, Roland2645 Pond RdLima, NY14485Michalski, Carol2645 Pond RdLima, NY14485Michalski, Kurt E2605 Pond RdLima, NY14485Torpey, Richard L2600 Pond RdLima, NY14485Murphy, Harold2 Kay TerRochester, NY14613Carey, Stephen J2595 Doran RdLima, NY14485	Jones, J. Thomas2519 Doran RdLima, NY14485\$80,000Shanks, Edna P2500 Pond RdLima, NY14485\$171,000Shanks, Lee2500 Pond RdLima, NY14485\$171,000Shanks, Lee2500 Pond RdLima, NY14485\$229,100Shanks, David W2450 Pond RdLima, NY14485\$229,100Shanks, Deborah L2560 Pond RdLima, NY14485\$210,600Michalski, Roland2645 Pond RdLima, NY14485\$210,600Michalski, Carol2645 Pond RdLima, NY14485\$210,600Michalski, Kurt E2600 Pond RdLima, NY14485\$225,100Torpey, Richard L2600 Pond RdLima, NY14485\$118,700Torpey, Linda2600 Pond RdLima, NY14485\$118,700Murphy, Harold2 Kay TerRochester, NY14613\$30,000Sobelman, Bryn3505 Doran RdLima, NY14485\$168,500	Jones, J. ThomasZ519 Doran RdLima, NY14485\$80,000SignatureJones, J. Thomas2519 Doran RdLima, NY14485\$80,000Sharks,Shanks, Edna P2500 Pond RdLima, NY14485\$171,000Shanks, Lee2500 Pond RdLima, NY14485\$229,100Shanks, David W2450 Pond RdLima, NY14485\$229,100Shanks, Deborah L2560 Pond RdLima, NY14485\$229,100Michalski, Roland2645 Pond RdLima, NY14485\$210,600Michalski, Carol2645 Pond RdLima, NY14485\$210,600Michalski, Carol2645 Pond RdLima, NY14485\$210,600Michalski, Carol2600 Pond RdLima, NY14485\$210,600Michalski, Kurt E2600 Pond RdLima, NY14485\$210,600Torpey, Richard L2600 Pond RdLima, NY14485\$118,700Torpey, Linda2600 Pond RdLima, NY14485\$118,700Murphy, Harold2 Kay TerRochester, NY14613\$30,000Carey, Stephen J2595 Doran RdLima, NY14485\$168,500Sobelman, Bryn2565 Deran PdLima, NY14485\$168,500



We, the undersigned, pursuant to the latest completed assessment roll of the Town of Lima, are owners of taxable real property located in the proposed Lima Water District No. 5 owning in the aggregate at least onehalf (1/2) of the assessed valuation of all of the taxable real property of the proposed Town of Lima and also constituting the signatures of resident owners who own taxable real property aggregating at least one-half (1/2) of

the assessed valuation of all of the taxable real property of the proposed Lima Water District No. 5 owned by residents. The boundary of the proposed Lima Water District No. 5 is set forth in the Map, Plan and Report annexed hereto and made a part hereof as Exhibit A, which we, the undersigned, have read, understand and agree to the maximum amount to be expended for the Lima Water District No. 5 is \$31,140,000 with an estimated average cost for each taxable property of \$978 per year, as set forth in Exhibit A.

## STATEMENT OF WITNESS

1 Stffr 1 and, state as follows: I am over the age of 18 years and I now reside at 2695 Find F) proposed Lima Water District No. 5 as set forth in the annexed Exhibit A. Each of the owners of taxable real property located within the boundaries of the proposed Lima Water District No. 5, whose names are subscribed in the Town of Lima, County of Livingston and State of New York within the boundaries of the to this Petition sheet, containing \_\_\_\_\_\_ signatures, subscribed his/her name in my presence. I understand that this statement will be accepted for all purposes as the equivalent of an affidavit and if it contains a materially

false statement shall subject me to the same penalties as if I had been duly sworn. Signature: leng 1 m Date: 2-1-2023

Tax ID	Owner Name	Street or PO Box	Municipality	Zip Code	Assessed Value	Signature Date
481-19.2	Wagner, David Life use	2651 Doran Rd	Lima, NY	14485	\$86,950	XII A A A
481-19.2	Wagner, Linda	2651 Doran Rd	Lima, NY	14485	\$86,950	Haw Killana 7/2
481-19.3	Wemes, Catherine L	2601 Doran Rd	Lima, NY	14485	\$212,500	
481-2.11	Bean John Deceased	2266 Doran Rd	Lima, NY	14485	\$174,000	Bernette Bean 91.12
481-2.11	Bean, Bernetta	2266 Doran Rd	Lima, NY	14485	\$174,000	
481-2.2	Chiapperino, Robert	2130 Doran Rd	Lima, NY	14485	\$185,750	Bernetta Bean 41/2-
481-2.2	Chiapperino, Lynette	2130 Doran Rd	Lima, NY	14485	\$185,750	
481-20	Stock, Nikolas W	2607 Doran Rd	Lima, NY	14485	\$181,100	
481-22.111	Mura, Richard M	7900 Chase Rd	Lima, NY	14485	\$401,800	
481-22.112	Sweet, Tammy A	7890 Chase Rd	Lima, NY	14485	\$155,600	
481-22.114	Villa, Rita	7980 Chase Rd	Lima, NY	14485	\$136,150	
481-22.114	Villa, Gary	7980 Chase Rd	Lima, NY	14485	\$136,150	
481-22.117	Otterbein, Henrietta	2562 Doran Rd	Lima, NY	14485	\$236,500	

We, the undersigned, pursuant to the latest completed assessment roll of the Town of Lima, are owners of taxable real property located in the proposed Lima Water District No. 5 owning in the aggregate at least onehalf (1/2) of the assessed valuation of all of the taxable real property of the proposed Town of Lima and also constituting the signatures of resident owners who own taxable real property aggregating at least one-half (1/2) of

the assessed valuation of all of the taxable real property of the proposed Lima Water District No. 5 owned by residents. The boundary of the proposed Lima Water District No. 5 is set forth in the Map, Plan and Report annexed hereto and made a part hereof as Exhibit A, which we, the undersigned, have read, understand and agree to

the maximum amount to be expended for the Lima Water District No. 5 is \$31,140,000 with an estimated average cost for each taxable property of \$978 per year, as set forth in Exhibit A.

### STATEMENT OF WITNESS

I, State as follows: I am over the age of 18 years and I now reside at 2695 Par P in the Town of Lima, County of Livingston and State of New York within the boundaries of the proposed Lima Water District No. 5 as set forth in the annexed Exhibit A. Each of the owners of taxable real property located within the boundaries of the proposed Lima Water District No. 5, whose names are subscribed to this Petition sheet, containing \_\_\_\_\_\_ signatures, subscribed his/her name in my presence. I understand that this statement will be accepted for all purposes as the equivalent of an affidavit and if it contains a materially

false statement shall subject me to the same penalties as if I had been duly sworn. Signature: mim \*Apportioned assessed values were used for parcels with only a portion locted within Lima Water District No. 5

Tax ID	Owner Name	Street or PO Box	Municipality	Zip Code	Assessed Value	Signature	Date
481-32.211	Neenan, John W	2369 Clay St	Lima, NY	14485	\$102,550		
481-32.211	Neenan, Sharon	2369 Clay St	Lima, NY	14485	\$102,550		<u> </u>
481-32.311	Neenan, Dennis J	2275 Clay St	Lima, NY	14485	\$118,800		<u> </u>
481-32.311	Neenan, Debra	2275 Clay St	Lima, NY	14485	\$118,800		
481-32.32	Neenan, Dennis J	7719 Chase Rd	Lima, NY	14485	\$5,200		
481-32.32	Neenan, Paul	7719 Chase Rd	Lima, NY	14485	\$5,200		
481-38.1	Murphy, James C	2370 Doran Rd	Lima, NY	14485	\$88,400		
481-38.1	Murphy, Shirley	2370 Doran Rd	Lima, NY	14485	\$88,400		
481-38.2	Murphy, Timothy M	2366 Doran Rd	Lima, NY	14485	\$312,200		<u>.</u>
481-39	Rochester Touristen Verein Inc	2375 Pond Rd	Lima, NY	14485		Merkin Store	<u> </u>
481-4	Stephens, Sara J	8052 Gleason Rd	Lima, NY	14485	\$213,600	WENKM Ston :	5-1-5
481-4	Stephens, Adam	8052 Gleason Rd	Lima, NY	14485	\$213,600		
481-40	Shanks, Scott Thomas	4928 Blank Rd	Hemlock, NY	14466	\$2,000		



We, the undersigned, pursuant to the latest completed assessment roll of the Town of Lima, are owners of taxable real property located in the proposed Lima Water District No. 5 owning in the aggregate at least onehalf (1/2) of the assessed valuation of all of the taxable real property of the proposed Town of Lima and also constituting the signatures of resident owners who own taxable real property aggregating at least one-half (1/2) of

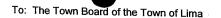
the assessed valuation of all of the taxable real property of the proposed Lima Water District No. 5 owned by residents. The boundary of the proposed Lima Water District No. 5 is set forth in the Map, Plan and Report annexed hereto and made a part hereof as Exhibit A, which we, the undersigned, have read, understand and agree to the maximum amount to be expended for the Lima Water District No. 5 is \$31,140,000 with an estimated average cost for each taxable property of \$978 per year, as set forth in Exhibit A.

### STATEMENT OF WITNESS

state as follows: I am over the age of 18 years and I now reside at 2015 Poil PJ proposed Lima Water District No. 5 as set forth in the annexed Exhibit A. Each of the owners of taxable real property located within the boundaries of the proposed Lima Water District No. 5, whose names are subscribed in the Town of Lima, County of Livingston and State of New York within the boundaries of the to this Petition sheet, containing \_\_\_\_\_\_ signatures, subscribed his/her name in my pregence. I understand that this statement will be accepted for all purposes as the equivalent of an affidavit and if it contains a materially

false statement shall subject me to the same penalties as if I had been duly sworn. Signature: My Date: 2-1-2022

Tax IĐ	Owner Name	Street or PO Box	Municipality	Zip Code	Assessed Value	Signature	Date
481-41	Kennedy, Linda Shanks	2310 Pond Rd	Lima, NY	14485	\$228,000		Date
481-7.113	Welsh, Edwin E	2409 Doran Rd	Lima, NY	14485	\$167,950		
481-7.113	Welsh, Denise	2409 Doran Rd	Lima, NY	14485	\$167,950		+
481-7.118	Decker, Joseph G	29 South Ave	Bloomfield, NY	14469	\$96,400	1 MeAh	
481-7.119	Decker, Brian Joseph	2423 Doran Rd	Lima, NY	14485	\$211,100	B.S.D.	<u> </u>
481-7.213	Falk, Michael J	2401 Doran Rd	Lima, NY	14485			2/1/23
481-7.22	Queeno, Timothy J	2369 Doran Rd	Lima, NY	14485	\$144,200	Mining Man	2/1/23
481-7.22	Queeno, Karen	2369 Doran Rd	Lima, NY	14485	\$144,200		
481-7.3	Towner, Daniel M	2389 Doran Rd	Lima, NY	14485	\$220,050		<u> </u>
481-7.3	Towner, Jaimie	2389 Doran Rd	Lima, NY	14485	\$220,050		<u> </u>
481-8.1	Mandell, Matthew G	2355 Doran Rd	Lima, NY	14485	\$157,900		ļi
481-9	Reakes, Roger A	2282 Doran Rd	Lima, NY	14485	\$102,200		<b> </b>
481-9	Reakes, Mary	2282 Doran Rd	Lima, NY	14485	\$102,200		



We, the undersigned, pursuant to the latest completed assessment roll of the Town of Lima, are owners of taxable real property located in the proposed Lima Water District No. 5 owning in the aggregate at least onehalf (1/2) of the assessed valuation of all of the taxable real property of the proposed Town of Lima and also constituting the signatures of resident owners who own taxable real property aggregating at least one-half (1/2) of

the assessed valuation of all of the taxable real property of the proposed Lima Water District No. 5 owned by residents. The boundary of the proposed Lima Water District No. 5 is set forth in the Map, Plan and Report annexed hereto and made a part hereof as Exhibit A, which we, the undersigned, have read, understand and agree to

the maximum amount to be expended for the Lima Water District No. 5 is \$31,140,000 with an estimated average cost for each taxable property of \$978 per year, as set forth in Exhibit A.

## STATEMENT OF WITNESS

Tanny, state as follows: I am over the age of 18 years and I now reside at 2695 Pon P) proposed Lima Water District No. 5 as set forth in the annexed Exhibit A. Each of the owners of taxable real property located within the boundaries of the proposed Lima Water District No. 5, whose names are subscribed in the Town of Lima, County of Livingston and State of New York within the boundaries of the to this Petition sheet, containing \_\_\_\_\_\_ signatures, subscribed his/her name in my presence. I understand that this statement will be accepted for all purposes as the equivalent of an affidavit and if it contains a materially false statement shall subject me to the same penalties as if I had been duly sworn.

Tax ID	Owner Name	Street or PO Box		T	T		
			Municipality	Zip Code	Assessed Value	Signature	Date
371-46.1	Cen Realty, LLC	7526 Corby Rd	Honeoye Falls, NY	14472	\$14,600		
371-46.2	Hammerhead Lima Prop. LLC	7526 Corby Rd	Honeoye Falls, NY	14472	\$273,700		
371-47	Hammerhead Lima Prop. LLC	7526 Corby Rd	Honeoye Falls, NY	14472	\$36,600		
371-48.1	C.E.N. Properties, LLC	7520 East Main St	Lima, NY	14485	\$1,331,000		
371-5	Cates, Jonathan E	1589 York St	Lima, NY	14485	\$297,500		
371-54.11	B & L Realty Company	64 Ashfield Rd	Atherton, CA	94027	\$147,000		
371-54.2	Button, Leta J	2163 Plank Rd	Lima, NY	14485	\$122,950	Let Berty	2/1/2
371-54.2	Button, Jacob	2163 Plank Rd	Lima, NY	14485	\$122,950	Alta	21/23
371-55	Lund, Craig W	2219 Plank Rd	Lima, NY	14485	\$83,450	10-11-	41/6
371-55	Lund, Debra	2219 Plank Rd	Lima, NY	14485	\$83,450		
371-56.1	Schenkel, Laurel A	5621 Canadice Lake Rd	Springwater, NY	14560	\$20,000		
371-56.2	Galiant, John A	2180 Plank Rd	Lima, NY	14485	\$145,000		
371-56.2	Gallant, Deborah	2180 Plank Rd	Lima, NY	14485	\$145,000		





We, the undersigned, pursuant to the latest completed assessment roll of the Town of Lima, are owners of taxable real property located in the proposed Lima Water District No. 5 owning in the aggregate at least onehalf (1/2) of the assessed valuation of all of the taxable real property of the proposed Town of Lima and also constituting the signatures of resident owners who own taxable real property aggregating at least one-half (1/2) of

the assessed valuation of all of the taxable real property of the proposed Lima Water District No. 5 owned by residents. The boundary of the proposed Lima Water District No. 5 is set forth in the Map, Plan and Report annexed hereto and made a part hereof as Exhibit A, which we, the undersigned, have read, understand and agree to the maximum amount to be expended for the Lima Water District No. 5 is \$31,140,000 with an estimated average cost for each taxable property of \$978 per year, as set forth in Exhibit A.

### STATEMENT OF WITNESS

H TMMM, state as follows: I am over the age of 18 years and I now reside at 2695 Parl proposed Lima Water District No. 5 as set forth in the annexed Exhibit A. Each of the owners of taxable real property located within the boundaries of the proposed Lima Water District No. 5, whose names are subscribed in the Town of Lima, County of Livingston and State of New York within the boundaries of the to this Petition sheet, containing \_\_\_\_\_\_ signatures, subscribed his/her name in my presence. I understand that this statement will be accepted for all purposes as the equivalent of an affidavit and if it contains a materially

false statement shall subject me to the same penalties as if I had been duly swom. Vouin no mi Date: Signature:

Tax ID	Owner Name	Street or PO Box	Municipality	Zip Code	Assessed Value	Signature	Date
381-11.112	Mc Cann, George J	2115 Doran Rd	Lima, NY	14485	\$12,250		
381-11.112	Mc Cann, Luba	2115 Doran Rd	Lima, NY	14485	\$12,250		
381-11.12	Cessna, Thomas	2085 Doran Rd	Lima, NY	14485	\$95,550		
381-11.12	Cessna, Lisa	2085 Doran Rd	Lima, NY	14485	\$95,550		
381-11.2	Mc Cann, George J	2125 Doran Rd	Lima, NY	14485	\$108,900		
381-11.2	Mc Cann, Luba	2125 Doran Rd	Lima, NY	14485	\$108,900		
381-12	Phelps, Helen	2045 Doran Rd	Lima, NY	14485	\$234,700		
381-13.112	Lynch, John	8054 East Main Rd	Lima, NY	14485	\$500		
381-13.112	Lynch, Margaret	8054 East Main Rd	Lima, NY	14485	\$500		
381-13.121	Hunt, Christopher C	8044 East Main Rd	Lima, NY	14485	\$423,500	Churched II.	2/1/2
381-13.122	Mattison, Ronald	8042 East Main Rd	Lima, NY	14485	\$88,950	( hustop the	2/1/23
381-13.122	Mattison, Sarah	8042 East Main Rd	Lima, NY	14485	\$88,950		+





We, the undersigned, pursuant to the latest completed assessment roll of the Town of Lima, are owners of taxable real property located in the proposed Lima Water District No. 5 owning in the aggregate at least onehalf (1/2) of the assessed valuation of all of the taxable real property of the proposed Town of Lima and also constituting the signatures of resident owners who own taxable real property aggregating at least one-half (1/2) or

the assessed valuation of all of the taxable real property of the proposed Lima Water District No. 5 owned by residents. The boundary of the proposed Lima Water District No. 5 is set forth in the Map, Plan and Report annexed hereto and made a part hereof as Exhibit A, which we, the undersigned, have read, understand and agree to the maximum amount to be expended for the Lima Water District No. 5 is \$31,140,000 with an estimated average cost for each taxable property of \$978 per year, as set forth in Exhibit A.

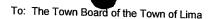
## STATEMENT OF WITNESS

Ann

, state as follows: I am over the age of 18 years and I now reside at \_2615 Pon F) proposed Lima Water District No. 5 as set forth in the annexed Exhibit A. Each of the owners of taxable real property located within the boundaries of the proposed Lima Water District No. 5, whose names are subscribed in the Town of Lima, County of Livingston and State of New York within the boundaries of the to this Petition sheet, containing \_\_\_\_\_\_ signatures, subscribed his/her name in my presence. I understand that this statement will be accepted for all purposes as the equivalent of an affidavit and if it contains a materially

false statement shall subject me to the same penalties as if I had been duly swom. \*Apportioned assessed values were used for parcels with only a portion locted within Lima Water District No. 5

Tax ID	Owner Name	Street or PO Box	Municipality	Zip Code	Assessed Value	Signature	
461-14.111	Longhouse, Richard G	2194 Michigan Rd	Lima, NY	14485	\$173,350	Jignature	Date
461-14.111	Longhouse, Judith	2194 Michigan Rd	Lima, NY	14485	\$173,350		
461-14.112	Blazey, Edward B	2315 Michigan Rd	Lima, NY	14485	\$134,450		
461-14.112	Blazey, Mary	2315 Michigan Rd	Lima, NY	14485	\$134,450		
461-14.117	Ashley, Carl	2350 Michigan Rd	Lima, NY	14485	\$170,000		+
461-14.117	Ashley, Margaret	2350 Michigan Rd	Lima, NY	14485	\$170,000		
461-14.12	Layfield, Scott R	2195 Michigan Rd	Lima, NY	14485	\$112,550		
461-14.12	Layfield, Anita	2195 Michigan Rd	Lima, NY	14485	\$112,550		
461-15.21	Norway, Larry M	7000 Cavanaugh Rd	Lima, NY	14485	\$118,000	p n.	
461-15.21	Norway, Barbara	7000 Cavanaugh Rd	Lima, NY	14485	\$119.000	en llong	2/1/2
461-17.3	Cameron, Jr, Stephen D	6807 Jenks Rd	Lima, NY	14485	\$33,000	Barb Journey	2/1/23
461-18	Cameron, Jr, Stephen D	6807 Jenks Rd	Lima, NY	14485	\$301,300		
461-19	LaBue, Irene Marie	6805 Jenks Rd	Lima, NY	14485	\$271,100		



1 Stifm

We, the undersigned, pursuant to the latest completed assessment roll of the Town of Lima, are owners of taxable real property located in the proposed Lima Water District No. 5 owning in the aggregate at least onehalf (1/2) of the assessed valuation of all of the taxable real property of the proposed Town of Lima and also constituting the signatures of resident owners who own taxable real property aggregating at least one-half (1/2) of

the assessed valuation of all of the taxable real property of the proposed Lima Water District No. 5 owned by residents. The boundary of the proposed Lima Water District No. 5 is set forth in the Map, Plan and Report annexed hereto and made a part hereof as Exhibit A, which we, the undersigned, have read, understand and agree to

the maximum amount to be expended for the Lima Water District No. 5 is \$31,140,000 with an estimated average cost for each taxable property of \$978 per year, as set forth in Exhibit A.

Date:

### STATEMENT OF WITNESS

proposed Lima Water District No. 5 as set forth in the annexed Exhibit A. Each of the owners of taxable real property located within the boundaries of the proposed Lima Water District No. 5, whose names are subscribed in the Town of Lima, County of Livingston and State of New York within the boundaries of the to this Petition sheet, containing \_\_\_\_\_\_ signatures, subscribed his/her name in my presence. I understand that this statement will be accepted for all purposes as the equivalent of an affidavit and if it contains a materially false statement shall subject me to the same penalties as if I had been duly swom.

Signature:

					_		
Tax ID	Owner Name	Street or PO Box	Municipality	Zip Code	Assessed Value	Signature	Date
461-2	Kingston, Maureen P	71 Dooer Ave	Avon, NY	14414	\$500 4	7	<u> </u>
461-2	Kostraba, Maura T	71 Dooer Ave	Avon, NY	14414	\$500	Transent Legth	2/,/23
461-20.11	Finucane, Michael	6790 Jenks Rd	Lima, NY	14485	\$156,000		
461-20.11	Finucane, Barbara	6790 Jenks Rd	Lima, NY	14485	\$156,000		
461-20.3	Altmire, Jeffrey R	789 Hawthorne Pl	Webster, NY	14580	\$9,000		
461-20.3	Altmire, Jacob	789 Hawthorne Pl	Webster, NY	14580	\$9,000		
461-21.1	Brisbane, Linda L	30 Locust St	Pittsford, NY	14534	\$14,000		
461-21.1	Brisbane, Carolyn Life Use	30 Locust St	Pittsford, NY	14534			
461-22.11	Coyne Farms Inc	5947-5957 Avon Lima Rd	Avon, NY	14414	\$14,000		
461-22.12	Acosta, Rafael	2532 Livonia Center Rd	Lima, NY		\$60,000		
461-22.12	Buzard, Brooke	2532 Livonia Center Rd		14485	\$174,000		
461-22.21	Welch, Colton	9345 County Rd 15	Lima, NY	14485	\$174,000		
461-22.22	Hammer, Thomas		Livonia, NY	14487	\$74,000		
		614 Collins St	Avon, NY	14414	\$18,600		



To: The Town Board of the Town of Lima

We, the undersigned, pursuant to the latest completed assessment roll of the Town of Lima, are owners of taxable real property located in the proposed Lima Water District No. 5 owning in the aggregate at least onehalf (1/2) of the assessed valuation of all of the taxable real property of the proposed Town of Lima and also constituting the signatures of resident owners who own taxable real property aggregating at least one-half (1/2) of

the assessed valuation of all of the taxable real property of the proposed Lima Water District No. 5 owned by residents. The boundary of the proposed Lima Water District No. 5 is set forth in the Map, Plan and Report annexed hereto and made a part hereof as Exhibit A, which we, the undersigned, have read, understand and agree to

the maximum amount to be expended for the Lima Water District No. 5 is \$31,140,000 with an estimated average cost for each taxable property of \$978 per year, as set forth in Exhibit A.

### STATEMENT OF WITNESS

SCH TANNY, state as follows: I am over the age of 18 years and I now reside at \_ 3695 Prov proposed Lima Water District No. 5 as set forth in the annexed Exhibit A. Each of the owners of taxable real property located within the boundaries of the proposed Lima Water District No. 5, whose names are subscribed in the Town of Lima, County of Livingston and State of New York within the boundaries of the to this Petition sheet, containing \_\_\_\_\_\_ signatures, subscribed his/her name in my presence. I understand that this statement will be accepted for all purposes as the equivalent of an affidavit and if it contains a materially

false statement shall subject me to the same penalties as if I had been duly swom. Signature: vil var in Date: 2-3-2023

Owner Neme			- <u>_</u>			
	Street or PO Box	Municipality	Zip Code	Assessed Value	Signature	Date
Churchill, Douglas S	PO Box 542	Lima, NY	14485	\$80,650	PINA	
Churchill, Debra	PO Box 542	Lima, NY	14485	\$80,650	ayl Mart	41/23
Parnell, Kyle	6679 Jenks Rd	Lima, NY	14485	\$98,000		
Costello, Kelsey	6679 Jenks Rd	Lima, NY	14485	\$98,000		
McCarthy, Sarah	2535 Poplar Hill Rd	Lima, NY	14485			
Wallace, Phillip W	6642 Jenks Rd	Lima, NY	14485			
Wallace, Melissa	6642 Jenks Rd	Lima, NY	14485	\$93,250		
Edison Revocable Living Trust	2550 Poplar Hill Rd	Lima, NY	14485			
Estes, Robert G	2570 Poplar Hill Rd	Lima, NY	14485	·		
Estes, Kaitlyn	2570 Poplar Hill Rd	Lima, NY	14485			
Lucas, III, Donald E	2580 Poplar Hill Rd	Lima, NY	14485		The	2/1
Lucas, Leslie-Ann	2580 Poplar Hill Rd	Lima, NY			halt -	2/1/25
Houk, Heath R	2600 Poplar Hill Rd	Lima, NY				
	Churchill, Debra Parnell, Kyle Costello, Kelsey McCarthy, Sarah Wallace, Phillip W Wallace, Melissa Edison Revocable Living Trust Estes, Robert G Estes, Kaitlyn Lucas, III, Donald E Lucas, Leslie-Ann	Churchill, Douglas SPO Box 542Churchill, DebraPO Box 542Parnell, Kyle6679 Jenks RdCostello, Kelsey6679 Jenks RdMcCarthy, Sarah2535 Poplar Hill RdWallace, Phillip W6642 Jenks RdWallace, Melissa6642 Jenks RdEdison Revocable Living Trust2550 Poplar Hill RdEstes, Robert G2570 Poplar Hill RdLucas, III, Donald E2580 Poplar Hill RdLucas, Leslie-Ann2580 Poplar Hill Rd	Churchill, Douglas SPO Box 542Lima, NYChurchill, DebraPO Box 542Lima, NYParnell, Kyle6679 Jenks RdLima, NYCostello, Kelsey6679 Jenks RdLima, NYMcCarthy, Sarah2535 Poplar Hill RdLima, NYWallace, Phillip W6642 Jenks RdLima, NYWallace, Melissa6642 Jenks RdLima, NYEdison Revocable Living Trust2550 Poplar Hill RdLima, NYEstes, Robert G2570 Poplar Hill RdLima, NYLucas, III, Donald E2580 Poplar Hill RdLima, NYHouk, Heath B200 Pa la UWR PainLima, NY	Churchill, Douglas SPO Box 542Lima, NY14485Churchill, DebraPO Box 542Lima, NY14485Parnell, Kyle6679 Jenks RdLima, NY14485Costello, Kelsey6679 Jenks RdLima, NY14485McCarthy, Sarah2535 Poplar Hill RdLima, NY14485Wallace, Phillip W6642 Jenks RdLima, NY14485Wallace, Melissa6642 Jenks RdLima, NY14485Edison Revocable Living Trust2550 Poplar Hill RdLima, NY14485Estes, Robert G2570 Poplar Hill RdLima, NY14485Lucas, III, Donald E2580 Poplar Hill RdLima, NY14485Houk Heath B2580 Poplar Hill RdLima, NY14485	Churchill, Douglas SPO Box S42Lima, NY14485Assessed ValueChurchill, DebraPO Box S42Lima, NY14485\$80,650Parnell, Kyle6679 Jenks RdLima, NY14485\$98,000Costello, Kelsey6679 Jenks RdLima, NY14485\$98,000McCarthy, Sarah2535 Poplar Hill RdLima, NY14485\$98,000Wallace, Phillip W6642 Jenks RdLima, NY14485\$93,250Wallace, Melissa6642 Jenks RdLima, NY14485\$93,250Edison Revocable Living Trust2550 Poplar Hill RdLima, NY14485\$352,100Estes, Robert G2570 Poplar Hill RdLima, NY14485\$122,900Lucas, Itl, Donald E2580 Poplar Hill RdLima, NY14485\$151,100Houk, Heath B2600 Bealex Hill RdLima, NY14485\$151,100	Actes of No BoxWulnicipalityZip CodeAssessed ValueSignatureChurchill, Douglas SPO Box 542Lima, NY14485\$80,650PALACACAChurchill, DebraPO Box 542Lima, NY14485\$80,650PALACACAParnell, Kyle6679 Jenks RdLima, NY14485\$98,000Image the second sec



We, the undersigned, pursuant to the latest completed assessment roll of the Town of Lima, are owners of taxable real property located in the proposed Lima Water District No. 5 owning in the aggregate at least onehalf (1/2) of the assessed valuation of all of the taxable real property of the proposed Town of Lima and also constituting the signatures of resident owners who own taxable real property aggregating at least one-half (1/2) of

the assessed valuation of all of the taxable real property of the proposed Lima Water District No. 5 owned by residents. The boundary of the proposed Lima Water District No. 5 is set forth in the Map, Plan and Report annexed hereto and made a part hereof as Exhibit A, which we, the undersigned, have read, understand and agree to the maximum amount to be expended for the Lima Water District No. 5 is \$31,140,000 with an estimated average cost for each taxable property of \$978 per year, as set forth in Exhibit A.

## STATEMENT OF WITNESS

to this Petition sheet, containing \_\_\_\_\_\_ signatures, subscribed his/her name in my presence. I understand that this statement will be accepted for all purposes as the equivalent of an affidavit and if it contains a materially

false statement shall subject me to the same penalties as if I had been duly swom. Signature: Date: 2.133 m

Tax ID	Owner Name	Street or PO Box	Municipality	Zip Code	Assessed Value	Signature	
461-27.7	Kwak, Leonard	2603 Poplar Hill Rd	Lima, NY	14485	\$15,000		Date
461-27.8	Kwak, Leonard M	2603 Poplar Hill Rd	Lima, NY	14485	\$129,750		
461-27.8	Kwak, Suzanne	2603 Poplar Hill Rd	Lima, NY	14485	\$129,750		
461-28	Rees, Michael G	2654 Poplar Hill Rd	Lima, NY	14485	\$117,450		
461-28	Rees, Bridgette	2654 Poplar Hill Rd	Lima, NY	14485	\$117,450		
461-29.21	Potter, Andrew W	2670 Poplar Hill Rd	Lima, NY	14485	\$290,500	Cherry Aak M	161
461-29.311	Petroski, Mark E	2632 Poplar Hill Rd	Lima, NY	14485	\$384,350	Munh She too	1 Febr
461-29.311	Petroski, Bernadette	2632 Poplar Hill Rd	Lima, NY	14485	\$384,350	The second second	41/2
461-29.32	JLD Property Solutions, Inc	239 Rochester St	Avon, NY	14414	\$190,700		
461-3.3	Crown Atlantic Co LLC	4017 Washington Rd	McMurray, PA	15317	\$163,400		
461-30.111	Wright, Clifton A III	2643 Poplar Hill Rd	Lima, NY	14485	\$12,500		<u> </u>
461-30.111	Wright, Bonnie	2643 Poplar Hill Rd	Lima, NY	14485	\$12,500		<u> </u>
	· · · ·						
			D				



We, the undersigned, pursuant to the latest completed assessment roll of the Town of Lima, are owners of taxable real property located in the proposed Lima Water District No. 5 owning in the aggregate at least onehalf (1/2) of the assessed valuation of all of the taxable real property of the proposed Town of Lima and also constituting the signatures of resident owners who own taxable real property aggregating at least one-half (1/2) of

the assessed valuation of all of the taxable real property of the proposed Lima Water District No. 5 owned by residents. The boundary of the proposed Lima Water District No. 5 is set forth in the Map, Plan and Report annexed hereto and made a part hereof as Exhibit A, which we, the undersigned, have read, understand and agree to

the maximum amount to be expended for the Lima Water District No. 5 is \$31,140,000 with an estimated average cost for each taxable property of \$978 per year, as set forth in Exhibit A.

## STATEMENT OF WITNESS

State as follows: I am over the age of 18 years and I now reside at 2645 7 (R) in the Town of Lima, County of Livingston and State of New York within the boundaries of the proposed Lima Water District No. 5 as set forth in the annexed Exhibit A. Each of the owners of taxable real property located within the boundaries of the proposed Lima Water District No. 5, whose names are subscribed to this Petition sheet, containing \_\_\_\_\_\_ signatures, subscribed his/her name in my presence. I understand that this statement will be accepted for all purposes as the equivalent of an affidavit and if it contains a materially

false statement shall subject me to the same penalties as if I had been duly sworn. Signature: Man Date: 2.3.23

Tax ID	Owner Name	Street or PO Box	Municipality	Zip Code	Assessed Value	Simologia	
461-35	Webb, James H	6402 East Avon-Lima Rd	Avon, NY	14414	\$8,000	Signature	Date
461-35	Wilbur, David	6402 East Avon-Lima Rd	Avon, NY	14414	\$8,000		
461-36	Webb, James H	6402 East Avon-Lima Rd	Avon, NY	14414	\$2,500		
461-36	Wilbur, David	6402 East Avon-Lima Rd	Avon, NY	14414	\$2,500		
461-37	Berthin, David	6478 Cleary Rd	Avon, NY	14414	\$138,650		<u> </u>
461-37	Berthin, Tracy	6478 Cleary Rd	Avon, NY	14414	\$138,650		 
461-38.1	Kostraba, Maura T	71 Dooer Ave	Avon, NY	14414	\$45,000		
461-38.1	Kingston, John B	71 Dooer Ave	Avon, NY	14414	\$45,000		
461-38.2	Kingston, John B	6363 Cleary Rd	Lima, NY	14485	\$55,050		2(1)27
461-38.2	Kingston, Beth	6363 Cleary Rd	Lima, NY	14485	\$55,050		2/1/27
461-39	Burke, Barry J	6342 Cleary Rd	Avon, NY	14414		12while Kodestan	2-1-2
461-39	Burke, Carol	6342 Cleary Rd	Avon, NY	14414	\$138,800		
				14414	\$138,800		



To: The Town Board of the Town of Lima

We, the undersigned, pursuant to the latest completed assessment roll of the Town of Lima, are owners of taxable real property located in the proposed Lima Water District No. 5 owning in the aggregate at least onehalf (1/2) of the assessed valuation of all of the taxable real property of the proposed Town of Lima and also constituting the signatures of resident owners who own taxable real property aggregating at least one-half (1/2) of

the assessed valuation of all of the taxable real property of the proposed Lima Water District No. 5 owned by residents. The boundary of the proposed Lima Water District No. 5 is set forth in the Map, Plan and Report annexed hereto and made a part hereof as Exhibit A, which we, the undersigned, have read, understand and agree to

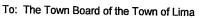
the maximum amount to be expended for the Lima Water District No. 5 is \$31,140,000 with an estimated average cost for each taxable property of \$978 per year, as set forth in Exhibit A.

### STATEMENT OF WITNESS

1 A00-

, state as follows: I am over the age of 18 years and I now reside at 2695 Pow R proposed Lima Water District No. 5 as set forth in the annexed Exhibit A. Each of the owners of taxable real property located within the boundaries of the proposed Lima Water District No. 5, whose names are subscribed \_ in the Town of Lima, County of Livingston and State of New York within the boundaries of the to this Petition sheet, containing \_\_\_\_\_\_ signatures, subscribed his/her name in my presence. I understand that this statement will be accepted for all purposes as the equivalent of an affidavit and if it contains a materially false statement shall subject me to the same penalties as if I had been duly sworn.

				<u> </u>		
Owner Name	Street or PO Box	Municipality	Zip Code	Assessed Value	Signature	Date
Shelley, Brian A	2059 Livonia Center Rd	Lima, NY	14485	\$193,050		
Shelley, Donna	2059 Livonia Center Rd	Lima, NY	14485	\$193,050		
Helm, William	2088 Livonia Center Rd	Lima, NY	14485	\$118,300	1,24,041	
Helm, William	2088 Livonia Center Rd	Lima, NY	14485	\$118,300	and the	212
Gruschow Farm, LLC, Roger & Ryan	7115 Jenks Rd	Lima, NY	14485	\$250,000	Withen Ate	2/2
Gruschow Farm, LLC, Roger & Ryan	7115 Jenks Rd	Lima, NY	14485	\$19,600		
Carey, Jeffery	2319 Livonia Center Rd	Lima, NY	14485	\$167,200		<u> </u>
Carey, Kim	2319 Livonia Center Rd	Lima, NY	14485	\$167,200		
Van Vliet, Richie E	2051 Livonia Center Rd	Lima, NY	14485	\$157,750		
Van Vliet, Marie	2051 Livonia Center Rd	Lima, NY	14485	\$157,750		
Koch, Andrew J	6503 Cleary Rd	Avon, NY	14414	\$167,200		
Koch, Stephanie	6503 Cleary Rd	Avon, NY	14414			
Harrell, Ronald G	6831 Cavanaugh Rd	Lima, NY	14485	\$174,300		
	Shelley, Donna Helm, William Helm, William Gruschow Farm, LLC, Roger & Ryan Gruschow Farm, LLC, Roger & Ryan Carey, Jeffery Carey, Jeffery Carey, Kim Van Vliet, Richie E Van Vliet, Richie E Koch, Andrew J Koch, Stephanie	Shelley, Brian A2059 Livonia Center RdShelley, Donna2059 Livonia Center RdHelm, William2088 Livonia Center RdHelm, William2088 Livonia Center RdGruschow Farm, LLC, Roger & Ryan7115 Jenks RdGruschow Farm, LLC, Roger & Ryan7115 Jenks RdCarey, Jeffery2319 Livonia Center RdCarey, Kim2319 Livonia Center RdVan Vliet, Richie E2051 Livonia Center RdVan Vliet, Marie2051 Livonia Center RdKoch, Andrew J6503 Cleary RdKoch, Stephanie6503 Cleary Rd	Shelley, Brian A2059 Livonia Center RdLima, NYShelley, Donna2059 Livonia Center RdLima, NYShelley, Donna2059 Livonia Center RdLima, NYHelm, William2088 Livonia Center RdLima, NYGruschow Farm, LLC, Roger & Ryan7115 Jenks RdLima, NYGruschow Farm, LLC, Roger & Ryan7115 Jenks RdLima, NYCarey, Jeffery2319 Livonia Center RdLima, NYCarey, Kim2051 Livonia Center RdLima, NYVan Vliet, Richie E2051 Livonia Center RdLima, NYKoch, Andrew J6503 Cleary RdAvon, NYHarrell Ronald GGrust on whatAvon, NY	Shelley, Brian A2059 Livonia Center RdLima, NY14485Shelley, Donna2059 Livonia Center RdLima, NY14485Helm, William2088 Livonia Center RdLima, NY14485Gruschow Farm, LLC, Roger & Ryan7115 Jenks RdLima, NY14485Gruschow Farm, LLC, Roger & Ryan7115 Jenks RdLima, NY14485Carey, Jeffery2319 Livonia Center RdLima, NY14485Van Vliet, Richie E2051 Livonia Center RdLima, NY14485Van Vliet, Richie E2051 Livonia Center RdLima, NY14485Koch, Andrew J6503 Cleary RdAvon, NY14414Harrell, Ronald G6821 Caupanach RdNon, NY14414	Carlest of FO BoxMunicipalityZip CodeAssessed ValueShelley, Brian A2059 Livonia Center RdLima, NY14485\$193,050Shelley, Donna2059 Livonia Center RdLima, NY14485\$193,050Helm, William2088 Livonia Center RdLima, NY14485\$118,300Helm, William2088 Livonia Center RdLima, NY14485\$118,300Gruschow Farm, LLC, Roger & Ryan7115 Jenks RdLima, NY14485\$250,000Gruschow Farm, LLC, Roger & Ryan7115 Jenks RdLima, NY14485\$19,600Carey, Jeffery2319 Livonia Center RdLima, NY14485\$167,200Van Vliet, Richie E2051 Livonia Center RdLima, NY14485\$157,750Van Vliet, Marie2051 Livonia Center RdLima, NY14485\$157,750Koch, Andrew J6503 Cleary RdAvon, NY14414\$167,200Harrell, Bonald G6831 Cavanauch RdLima, NY14414\$167,200	And the control of blockWurnicipairtyZip CodeAssessed ValueSignatureShelley, Brian A2059 Livonia Center RdLima, NY14485\$193,050Shelley, Donna2059 Livonia Center RdLima, NY14485\$193,050Helm, William2088 Livonia Center RdLima, NY14485\$118,300Gruschow Farm, LLC, Roger & Ryan7115 Jenks RdLima, NY14485\$250,000Gruschow Farm, LLC, Roger & Ryan7115 Jenks RdLima, NY14485\$19,600Gruschow Farm, LLC, Roger & Ryan7115 Jenks RdLima, NY14485\$167,200Gruschow Farm, LLC, Roger & Ryan7115 Jenks RdLima, NY14485\$167,200Gruschow Farm, LLC, Roger & Ryan7115 Jenks RdLima, NY14485\$167,200Carey, Jeffery2319 Livonia Center RdLima, NY14485\$167,200Van Vliet, Richie E2051 Livonia Center RdLima, NY14485\$157,750Van Vliet, Richie E2051 Livonia Center RdLima, NY14485\$157,750Van Vliet, Marie2051 Livonia Center RdLima, NY14485\$157,750Van Vliet, Richie E2051 Livonia Center RdLima, NY14485\$157,750Van Vliet, Richie E2051 Livonia Center RdLima, NY14485\$157,750Koch, Andrew J6503 Cleary RdAvon, NY14414\$167,200Harrell, Ronald G6881 Conserver RdAvon, NY14414\$167,200



We, the undersigned, pursuant to the latest completed assessment roll of the Town of Lima, are owners of taxable real property located in the proposed Lima Water District No. 5 owning in the aggregate at least onehalf (1/2) of the assessed valuation of all of the taxable real property of the proposed Town of Lima and also constituting the signatures of resident owners who own taxable real property aggregating at least one-half (1/2) of the assessed valuation of all of the taxable real property of the proposed Lima Water District No. 5 owned by residents.

The boundary of the proposed Lima Water District No. 5 is set forth in the Map, Plan and Report annexed hereto and made a part hereof as Exhibit A, which we, the undersigned, have read, understand and agree to the maximum amount to be expended for the Lima Water District No. 5 is \$31,140,000 with an estimated average cost for each taxable property of \$978 per year, as set forth in Exhibit A.

### STATEMENT OF WITNESS

I, NCLAS Book, state as follows: I am over the age of 18 years and I now reside at 6805 work of Livingston and State of New York within the boundaries of the proposed Lima Water District No. 5 as set forth in the annexed Exhibit A. Each of the owners of taxable real property located within the boundaries of the proposed Lima Water District No. 5, whose names are subscribed false statement shall subject me to the same penalties as if I had been duly sworn.

Signature: Date: Date: 3/1/23 \*Apportioned assessed values were used for parcels with only a portion locted within Lima Water District No. 5

Tax ID	Owner Name	Street or PO Box	Municipality	Zip Code	Assessed Value	Signature	Date
371-19.14	Stevens, Ronald R	1860 Doran Rd	Lima, NY	14485	\$149,700		_
371-19.14	Stevens, Margaret	1860 Doran Rd	Lima, NY	14485	\$149,700		
371-19.15	Tatakis, Thomas J	1854 Doran Rd	Lima, NY	14485	\$199,000		+
371-19.15	Tatakis, Julie	1854 Doran Rd	Lima, NY	14485	\$199,000	······································	
371-19.16	Zea, Randall D	1848 Doran Rd	Lima, NY	14485	\$149,150	·····	
371-19.16	Scharlock, Nancy	1848 Doran Rd	Lima, NY	14485	\$149,150		
371-19.171	Carson, William J	1842 Doran Rd	Lima, NY	14485	\$398,500		
371-19.192	Rodriguez, Everardo A	7926 E Main Rd	Lima, NY	14485	\$5,000		
371-19.192	Klausner, Amy	7926 E Main Rd	Lima, NY	14485	\$5,000		
371-19.193	Headin' South Farms, Inc.	1845 Doran Rd	Lima, NY	14485	\$1,000		
371-2.112	Childs, Wayne A	7625 East Main Rd	Lima, NY	14485	\$150,000	11/11/1A/ MARDER	
371-2.112	Childs, Jacky	7625 East Main Rd	Lima, NY	14485	\$150,000	Mondallio	2/1/23
						·	



We, the undersigned, pursuant to the latest completed assessment roll of the Town of Lima, are owners of taxable real property located in the proposed Lima Water District No. 5 owning in the aggregate at least onehalf (1/2) of the assessed valuation of all of the taxable real property of the proposed Town of Lima and also constituting the signatures of resident owners who own taxable real property aggregating at least one-half (1/2) of

the assessed valuation of all of the taxable real property of the proposed Lima Water District No. 5 owned by residents. The boundary of the proposed Lima Water District No. 5 is set forth in the Map, Plan and Report annexed hereto and made a part hereof as Exhibit A, which we, the undersigned, have read, understand and agree to the maximum amount to be expended for the Lima Water District No. 5 is \$31,140,000 with an estimated average cost for each taxable property of \$978 per year, as set forth in Exhibit A.

### STATEMENT OF WITNESS

I, <u>Nick Ripk</u>, state as follows: I am over the age of 18 years and I now reside at **GBOS Wadnucker** in the Town of Lima, County of Livingston and State of New York within the boundaries of the proposed Lima Water District No. 5 as set forth in the annexed Exhibit A. Each of the owners of taxable real property located within the boundaries of the proposed Lima Water District No. 5, whose names are subscribed to this Petition sheet, containing <u>S</u> signatures, subscribed his/her name in my presence. I understand that this statement will be accepted for all purposes as the equivalent of an affidavit and if it contains a materially

false statement shall subject me to the same penalties as if I had been duly swom. Signature: - Date: 2/1/2-3

Tax ID	Owner Name	Street or PO Box	Municipality	Zip Code	Assessed Value	Signature	Data
371-23	Coleman, Shea M	2020 Doran Rd	Lima, NY	14485	\$266,600		Date
371-24.11	Phelps, Laurie A	2044 Doran Rd	Lima, NY	14485	\$459,800		 
371-24.122	Oberg, Nancy A	2126 Doran Rd	Lima, NY	14485	\$133,950		
371-24.122	Oberg, Kenneth	2126 Doran Rd	Lima, NY	14485	\$133,950		
371-24.123	Noto, Anthony	2096 Doran Rd	Lima, NY	14485	\$186,500	Att 114	
371-24.123	Noto, Susan	2096 Doran Rd	Lima, NY	14485	\$186,500 🗶		2-1-25
371-24.124	Noto, Anthony	2096 Doran Rd	Lima, NY	14485	\$32,550	Sast Noter Valin	7-1-23
371-24.124	Noto, Susan	2096 Doran Rd	Lima, NY	14485	\$32,550	Chatter / 100	<u></u>
371-24.125	Grieco, John M	144 Cedar Creek Trl	Rochester, NY	14626	\$23,800	A Total	-1-0
371-24.125	Grieco, Alicia	144 Cedar Creek Trl	Rochester, NY	14626	\$23,800	Any not prest	2/1/23
371-24.2	Barber, William R	2090 Doran Rd	Lima, NY	14485		Huro thender	1/27
371-24.2	Barber, Paula	2090 Doran Rd	Lima, NY	14485	\$93,900	· · · · · · · · · · · · · · · · · · ·	
				17705	\$93,900		
					Devole		